### FEDERAL BOULEVARD (5<sup>TH</sup> AVENUE TO HOWARD PLACE) PLANNING ENVIRONMENTAL LINKAGE STUDY

#### SAFETY ASSESSMENT REPORT STATE HIGHWAY 88 (FEDERAL BOULEVARD) MILEPOST 0.17 TO 1.12

#### Prepared for:

#### **City and County of Denver**

201 West Colfax Avenue, Department 509 Denver, CO 80202

#### **Colorado Department of Transportation**

Region 6 2000 S. Holly Street Denver, CO 80222

#### **Federal Highway Administration**

12300 West Dakota Avenue, Suite 180 Lakewood, CO 80228

#### Prepared by:

#### Felsburg Holt & Ullevig

6300 South Syracuse Way, Suite 600 Centennial, CO 80111 303/721-1440

> FHU Reference No. 08-171 June 2009



#### **TABLE OF CONTENTS**

			<u>Page</u>
1.0	INTR	RODUCTION	1
2.0	SITE	LOCATION	2
3.0	GEN	ERAL SITE CONDITIONS	4
4.0	COR	RIDOR ACCIDENT HISTORY	5
	4.1 4.2 4.3 4.4	Accident Type	1( 11
5.0	PRO	BLEM ANALYSIS FOR STUDY SEGMENTS	12
	5.1 5.2 5.3 5.4 5.5	SH 88, from Howard Place to Holden Place (MP 0.17 – 0.29)	15 17 18
6.0	CON	CLUSIONS AND RECOMMENDATIONS	21

APPENDIX A CDOT THREE-YEAR SUMMARY OF TRAFFIC ACCIDENTS
APPENDIX B CDOT THREE-YEAR SUMMARY OF ACCIDENTS BY SEGMENT
APPENDIX C CDOT THREE-YEAR ACCIDENT DIAGRAMS
APPENDIX D CDOT THREE-YEAR ACCIDENT LISTINGS
APPENDIX E INTERSECTION SCHEMATICS



#### LIST OF FIGURES

		<u>Page</u>
Figure 1.	Study Area Boundaries	3
Figure 2.	Total Accident Breakdown	6
Figure 3.	Rear-End Accidents by Time of Day	7
Figure 4.	Fixed Objects Accident Breakdown	9
Figure 5.	Accident Severity and Location	10
Figure 6.	Accident Lighting Conditions	11
Figure 7.	Study Segments	13
Figure 8.	SH 88, from Howard Place to Holden Place Total Accident Breakdown	14
Figure 9.	SH 88/Holden Place Total Accident Breakdown	16
Figure 10.	SH 88, from Holden Place to 12 <sup>th</sup> Avenue Total Accident Breakdown	17
Figure 11.	SH 88 / 12 <sup>th</sup> Avenue Total Accident Breakdown	18
Figure 12.	SH 88, from 12 <sup>th</sup> Avenue to 10 <sup>th</sup> Avenue Total Accident Breakdown	20
LIST OF	F TABLES	
Table 1.	CDOT Accident Types	5
Table 2.	Accident Rates	6



#### 23 U.S.C.A. 409

This report is prepared solely for the purpose of identifying, evaluating, and planning safety improvements on public roads. It is subject to the provisions of 23 U.S.C.A. 409, and therefore is not subject to discovery and is excluded from evidence. Applicable provisions of 23 U.S.C.A. 409 are cited below:

Notwithstanding any other provision of law, reports, surveys, schedules, lists, or data compiled or collected for the purpose of identifying, evaluating, or planning the safety enhancement of potential accident sites, hazardous roadway conditions, or railway-highway crossings, pursuant to sections 130, 144, and 152 of this title or for the purpose of developing any highway safety construction improvement project which may be implemented utilizing Federal-aid highway funds shall not be subject to discovery or admitted into evidence in a Federal or State court proceeding or considered for other purposes in any action for damages arising from any occurrence at a location mentioned or addressed in such reports, surveys, schedules, lists or data.

Any intentional or inadvertent release of this report, or any data derived from its use shall not constitute a waiver of privilege pursuant to 23 U.S.C.A. 409.



#### 1.0 INTRODUCTION

The purpose for this report is to relate safety information, for State Highway 88A, also known as Federal Boulevard, from Milepost (MP) 0.17 to MP 1.12 (from Howard Place to 5<sup>th</sup> Avenue). This safety assessment will assist in the development of the purpose and need for a Planning Environmental Linkage (PEL) study. An opportunity exists for the detection of safety problems within the corridor and the development of alternatives that include improvements at locations justified by accident experience.

The scope of this report is as follows:

- Assess the magnitude and nature of the safety problem within the project limits.
- ▶ Relate accident causality to roadway geometrics, roadside features, traffic control devices, traffic operations, driver behavior, and vehicle type.
- ▶ Suggest cost-effective counter measures to address identified problems.
- Provide guidance on how to develop potential improvements from a safety standpoint.

The accident history for this report was provided by the Colorado Department of Transportation (CDOT). Accident history was examined for a three-year period, from January 1, 2001, to December 31, 2003.

This report is also based on a visual inspection of the corridor performed by Felsburg Holt & Ullevig staff. The City is advised to verify, through a field survey, the information included in this report regarding physical features and roadside characteristics in the study area.

This report builds upon the previously completed <u>Safety Assessment Report for State Highway</u> 88 (Federal Boulevard) between Milepost 0.50 and 2.00, from 10<sup>th</sup> Avenue to Alameda Avenue. The previous report was completed by Parsons Brinckerhoff in July 2006. This report is structured similarly and addresses the same time period to allow easy reference between the two reports and will reference the previously completed report for the accident histories between 5<sup>th</sup> Avenue and 10<sup>th</sup> Avenue.



#### 2.0 SITE LOCATION

This safety assessment addresses the section of SH 88 between Milepost (MP) 0.17 south of the intersection of Howard Place and MP 1.12 at the intersection of 5<sup>th</sup> Avenue. This section of SH 88 is within the City and County of Denver limits and is designated as a Federal Aid Primary Urban. It is a north-south arterial, with cross streets that run east-west. The study area boundaries are shown in **Figure 1**.

# Howard Pl. Holden Pl.

#### **MATCHLINE**



**MATCHLINE** 




Figure 1 Study Area Boundaries



#### 3.0 GENERAL SITE CONDITIONS

The average daily traffic (ADT), according to 2007 CDOT records was approximately 41,400 vehicles per day (vpd) at the northern end of the study corridor and approximately 40,000 vpd at the southern end. The truck percentage of the total vehicular traffic volume was approximately 6%. The posted speed limit is 35 miles per hour (mph) along SH 88.

Based on field visits by Felsburg Holt & Ullevig staff, SH 88 currently has the following general geometric attributes:

- ▶ SH 88 is a five lane roadway with three lanes southbound and two lanes northbound between Howard Place and Holden Place; SH 88 is a six lane roadway with three lanes northbound and southbound between Holden Place and 10<sup>th</sup> Avenue; SH 88 is a five lane roadway with three lanes southbound and two lanes northbound between 10<sup>th</sup> Avenue and 5<sup>th</sup> Avenue.
- ▶ There is a painted median throughout most of the corridor that either provides a two-way left-turn lane (TWLTL) or an exclusive left-turn lane, which varies in width from 9 feet to 12 feet. The TWLTL services driveways, parking lots, and un-signalized intersections.
- ▶ Travel lanes along SH 88 range from 9 feet to 12 feet wide.
- ▶ There is curb and gutter along the entire corridor.
- ▶ There are numerous access driveways along the corridor.
- ▶ There are many offset tee intersections.
- ▶ Signalized intersections are provided at Holden Place, 10<sup>th</sup> Avenue, 8<sup>th</sup> Avenue, 6<sup>th</sup> Avenue westbound ramps, and 6<sup>th</sup> Avenue eastbound ramps.
- ▶ There are sidewalks along both sides of SH 88; however, they shift in both alignment and in width. In many locations curb ramps are either not provided, are in poor condition, or do not meet current CDOT standards.



#### 4.0 CORRIDOR ACCIDENT HISTORY

The study corridor's accident history was examined for the period between January 1, 2001 and December 31, 2003 to locate accident clusters and identify accident causes. A total of 531 accidents were reported in the three year period, which included four fatal accidents with four fatalities.

#### 4.1 Accident Type

CDOT has 41 different accident type descriptions, 19 of which occurred in the study corridor. **Table 1** lists all CDOT accident types and identifies those accident types that occurred in this corridor.

Table 1. CDOT Accident Types

Accident Types	Accident Types (Fixed Objects)
Overturning	Light/Utility Pole*
Other Non Collision*	Traffic Signal Pole
School Age Pedestrians	Sign
Other Pedestrians*	Bridge Rail*
Broadside*	Guard Rail
Head On*	Median Barrier
Rear End*	Bridge Abutment*
Sideswipe (Same)*	Column/Pier
Sideswipe (Opposite)*	Culvert/Headwall
Approach Turn*	Embankment
Overtaking Turn*	Curb*
Parked Motor Vehicle	Delineator Post
Railway Vehicle	Fence*
Bicycle*	Tree*
Motorized Bicycle	Large Boulder
Domestic Animal	Rocks in Roadway
Wild Animal	Barricade
Unknown*	Wall/Building*
	Crash Cushion
	Mailbox
	Other Fixed Object
	Involving Other Object*
	Road Maintenance Equipment

<sup>\*</sup>Accident Types represented in this study corridor.

**Table 2** summarizes the Weighted Hazard Indices<sup>1</sup> (WHI) and accident rates for SH 88 over the three-year period and provides a comparison to the 2002 statewide averages for other similar highways (Federal Aid Primary Urban, FAPU). The overall three-year average accident rates are three to seven times higher than the statewide average rates for all accident types.

Table 2. Accident Rates

		Accident Rates*					
Period	WHI	Property Damage Only	Injury	Fatal**	Total		
01/01/2001 – 12/31/2001	25.66	11.79	4.13	15.31	16.07		
01/01/2002 - 12/31/2002	18.91	9.13	3.69	0.00	12.82		
01/01/2003 – 12/31/2003	13.95	6.71	2.83	14.13	9.68		
Overall 3-Year Average	19.51	9.21	3.55	9.81	12.86		
2002 Average Statewide Rates for other FAP State Highways		2.61	0.97	1.29	3.59		

 <sup>\*</sup> Rates are accidents per million vehicle-miles of travel (VMT)

<sup>\*\*</sup> Fatal Rates are per 100 million VMT

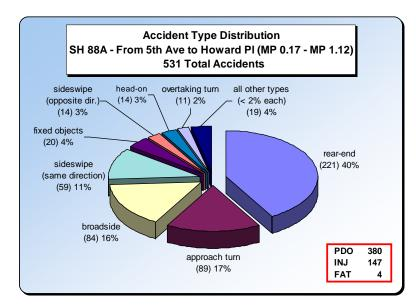


Figure 2 presents a graphical representation of the overall accident types for this study corridor. Those accident types that are less than 2% of the total accident types are grouped together as "all other types", and include Other Non-Collision, Bicycle, Other Pedestrians, and Unknown. The accidents that involve any fixed object are also grouped together in this figure.

Figure 2. Total Accident Breakdown

Weighted Hazard Index (WHI) is a numerical value representing the relative safety of a given section of roadway. This safety value is calculated relative to similar classes and types of road, based on accident frequency and severity.



The following section discusses possible causes and general solutions for the predominant accident types.

• Rear-end accidents (40%) are the predominant accident type. Rear-end accidents occurring on SH 88 accounted for 40% of the total accidents during the study period. Of these 221 rear-end accidents, 140 (63%) occurred in the northbound direction and 58 (26%) occurred in the southbound direction. The remaining accidents occurred on cross-streets. The disproportionate number of accidents in the northbound direction is most likely due to the lane imbalance as well as the narrow nature of the roadway which occurs through the section south of 10<sup>th</sup> Avenue where there are two northbound and three southbound lanes. The rear-end accidents which occurred between 5<sup>th</sup> Avenue and 10<sup>th</sup> Avenue and Holden Place and Howard Place accounted for 86% of accidents versus the widened section of SH 88 between 10<sup>th</sup> Avenue and Holden Place which only experienced 15% of accidents. The narrow roadway with little avoidance room for northbound vehicles likely adds to the frequency of rear-end accidents through the section. Adding an additional northbound lane between 5<sup>th</sup> Avenue and 10<sup>th</sup> Avenue and Holden Place and Howard Place may reduce the frequency of rear-end accidents throughout the section.

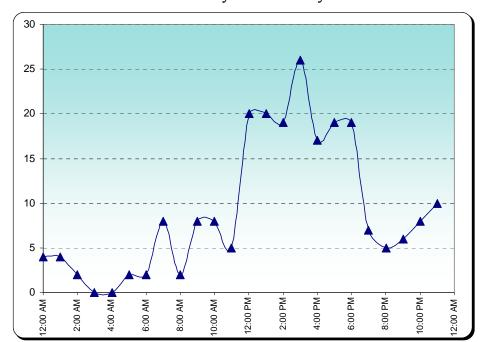


Figure 3. Rear-End Accidents by Time of Day

During the site visit, congestion was recognized throughout the entire section along SH 88, especially during the afternoon and early evening. **Figure 3** shows the accident frequency during the study period for *rear-end* accidents by hour of day. The congestion through the system coincides with the peak number of accidents along the corridor. Consideration should be given to reviewing the signal timing and progression along the corridor to maximize traffic flows along this section of SH 88.



In addition, due to the urban nature of this corridor there are many intersections and driveways along the section. This high number of access points may be leading to *rear-end* accidents when vehicles slow to turn into an access disrupting vehicles behind them. Consider performing an access management study to determine which accesses could be consolidated or eliminated. Posting peak hour limited turn access or eliminating some left turns may also reduce the frequency of *rear-end* accidents.

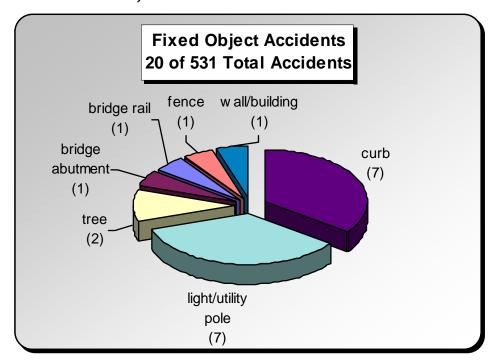
The urban nature of this corridor also provides routing for numerous bus lines along SH 88. With these routes, there are a number of bus stops along the section, the majority of which occupy the right lane of the roadway. Consider installing additional bus pullouts, similar to the stop located on northbound SH 88 between 12<sup>th</sup> Avenue and Holden Place, to provide a way for buses to exit the thru lanes and allow better movement along the corridor. Adding an additional northbound lane between 5<sup>th</sup> Avenue and 10<sup>th</sup> Avenue may also help reduce the frequency of *rear-end* accidents throughout the section by providing additional space for vehicles to pass buses in the right lane.

- Approach turn accidents (17%) are the second highest accident type. Approach turn accidents occurring on SH 88 accounted for 89 total accidents, 55% of these accidents were caused by northbound vehicles turning west and 27% of these accidents were caused by southbound vehicles turning east. The disproportionate number of accidents in the northbound direction is most likely due to the lane imbalance forcing northbound vehicles to cross three lanes instead of the two lanes southbound turning vehicles must cross. The approach turn type accidents which occurred between 5th Avenue and 10th Avenue accounted for 93% of accidents versus the widened section of SH 88 between 10th Avenue and Holden Place which only experienced 7% of accidents. If road widening occurs south of 10th Avenue, consider consolidating or eliminating access points along SH 88 through this section which may help reduce the frequency of approach turn accidents across the wider roadway. In addition, the installation of a raised curb median with dedicated deceleration turn lanes would provide added control about where vehicles may turn left throughout the corridor, reducing the frequency of approach turn accidents.
- ▶ Broadside accidents (16%) are the third highest accident type. Broadside accidents occurring on SH 88 accounted for 84 total accidents, 43% of these accidents involved westbound vehicles, followed by 27% which involved northbound vehicles. These broadside type accidents are likely attributed to the number of un-signalized intersections and driveways along the corridor, coupled with the large number of easterly tee intersections. Consider consolidating or eliminating access points along SH 88 through the section which may help reduce the frequency of broadside accidents across the roadway. In addition, the installation of a raised curb median with dedicated deceleration turn lanes would provide added control about where vehicles may turn left throughout the corridor, reducing the frequency of broadside accidents.
- ▶ Sideswipe (same direction) accidents (11%) are the next highest accident type. Sideswipe (same direction) accidents occurring on SH 88 accounted for 59 total accidents, 41% of these accidents involved northbound vehicles and 39% of these accidents involved southbound vehicles. The lane widths on SH 88 are inconsistent and vary between 9 and 12 feet. The proposed lane addition and corridor widening would provide traveling vehicles with appropriate lane widths, likely reducing the frequency of sideswipe (same direction) accidents.



Fixed object accidents (4%) accounted for 20 total accidents along the SH 88 study corridor. Figure 4 shows the distribution of fixed object accidents along the corridor. Curb accidents likely occurred due to the narrow lane widths along the corridor, especially when attempting to enter or exit a similarly narrow driveway. The proposed lane addition and corridor widening should provide drivers with more space within lanes and reduce the frequency of curb accidents. Light/Utility pole accidents in the corridor were likely caused by the close proximity of many poles to the roadway. Future construction should place poles further from the roadway to prevent the likelihood of these accidents.

Figure 4. Fixed Objects Accident Breakdown



- Head-on and sideswipe (opposite direction) accidents (each 3%) are the next highest accident type. Head-on and sideswipe (opposite direction) type accidents occurring on SH 88 accounted for 14 total accidents each. The proposed lane addition and corridor widening would provide added space for a raised curb median to replace the existing two way left turn lane (TWLTL). In addition to providing a physical barrier between the north and south through lanes, the removal of the TWLTL would eliminate the shared lane and may reduce the frequency of head-on and sideswipe (opposite) accidents along the corridor.
- Pedestrian and bicycle accidents (2% and 1%, respectively) are the next accident type. The use of SH 88 as a bus route and the number of pedestrians who routinely use the corridor suggests that the sidewalk facilities should be reviewed and, if necessary, improved to comply with all state and federal mandates. The location of bus stops throughout the corridor should also be reviewed to ensure that pedestrians are provided adequate crossing facilities close enough to the stop so that illegal crossings are minimized. In addition, consider installing pedestrian countdown signals at all signalized



intersections in the corridor, similar to those at SH 88 and Holden Place to inform pedestrians about crossing times. Finally, to aid safer travel for pedestrians and bicycles, consider consolidating and eliminating driveway accesses onto SH 88 so that there are fewer conflict points between sidewalks and vehicles.

#### 4.2 Accident Severity and Location

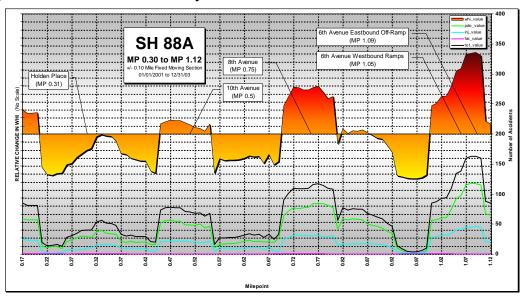
CDOT classifies the severity of accidents in three categories:

- Property damage only (PDO)
- ► Injury (INJ)
- Fatality (FAT)

According to CDOT records for the three-year period, 01/01/2001 – 12/31/2003, of the 531 reported accidents, 380 involved property damage only, 147 were injury accidents resulting in a total of 215 injuries, and 4 were fatal resulting in 4 fatalities. The fatal accidents included 1 *pedestrian (all other)* fatality when a pedestrian attempted to cross Federal Boulevard near Barberry Place. **Figure 5** shows a graphical representation of the WHI by location throughout the Study (upper plot), accompanied by a plot of the actual number of accidents (lower plot). Spikes in the graph indicate locations of higher accident concentration. The magnitude of the WHI spikes reflects the severity of the accidents as well as the number. While a spike in the graph does not necessarily mean that an unsafe condition exists, it calls attention to locations that might warrant special examination.

As shown in **Figure 5**, each of the signalized intersections is marked and often shows an accident spike. The greatest number of accidents occurred on SH 88 at 6<sup>th</sup> Avenue and 8<sup>th</sup> Avenue.







#### 4.3 Accident Lighting Conditions

CDOT classifies the lighting conditions when accidents occurred into five categories:

- Daylight
- Dawn or Dusk
- Dark-Lighted
- Dark-Unlighted
- ▶ Unknown

Figure 6 provides a graphical rendering of the lighting conditions for all accidents. Most accidents (64%) occurred during the daylight hours. All the signalized intersections have luminaries, and lighting is provided throughout the corridor.

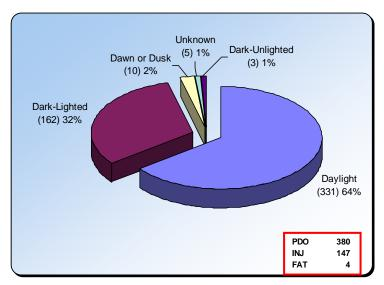


Figure 6. Accident Lighting Conditions

#### 4.4 Other Corridor Considerations

Other considerations that would be typical of any roadway improvement and would improve overall safety of this project corridor include:

- Analyze and address drainage of the roadway surface.
- ▶ Analyze and address skid resistance of the roadway surface.
- Upgrade signing supports to current breakaway characteristics.
- ▶ Ensure good signing, pavement striping, and pavement markings retro-reflectivity and placement.
- ▶ Correct the roadway's crown where appropriate to ensure the crown is higher than the curb due to past overlays.



#### 5.0 PROBLEM ANALYSIS FOR STUDY SEGMENTS

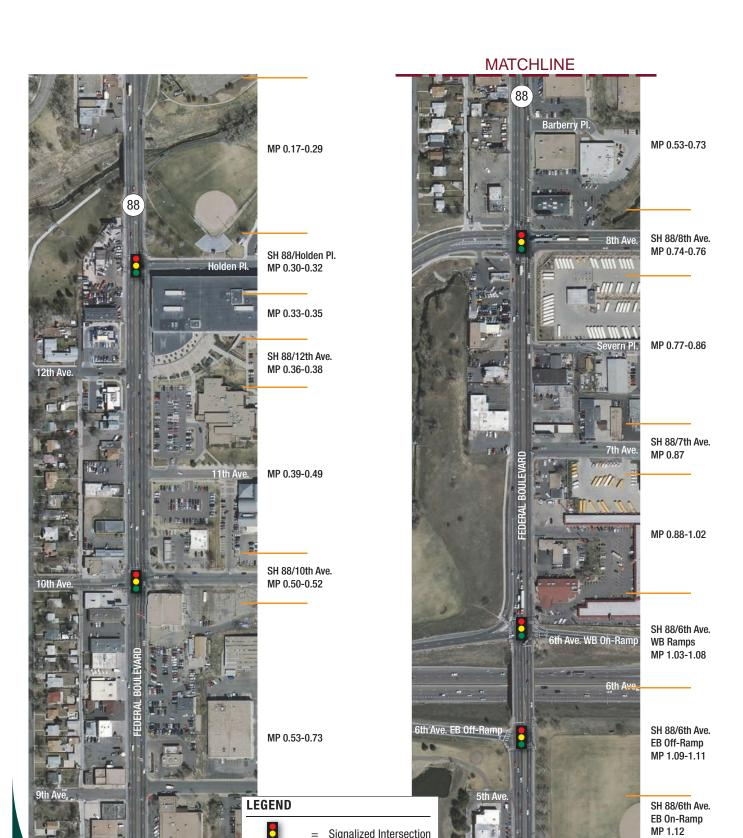
This report builds upon the previously completed <u>Safety Assessment Report for State Highway</u> 88 (Federal Boulevard) between Milepost 0.50 and 2.00, from 10th Avenue to Alameda Avenue. The previous report was completed by Parsons Brinckerhoff in July 2006. This report is structured similarly to allow easy reference between the two reports.

Due to the earlier completion of these sections, the previous results should be referenced for more detailed information about the section between 5th Avenue and 10th Avenue. This report introduces new analysis for the section between 10th Avenue and Howard Place. This section has been split with similar methodology to the July 2006 report. Accidents that are at or near an intersection are categorized by CDOT accident history as "At Intersection" or "Intersection Related". Due to the high number of un-signalized intersections along the corridor, intersections with a low occurrence of accidents have been grouped into a general un-signalized intersection segment. The existing general features of each segment are described below, followed by a discussion of the accident history and recommendations to improve each segment. **Figure 7** defines each of the study segments throughout the project area, MP 0.17 to MP 1.12.

The study segments within this corridor are listed below:

- 1. SH 88 / from Howard Place to Holden Place (MP 0.17 0.29)
- 2. SH 88 / Holden Place (MP 0.30 0.32)
- 3. SH 88, from Holden Place to 12<sup>th</sup> Avenue (MP 0.33 0.35)
- 4. SH 88 / 12<sup>th</sup> Avenue (MP 0.36 0.38)
- 5. SH 88, from 12<sup>th</sup> Avenue to 10<sup>th</sup> Avenue (MP 0.39 0.49)
- 6. SH 88 / 10<sup>th</sup> Avenue (MP 0.50 0.52)
- 7. SH 88, from 10<sup>th</sup> Avenue to 8<sup>th</sup> Avenue (MP 0.53 0.73)
- 8. SH 88 / 8<sup>th</sup> Avenue (MP 0.74 0.76)
- 9. SH 88, from 8<sup>th</sup> Avenue to 7<sup>th</sup> Avenue (MP 0.77 0.86)
- 10. SH 88 / 7<sup>th</sup> Avenue (MP 0.87)
- 11. SH 88, from 7<sup>th</sup> Avenue to 6<sup>th</sup> Avenue (MP 0.88 1.02)
- 12. SH 88 / 6<sup>th</sup> Avenue Westbound Ramps (MP 1.03 1.08)
- 13. SH 88 / 6<sup>th</sup> Avenue Eastbound Off-Ramp (MP 1.09 1.11)
- 14. SH 88 / 6<sup>th</sup> Avenue Eastbound On-Ramp (MP 1.12) (5<sup>th</sup> Avenue)

Segments 1 – 5 have been summarized within this report, while the remaining sections can be found in the previously completed <u>Safety Assessment Report for State Highway 88 (Federal Boulevard)</u> between <u>Milepost 0.50 and 2.00, from 10<sup>th</sup> Avenue to Alameda Avenue</u>, by Parsons Brinckerhoff in July 2006.



Signalized Intersection

Study Segment

FELSBURG HOLT & ULLEVIG

Figure 7 **Study Segments** 

**MATCHLINE** 

#### 5.1 SH 88, from Howard Place to Holden Place (MP 0.17 - 0.29)

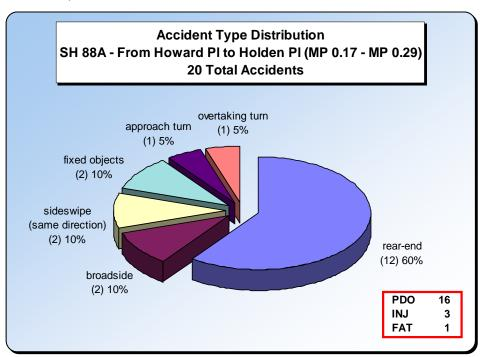
The Howard Place to Holden Place segment includes a five lane bridge which passes over Lakewood Gulch. SH 88 has two northbound and three southbound lanes with a nine foot continuous TWLTL in this section. The posted speed limit is 35 mph on SH 88.

The following observations were made during field visits:

- There are luminaires.
- The median is striped as a TWLTL
- Pavement markings are faded but visible.

**Figure 8** shows a graphical representation of the accident types for this intersection. Of the 20 reported accidents, *rear-end* is the predominant accident type (60%) followed by *broadside* (10%), *sideswipe* (same direction) (10%) and *fixed objects* (10%).

Figure 8. SH 88, from Howard Place to Holden Place Total Accident Breakdown



This section experienced one fatal accident resulting in one fatality during the study period. The *head-on* fatal accident occurred when a northbound driver attempted to change lanes causing a second northbound vehicle to overturn and be hit head-on by a third southbound vehicle. The accident occurred during dry conditions and the driver of the second vehicle died. The proposed lane addition and corridor widening would provide added space for a raised curb median to replace the existing TWLTL. By providing a physical barrier between the north and south through lanes, the frequency of *head-on* accidents along the corridor may be reduced.



High traffic volumes and congestion in the corridor were contributing factors to the frequency of *rear-end* type accidents. Reviewing the signal timings and progression along the corridor to provide better traffic flow may reduce the frequency of *rear-end* accidents.

#### 5.2 SH 88/ Holden Place (MP 0.30 - 0.32)

The intersection of SH 88 and Holden Place is a signalized tee intersection. Traveling southbound, SH 88 has three through lanes and a permitted left turn lane. Traveling northbound, SH 88 has two through lanes and a dedicated right turn lane. Holden Place is a two-way street that connects with SH 88 as a tee intersection to the east. The westbound approach has a shared left and right turn lane. The posted speed limit is 25 mph on Holden Place and 35 mph on SH 88.

The following observations were made during field visits:

- There are luminaires.
- ▶ There are pedestrian push buttons to cross SH 88. There are countdown pedestrian heads for all applicable movements.
- Pavement markings are faded but visible.
- ▶ Signal heads mounted on mast arms are 12-inches.
  - Red and green signal heads are LED.
  - Yellow signal heads are incandescent.
- Signal heads mounted on the signal pole are 8-inches.
  - All signal heads are LED.
- ▶ The southern approach includes a median striped as a TWLTL.
- ▶ There is directional signing for the northbound right turn lane indicating that the "Right Lane Must Turn Right" (MUTCD R3-7R)
- ▶ There are bus stops approaching each direction on SH 88.
  - The northbound bus stop is located 200 feet south of the intersection and includes a
    dedicated bus pull out lane for loading and unloading.
  - The southbound bus stop is located immediately north of the intersection.

**Figure 8** shows a graphical representation of the accident types for this intersection. Of the 22 reported accidents, *rear-end* is the predominant accident type (44%) followed by *broadside* (23%), *approach turn* (14%) and *sideswipe* (*same direction*) (14%).



Accident Type Distribution SH 88A - Holden Place (MP 0.30 - MP 0.32) 22 Total Accidents sideswipe (opposite dir.) sideswipe (1) 5% (same direction) (3) 14% rear-end (10) 44% approach turn (3) 14% broadside PDO 16 INJ 6 (5) 23% **FAT** 0

Figure 9. SH 88/Holden Place Total Accident Breakdown

Broadside accidents are higher than the statewide average for this type of intersection. There were 5 broadside accidents during the study period, of which, 4 were caused by vehicles on SH 88. Of these accidents, 1 was caused when the vehicle on SH 88 attempted a right turn onto Holden Place and slid into a vehicle waiting at the light. The other 3 accidents were caused when vehicles violated the red signal and collided with vehicles starting into the intersection westbound from Holden Place. The final accident occurred when a vehicle on Holden Place attempted a permitted right turn and took the right of way from a vehicle on SH 88. Consider installing 12-inch LED signal heads for northbound and southbound vehicles along SH 88 to provide better visual information to drivers about the lighting at Holden Place. In addition, consider replacing all incandescent signal heads at the intersection with LED bulbs.

Although occurring in large numbers, rear-end accidents did not occur more frequently than expected for this section as compared to other intersections in the state. High traffic volumes and congestion in the corridor were likely key contributing factors to the frequency of rear-end type accidents. Reviewing the signal timings and progression along the corridor to provide better traffic flow may reduce the frequency of rear-end and broadside type accidents.



#### 5.3 SH 88, from Holden Place to 12<sup>th</sup> Avenue (MP 0.33 – 0.35)

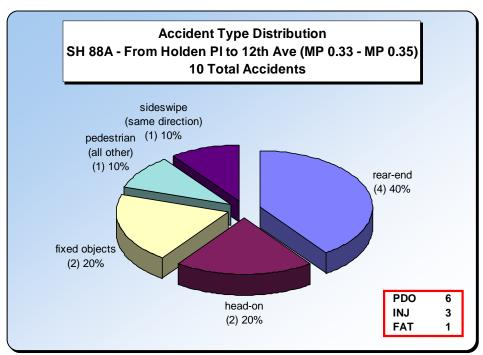
The Holden Place to 12<sup>th</sup> Avenue segment includes driveway accesses along the north side of SH 88. SH 88 has three through northbound and southbound lanes with a continuous TWLTL in this section. The posted speed limit is 35 mph on SH 88.

The following observations were made during field visits:

- ▶ There are luminaires.
- ▶ The median is striped as a TWLTL.
- ▶ Pavement markings are in good condition through the section.
- ▶ There is a northbound bus stop located 200 feet south of the intersection with Holden Place which includes a dedicated bus pull out lane for loading and unloading.

**Figure 9** shows a graphical representation of the accident types for this section. Of the 10 reported accidents, *rear-end* is the predominant accident type (40%) followed by *head-on* (20%), and *fixed objects* (20%).

Figure 10. SH 88, from Holden Place to 12th Avenue Total Accident Breakdown



The section experienced one fatal accident resulting in one fatality during the study period. The *head-on* fatal accident occurred when a southbound driver at an unknown rate of speed lost control and slid in a clockwise direction into the northbound lanes, colliding with a second vehicle moving at 30 mph. The accident occurred during snowy conditions and the driver of southbound vehicle died. The officer noted the involvement of alcohol in the accident.



No accident type occurred more frequently than the statewide average for this type of roadway. High traffic volumes and congestion in the corridor were contributing factors to the frequency of *rear-end* type accidents. Reviewing the signal timings and progression along the corridor to provide better traffic flow may reduce the frequency of *rear-end* accidents.

#### 5.4 SH 88/12<sup>th</sup> Avenue (MP 0.36 - 0.38)

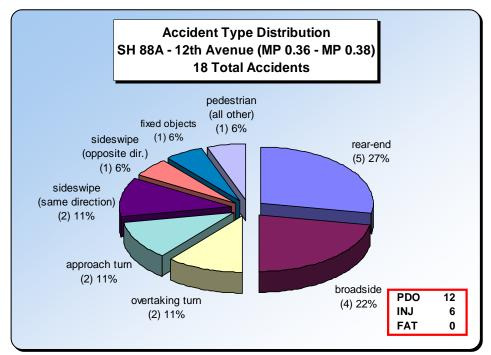
The intersection of SH 88 and 12<sup>th</sup> Avenue is a non-signalized tee intersection. SH 88 has three through northbound and southbound lanes with a continuous TWLTL at this intersection. 12<sup>th</sup> Avenue is a two-way street that connects with SH 88 as a tee intersection to the west. The eastbound approach has a shared left and right turn lane. The posted speed limit is 25 mph on 12<sup>th</sup> Avenue and 35 mph on SH 88.

The following observations were made during field visits:

- There are luminaires.
- ▶ Pavement markings are in good condition through the section.
- ▶ The median is striped as a TWLTL.

**Figure 10** shows a graphical representation of the accident types for this intersection. Of the 18 reported accidents, *rear-end* is the predominant accident type (27%) followed by *broadside* (22%), *overtaking turn* (11%), *approach turn* (11%) and *sideswipe (same direction)* (11%).

Figure 11. SH 88/12th Avenue Total Accident Breakdown





*Broadside* accidents are higher than the statewide average for this type of intersection. There were 4 broadside accidents during the study period, all caused by eastbound vehicles on 12<sup>th</sup> Avenue attempting left turns onto SH 88. The accidents all occurred when the left turning vehicle collided with a southbound vehicle typically in the furthest east southbound lane suggesting that vehicles are misjudging the speed of vehicles approaching the intersection and attempting to cross without sufficient time. Consider limiting access onto SH 88 by including left turn restrictions from eastbound 12<sup>th</sup> Avenue.

High traffic volumes and congestion in the corridor were contributing factors to the frequency of *rear-end* type accidents. Reviewing the signal timings and progression along the corridor to provide better traffic flow may reduce the frequency of *rear-end* and *broadside* type accidents.

#### 5.5 SH 88, from 12<sup>th</sup> Avenue to 10<sup>th</sup> Avenue (MP 0.39 – 0.49)

The 12<sup>th</sup> Avenue to 10<sup>th</sup> Avenue segment includes the non-signalized tee intersection of SH 88 / 11<sup>th</sup> Avenue. 11<sup>th</sup> Avenue is a two way driveway providing access to the Denver Health Westside Family Health Center which connects to SH 88 as a tee intersection to the east. The section also includes driveway accesses to local businesses along SH 88. SH 88 has three through northbound and southbound lanes with a continuous TWLTL in this section. The posted speed limit is 35 mph on SH 88.

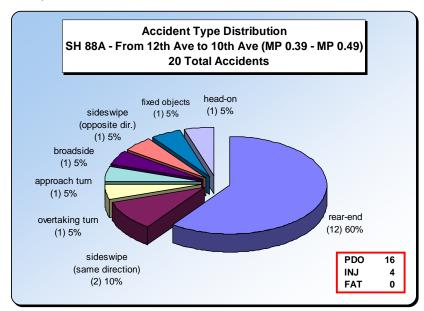
The following observations were made during field visits:

- There are luminaires.
- ▶ The median is striped as a TWLTL.
- ▶ Pavement markings are in good condition through the section.
- ► There is a northbound bus stop located 50 feet north of the intersection with 10<sup>th</sup> Avenue.

**Figure 11** shows a graphical representation of the accident types for this section. Of the 20 reported accidents, *rear-end* is the predominant accident type (60%) followed by *sideswipe* (same direction) (10%).



SH 88, from 12th Avenue to 10th Avenue Total Accident Breakdown Figure 12.



There are numerous access points along this segment. Consider installing a raised-curb median along the section to limit the number of allowed left turn access movements. This may help reduce the number of rear-end accidents as well as the sideswipe (same direction), broadside, and approach turn accidents.

High traffic volumes and congestion in the corridor were also contributing factors to the frequency of rear-end type accidents. Reviewing the signal timings and progression along the corridor to provide better traffic flow may reduce the frequency of rear-end and broadside type accidents.



#### 6.0 CONCLUSIONS AND RECOMMENDATIONS

The following conclusions and recommendations for Federal Boulevard between 10<sup>th</sup> Avenue and Howard Place are based on an analysis of three years of accident data and field observations by Felsburg, Holt, and Ullevig staff. Additionally, results from the Parsons Brinckerhoff report, <u>Safety Assessment Report for State Highway 88 (Federal Boulevard)</u> between Milepost 0.50 and 2.00, from 10<sup>th</sup> Avenue to Alameda Avenue have been included to show the findings between 5<sup>th</sup> Avenue and 10<sup>th</sup> Avenue and to provide consistency between the two reports.

SH 88 is a high accident corridor with several locations along its length where certain accident types exceed the statewide average. The overall three-year average accident rates are three to seven times higher than the statewide average rates for similar Federal Aid Primary Urban state highways. The accident location and severity plot, **Figure 5**, shows the change in accident frequency based on location along Federal Boulevard. Most significantly, the low frequency of accidents between 10<sup>th</sup> Avenue and Holden Place represent the only portion of Federal Boulevard within the study area which has already been widened to 6-lanes and has limited access from local side streets. The principle recommendation from this safety assessment includes the continued widening of Federal Boulevard throughout the remainder of the study area by adding another northbound lane to balance the lane configuration.

#### Overall Corridor Recommendations:

- Add an additional northbound lane between 5<sup>th</sup> Avenue and 10<sup>th</sup> Avenue and Holden Place and Howard Place to balance the lane configuration.
- Improve signal timing and progression along this corridor.
- Perform an access management study. The study should be designed to consider the consolidation of accesses where possible, install a center median to restrict left turns, and relocate bus stops to improve safety and reduce accidents.
- Consider the installation of a raised curb median through the section to limit turning movements across SH 88.
- Upgrade and standardize lane widths to 11 feet.
- Implement a standard typical section to maintain consistency for both the roadway and sidewalk.
- Upgrade all necessary curb ramps to be ADA compliant.
- Install directional sidewalk ramps and appropriate signage to discourage illegal pedestrian crossings of SH 88.
- Upgrade curb radii to current standards.
- Relocate fixed objects to a minimum of 1.5 feet from the back of all curbs as recommended by AASHTO, or 3-4 feet away from the back of all curbs as preferred by CCD, or at some standard distance agreed to by CCD and CDOT.
- Analyze and address drainage and skid resistance of the roadway surface.
- Install appropriate pavement markings, signing, and delineation.
- Upgrade signing and mailbox support to current breakaway characteristics.
- Upgrade signage to current retro-reflectivity standards.



#### ➤ SH88, from Howard Place to Holden Place (MP 0.17-0.29)

- Widen the section to three lanes in each direction.
- Install a raised-curb median along the section.

#### ► SH 88/Holden Place (MP 0.30 – 0.32)

- This signal is planned to be replaced by the West Corridor project.
  - o Ensure all northbound and southbound signal heads are upgraded to 12-inches.
  - Ensure all signal heads are upgraded to LED.
  - Preserve the 16 inch countdown pedestrian signal.

#### ▶ SH 88, from Holden Place to 12<sup>th</sup> Avenue (MP 0.33 – 0.35)

- None specific to this segment.
- ► SH 88 / 12<sup>th</sup> Avenue (MP 0.36 0.38)
  - Consider limiting access onto SH 88 by installing a new center median to restrict left turns from eastbound 12<sup>th</sup> Avenue.
- ► SH 88, from 12<sup>th</sup> Avenue to 10<sup>th</sup> Avenue (MP 0.39 0.49)
  - Install a raised-curb median along the section limiting the number of allowed left turn access movements.

The following conclusions and recommendations are based on results from the Parsons Brinckerhoff report, Safety Assessment Report for State Highway 88 (Federal Boulevard) between Milepost 0.50 and 2.00, from 10<sup>th</sup> Avenue to Alameda Avenue, and further review by City and County of Denver staff.

#### ► SH 88 / 10<sup>th</sup> Avenue (MP 0.50 – 0.52)

- Position signal heads in line with the lane assignments and not in the curb and gutter.
- Upgrade pedestrian heads to LED and signal heads to 16-inch LED countdown.
- ► SH 88, from 10<sup>th</sup> Avenue to 8<sup>th</sup> Avenue (MP 0.53 0.73)
  - Sign for pedestrians to cross only at cross walks (MUTCD R9-2).
- ► SH 88 / 8<sup>th</sup> Avenue (MP 0.74 0.76)
  - Upgrade pedestrian heads to LED and signal heads to 16-inch LED countdown.
- **▶** SH 88, from 8<sup>th</sup> Avenue to 7<sup>th</sup> Avenue (MP 0.77 0.86)
  - None specific to this segment.
- > SH 88 / 7<sup>th</sup> Avenue (MP 0.87)
  - Restrict access to a right in right out movement.
- ► SH 88, from 7<sup>th</sup> Avenue to 6<sup>th</sup> Avenue (MP 0.88 1.02)
  - None specific to this segment.
- > SH 88 / 6<sup>th</sup> Avenue Westbound Ramps (MP 1.03 1.08)
  - Adjust, repair, and upgrade the existing guardrail and bridge rail to meet current standards of bridge over 6<sup>th</sup> Avenue.
  - Change the existing northbound protected-permitted left-turn to protected only.



- Upgrade pedestrian heads to LED and signal heads to 16-inch LED countdown.
- Install signal head back plates at the intersection
- Review the signing, striping, channelization and delineation for the westbound off ramp.

#### ➤ SH 88 / 6<sup>th</sup> Avenue Eastbound Off-Ramp (MP 1.09 – 1.11)

- Add graphics that prohibits bicycles from crossing the north leg of this intersection (MUTCD R5-6).
- Upgrade pedestrian heads to 16-inch LED countdown.

#### ► SH 88 / 6<sup>th</sup> Avenue Eastbound On-Ramp (MP 1.12) (5<sup>th</sup> Avenue)

- Add southbound guide signage to improve visibility and information about the location of the on-ramp.
- Perform a signal warrant analysis for signalization of this intersection.
- Add a graphic that prohibits bicycles to enter this street (MUTCD R5-6).



## APPENDIX A CDOT THREE-YEAR SUMMARY OF TRAFFIC ACCIDENTS

FELSBURG HOLT & ULLEVIG Appendix A



# Colorado Department of Transportation Transportation Safety and Traffic Engineering Detailed Accident Summary Report

01/22/2009

Job #: 20090122093658

Highway: 88A			Begin: (	0.17 <b>End</b> :	1.12 <b>F</b>	rom:01/0	1/2001	To:12/31	/2003
Severity		Multi-Veh	icle	Locat	ion				
PDO: 380		One V	'ehicle: 24	4	On Road:	509	Off in M	ledian:	0
INJ: 147	215 :Injured	Two Ve		1 Off	Road Left:	5	Unk	known:	0
FAT: 4	4 :Killed	Three or	More: 70	6 Off F	Road Right:	16	_		
Total: 531		Unl	known:	Off Ro	oad at Tee:	1		Total:	531
Total. 331			Total: 53	1					
Accident Type									
Overturnir	ng: 1	Dom	nestic Animal:	0				Tree:	2
Other Non Collision	•	20	Wild Animal:	0			Large B		0
School Age Ped		Liah	nt/Utility Pole:	10		Roo	cks in Ro		0
Other Pedestriar		•	Signal Pole:	1				ricade:	0
Broadsid			Sign:	0			Wall/Bu		1
Head C			Bridge Rail:	1			Crash Cu	•	0
Rear Er			Guard Rail:	0				lailbox:	0
Sideswipe (Same		Me	edian Barrier:	0		Oth	er Fixed (		1
Sideswipe (Opposite	,		ge Abutment:	1			ng Other (	-	2
Approach Tu	,	· ·	Column/Pier:	0	Road	Maintena	-	-	0
Overtaking Tu			ert/Headwall:	0	rtoda	Mannone	•	known:	1
Parked Motor Vehic			Embankment:	0					-
Railway Vehic		_	Curb:	5				Total:	531
Bicyc		De	lineator Post:	0		Tota	I Fixed O	hiects:	23
Motorized Bicyc		50	Fence:	1			l Other O	-	2
Lighting Conditions				W	eather Con	ditions_			
	Daylight:	343			No	ne: 49	22	Dust:	0
Day	wn or Dusk:	12					11	Wind:	0
		167		Q <sub>r</sub>	now/Sleet/H			known:	6
1	- Unlighted:	4		Si		og:	1 🗖	KIIOWII.	0
Daik	Unknown:	5			F.	og.	' <u> </u>	Total:	531
		531 Road	d Conditions_			<u>Mainli</u>	ne/Ramp	s/Fronta	age Rds
D. I.D. I. I.	1 Otal.	00.		Dry:	480			ainline:	529
Road Description				Wet:	25	Cross	sroad (Ra		0
At I	ntersection:	273		Muddy:	0	Dames	Fronta	ige Rd:	0
At Drivew	ay Access:	39		Snowy:	11	Ramp			
	on Related:	51		lcy:	4	E			0
Non Intersec	tion Urban:	115		Slushy:	1	C			0
I .	In Alley:	0	Foreig	gn Material:	0				0
	iii Alley.					E			0
Non Interse	-	0	With Road	Treatment:	0			) T:	0
Non Interse	-	=0	With Road Dry w/Icy Road		0	F			
Non Interse	ction Rural:	53	Ory w/Icy Road	Treatment:		F G			
Non Interse	ction Rural: Ramp: Unknown:	53 0 V	Ory w/Icy Road Vet w/Icy Road	Treatment: Treatment:		G	i: 0	)	
Non Interse	ction Rural: Ramp: Unknown:	53 [ 0 V 531 Sno	Ory w/Icy Road Vet w/Icy Road wy w/Icy Road	Treatment: Treatment: Treatment:	0 1 1	Intsx F	rontage/	/Ramps	
Non Interse  Accident Rates	ction Rural: Ramp: Unknown:	53 0 V 531	Ory w/Icy Road Vet w/Icy Road wy w/Icy Road Icy w/Icy Road	Treatment: Treatment: Treatment: Treatment:	0 1 1 0	Intsx F	Frontage/	/ <mark>Ramps</mark> -	0
Accident Rates	ction Rural: Ramp: Unknown: Total:	53 [ V 531 Sno	Ory w/Icy Road Vet w/Icy Road wy w/Icy Road	Treatment: Treatment: Treatment: Treatment: Treatment:	0 1 1 0 0	Intsx F	Frontage/	/ <mark>Ramps</mark> -	0
Accident Rates PDO: 8.95 MVMT	ction Rural: Ramp: Unknown: Total:	53 [ V 531 Sno	Ory w/Icy Road Vet w/Icy Road wy w/Icy Road Icy w/Icy Road	Treatment: Treatment: Treatment: Treatment: Treatment: Unknown:	0 1 1 0 0 8	Intsx F	Frontage/	/ <mark>Ramps</mark> - ) N: ) P:	0
Accident Rates	ction Rural: Ramp: Unknown: Total: Total: 12.51 M	53 [ V 531 Sno	Ory w/Icy Road Vet w/Icy Road wy w/Icy Road Icy w/Icy Road	Treatment: Treatment: Treatment: Treatment: Treatment:	0 1 1 0 0	Intsx F	Frontage/	/ <mark>Ramps</mark> -	

Highway: 88A			Begin:	0.17 <b>End:</b> 1.12 <b>From:</b> 0	1/01/2001	To:12/3	31/2003
Vehicle Type	Veh 1	Veh 2	Veh 3	Vehicle Movement	Veh 1	Veh 2	Veh 3
Passenger Car/Van:	337	359	53	Going Straight:	293	253	17
Passenger Car/Van w/Trl:	0	2	1	Slowing:	12	33	5
Pickup Truck/Utility Van:	96	110	13	Stopped in Traffic:	7	148	40
Pickup Truck/Utility Van w/Trl:	1	1	0	Making Right Turn:	29	10	0
Truck 10k lbs or Less:	6	3	0	Making Left Turn:	125	41	3
Trucks > 10k lbs/Bus > 15 People:	3	9	1	Making U-Turn:	1	0	0
School Bus < 15 People:	0	1	0	Passing:	2	1	1
Non School Bus < 15 People:	0	1	1	Backing:	9	0	0
Motorhome:	0	0	0	Enter/Leave Parked Position:	1	0	0
Motorcycle:	1	5	0	Starting in Traffic:	5	2	0
Bicycle:	2	4	0	Parked:	0	1	1
Motorized Bicycle:	0	0	0	Changing Lanes:	21	9	1
Farm Equipment:	0	0	0	Avoiding Object in Road:	0	1	0
Hit and Run - Unknown:	74	3	0	Weaving:	5	0	0
Other:	0	4	0	Other:	10	3	1
Unknown:	11	5	7	Unknown:	11	5	7
Total:	531	507	76	Total:	531	507	76

Contributing Factor	Veh 1	Veh 2	Veh 3
No Apparent Contributing Factor:	292	452	65
Asleep at the Wheel:	3	0	0
Illness:	3	0	0
Distracted by Passenger:	2	0	0
Driver Inexperience:	40	5	0
Driver Fatigue:	2	0	0
Driver Preoccupied:	66	3	0
Driver Unfamilar with Area:	3	0	0
Driver Emotionally Upset:	1	0	0
Evading Law Enforcement Officier:	2	0	0
Physical Disability:	2	0	0
Unknown:	115	47	11
Total:	531	507	76

Direction	Veh 1	Veh 2	Veh 3
North:	269	245	27
Northeast:	0	0	0
East:	32	25	3
Southeast:	2	1	0
South:	150	183	11
Southwest:	1	0	0
West:	71	51	5
Northwest:	0	0	0
Unknown:	6	2	30
Total:	531	507	76

Condition of Driver	Veh 1	Veh 2	Veh 3
No Impairment Suspected:	321	450	61
Alcohol Involved:	30	2	0
RX Drugs or Medication Involved:	0	0	0
Illegal Drugs Involved:	0	0	0
Alcohol and Drugs Involved:	2	0	0
Driver/Pedestrian not Observed:	90	17	4
Unknown:	88	38	11
Total:	531	507	76

**ADT:** 38773 **WHI:** 19.24 **Length:** 1.00 **Coris File:** tcoris2003.dbf

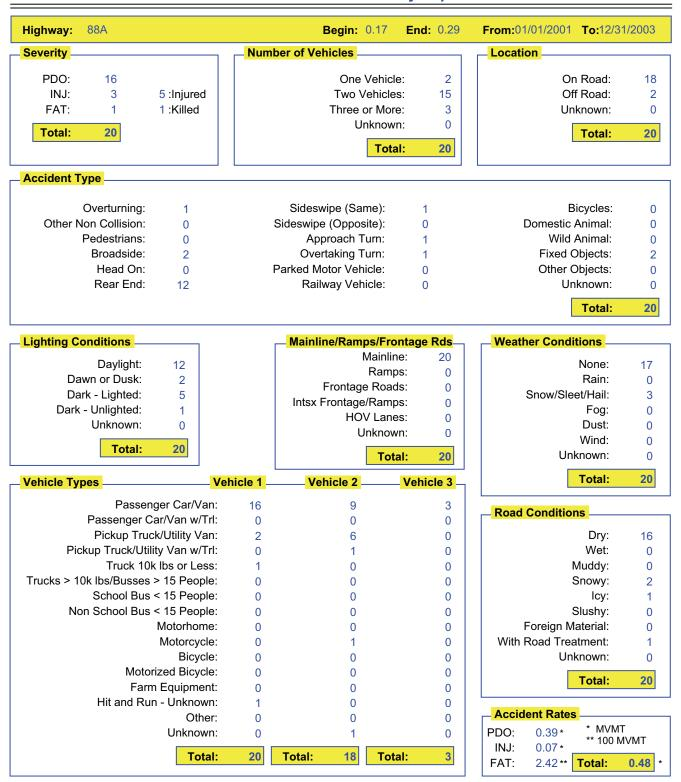


# APPENDIX B CDOT THREE-YEAR SUMMARY OF ACCIDENTS BY SEGMENT

FELSBURG HOLT & ULLEVIG Appendix B

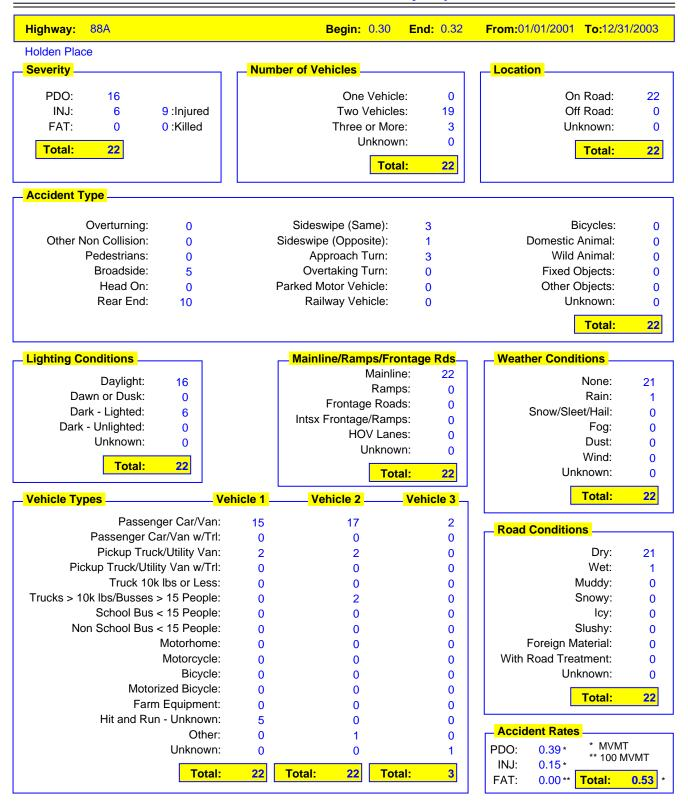


01/22/2009





11/10/2008





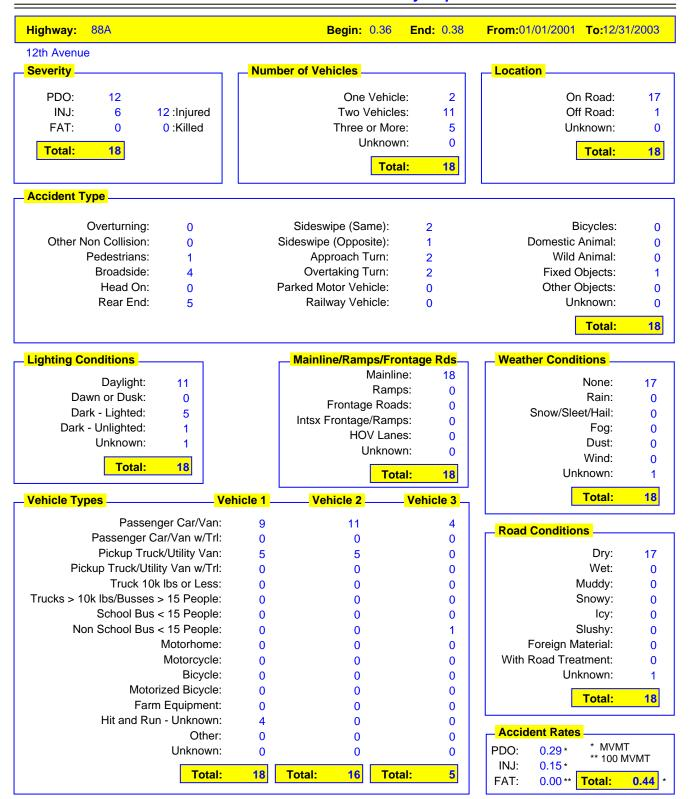
11/10/2008

Job #: 20081110132059

88A From:01/01/2001 To:12/31/2003 Highway: Begin: 0.33 End: 0.35 Holden Place to 12th Avenue Severity **Number of Vehicles** Location PDO: 6 One Vehicle: 2 On Road: 8 INJ: 3 5:Injured Two Vehicles: 8 Off Road: 2 FAT: 1 1:Killed Three or More: 0 Unknown: 0 Unknown: 0 Total: 10 Total: 10 Total: 10 **Accident Type** Overturning: 0 Sideswipe (Same): Bicycles: 0 Other Non Collision: Sideswipe (Opposite): 0 Domestic Animal: 0 0 Approach Turn: Wild Animal: Pedestrians: 1 0 0 Broadside: Overtaking Turn: Fixed Objects: 0 0 2 Other Objects: Head On: 2 Parked Motor Vehicle: 0 0 Rear End: Railway Vehicle: 0 Unknown: 0 Total: 10 Mainline/Ramps/Frontage Rds Lighting Conditions **Weather Conditions** Mainline: 10 Daylight: 6 None: 9 Ramps: 0 Dawn or Dusk: Rain: 0 1 Frontage Roads: 0 Dark - Lighted: Snow/Sleet/Hail: 3 1 Intsx Frontage/Ramps: 0 Dark - Unlighted: Fog: 0 0 **HOV Lanes:** 0 Unknown: Dust: 0 0 Unknown: 0 Wind: 0 Total: 10 Unknown: 0 Total: 10 Total: 10 Vehicle 2 Vehicle Types Vehicle 1 Vehicle 3 Passenger Car/Van: 6 6 0 **Road Conditions** Passenger Car/Van w/Trl: 0 0 1 Pickup Truck/Utility Van: Dry: 4 0 0 8 Pickup Truck/Utility Van w/Trl: Wet: 0 0 0 0 Truck 10k lbs or Less: 0 0 0 Muddy: 0 Trucks > 10k lbs/Busses > 15 People: Snowy: 0 0 0 1 School Bus < 15 People: 0 0 0 Icy: 1 Non School Bus < 15 People: 0 0 0 Slushy: 0 Motorhome: Foreign Material: 0 0 0 0 With Road Treatment: Motorcycle: 0 0 0 0 Bicycle: Unknown: 0 0 0 0 Motorized Bicycle: 0 0 0 10 Total: Farm Equipment: 0 0 0 Hit and Run - Unknown: 0 0 0 **Accident Rates** Other: 0 0 0 \* MVMT PDO: Unknown: 0.15 0 1 0 \*\* 100 MVMT 0.07 \* INJ: Total: 10 Total: Total: FAT: 2.42 \*\* 0.24 Total:



11/10/2008





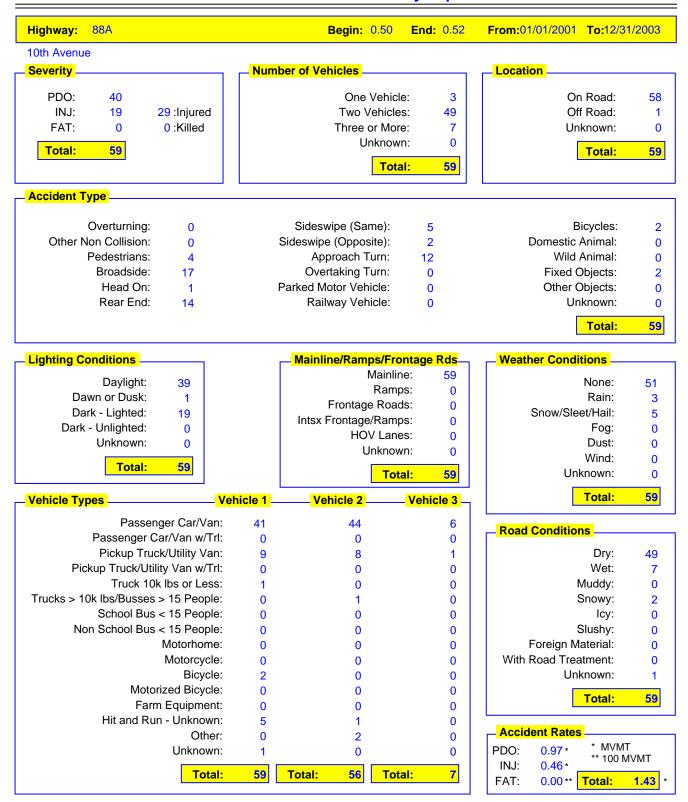
11/10/2008

Job #: 20081110132519

88A From:01/01/2001 To:12/31/2003 Highway: Begin: 0.39 End: 0.49 12th Avenue to 10th Avenue Severity **Number of Vehicles** Location PDO: 16 One Vehicle: 1 On Road: 18 INJ: 4 5:Injured Two Vehicles: 16 Off Road: 2 FAT: 0 0:Killed Three or More: 3 Unknown: 0 Unknown: 0 Total: 20 Total: 20 Total: 20 **Accident Type** Overturning: 0 Sideswipe (Same): Bicycles: 0 Other Non Collision: Sideswipe (Opposite): Domestic Animal: 0 1 0 Approach Turn: Wild Animal: Pedestrians: 0 1 0 Broadside: Overtaking Turn: Fixed Objects: 1 1 Other Objects: Head On: Parked Motor Vehicle: 0 0 1 Rear End: Railway Vehicle: 0 Unknown: 0 12 20 Total: Mainline/Ramps/Frontage Rds Lighting Conditions **Weather Conditions** Mainline: 20 Daylight: None: 16 19 Ramps: 0 Dawn or Dusk: Rain: 0 1 Frontage Roads: 0 Dark - Lighted: Snow/Sleet/Hail: 3 1 Intsx Frontage/Ramps: 0 Dark - Unlighted: Fog: 0 0 **HOV Lanes:** 0 Unknown: Dust: 0 0 Unknown: 0 Wind: 0 Total: 20 Unknown: 0 Total: 20 Total: 20 Vehicle 2 Vehicle Types Vehicle 1 Vehicle 3 Passenger Car/Van: 13 12 3 **Road Conditions** Passenger Car/Van w/Trl: 0 0 0 Pickup Truck/Utility Van: Dry: 4 5 0 19 Pickup Truck/Utility Van w/Trl: Wet: 0 0 0 0 Truck 10k lbs or Less: 0 0 0 Muddy: 0 Snowy: Trucks > 10k lbs/Busses > 15 People: 0 2 0 0 School Bus < 15 People: 0 0 0 Icy: 0 Non School Bus < 15 People: 0 0 0 Slushy: Motorhome: Foreign Material: 0 0 0 0 With Road Treatment: Motorcycle: 0 0 0 0 Bicycle: Unknown: 0 0 0 0 Motorized Bicycle: 0 0 0 20 Total: Farm Equipment: 0 0 0 Hit and Run - Unknown: 2 0 0 **Accident Rates** Other: 0 0 0 \* MVMT PDO: 0.39 Unknown: 1 0 0 \*\* 100 MVMT INJ: 0.10 \* Total: 20 Total: 19 Total: FAT: 0.00 \*\* **Total:** 0.48



11/10/2008





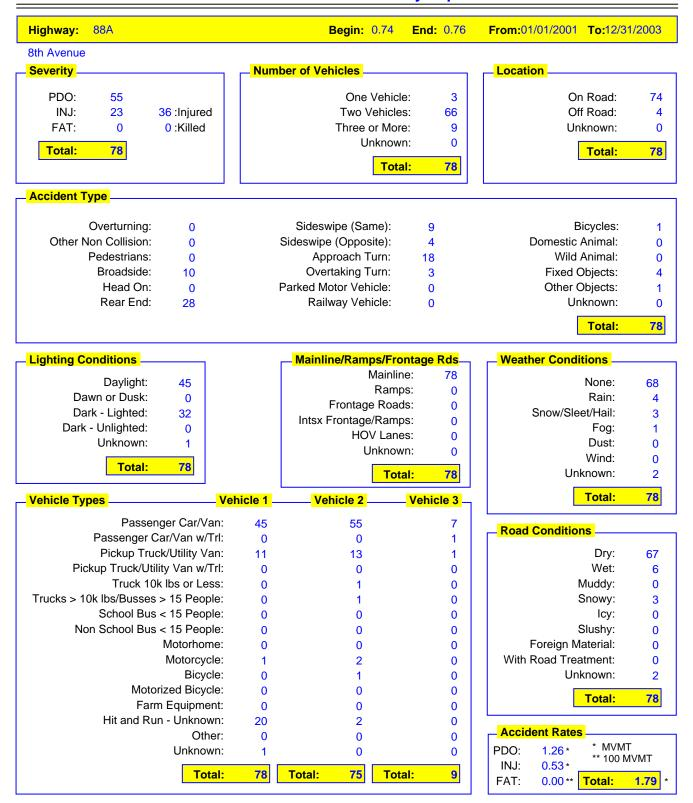
11/10/2008

Job #: 20081110133101

88A From:01/01/2001 To:12/31/2003 Highway: Begin: 0.53 End: 0.73 10th Avenue to 8th Avenue Severity **Number of Vehicles** Location PDO: 35 One Vehicle: 4 On Road: 47 INJ: 15 26:Injured Two Vehicles: 40 Off Road: 4 FAT: 1 1:Killed Three or More: 7 Unknown: 0 Unknown: 0 Total: 51 Total: 51 Total: 51 **Accident Type** Overturning: 0 Sideswipe (Same): Bicycles: 0 Other Non Collision: Sideswipe (Opposite): 3 Domestic Animal: 0 0 Approach Turn: Wild Animal: Pedestrians: 2 8 0 Broadside: Overtaking Turn: Fixed Objects: 5 1 4 Other Objects: Head On: 2 Parked Motor Vehicle: 1 1 Rear End: 20 Railway Vehicle: 0 Unknown: 0 51 Total: Mainline/Ramps/Frontage Rds Lighting Conditions **Weather Conditions** Mainline: 51 Daylight: 32 None: 47 Ramps: 0 Dawn or Dusk: 1 Rain: 0 Frontage Roads: 0 Dark - Lighted: Snow/Sleet/Hail: 3 15 Intsx Frontage/Ramps: 0 Dark - Unlighted: Fog: 2 0 **HOV Lanes:** 0 Unknown: Dust: 1 0 Unknown: 0 Wind: 0 Total: **51** Unknown: Total: 51 1 Total: **51** Vehicle 2 Vehicle 3 Vehicle Types Vehicle 1 Passenger Car/Van: 33 37 5 **Road Conditions** Passenger Car/Van w/Trl: 0 0 0 Pickup Truck/Utility Van: 10 5 Dry: 44 1 Pickup Truck/Utility Van w/Trl: Wet: 0 0 0 3 Truck 10k lbs or Less: 0 0 0 Muddy: 0 Trucks > 10k lbs/Busses > 15 People: Snowy: 0 0 0 2 School Bus < 15 People: 0 0 0 Icy: 1 Non School Bus < 15 People: 0 0 Slushy: 0 Motorhome: Foreign Material: 0 0 0 0 With Road Treatment: Motorcycle: 0 0 0 1 Bicycle: Unknown: 0 0 0 1 Motorized Bicycle: 0 0 0 **51** Total: Farm Equipment: 0 0 0 Hit and Run - Unknown: 6 0 0 **Accident Rates** Other: 0 1 0 \* MVMT PDO: Unknown: 2 2 0.85 1 \*\* 100 MVMT 0.36 \* INJ: 51 47 Total: Total: Total: 7 FAT: 2.42 \*\* 1.23 Total:



11/10/2008





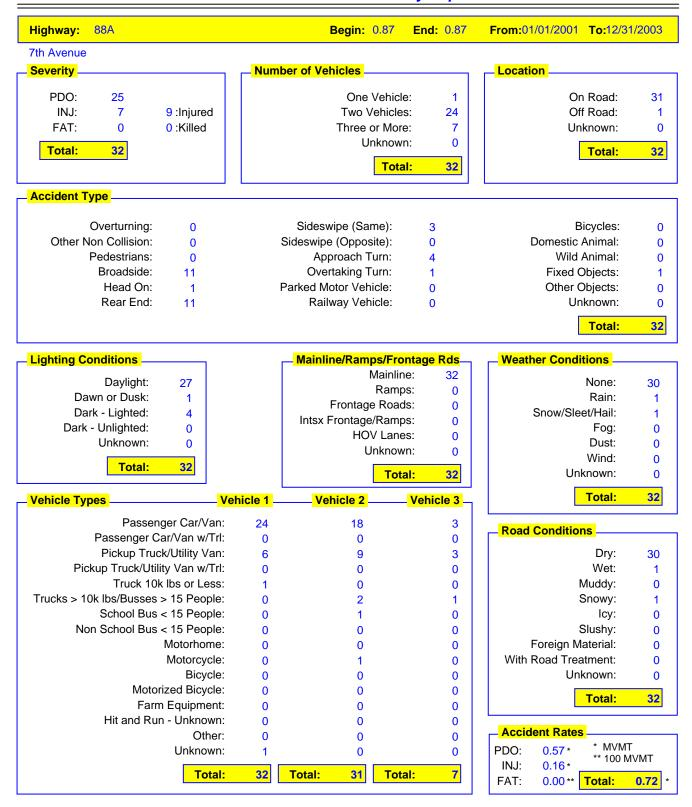
11/10/2008

Job #: 20081110133509

88A From:01/01/2001 To:12/31/2003 Highway: Begin: 0.77 End: 0.86 8th Avenue to 7th Avenue Severity **Number of Vehicles** Location PDO: One Vehicle: 34 1 On Road: 44 INJ: 11 16:Injured Two Vehicles: 37 Off Road: 1 FAT: 0 0:Killed Three or More: 7 Unknown: 0 Unknown: 0 Total: 45 Total: 45 Total: 45 **Accident Type** Overturning: 0 Sideswipe (Same): Bicycles: 0 13 Other Non Collision: Sideswipe (Opposite): Domestic Animal: 0 0 0 Approach Turn: Wild Animal: Pedestrians: 1 1 0 Broadside: Overtaking Turn: Fixed Objects: 2 1 1 Other Objects: Head On: Parked Motor Vehicle: 0 0 0 Rear End: 26 Railway Vehicle: 0 Unknown: 0 45 Total: Mainline/Ramps/Frontage Rds Lighting Conditions **Weather Conditions** Mainline: 44 Daylight: None: 42 29 Ramps: Dawn or Dusk: 2 Rain: 1 Frontage Roads: 0 Dark - Lighted: Snow/Sleet/Hail: 12 0 Intsx Frontage/Ramps: 0 Dark - Unlighted: Fog: 0 0 **HOV Lanes:** 0 Unknown: Dust: 2 0 Unknown: 0 Wind: 0 Total: 45 Unknown: 45 2 Total: Total: 45 Vehicle 2 Vehicle 3 Vehicle Types Vehicle 1 Passenger Car/Van: 29 34 5 **Road Conditions** Passenger Car/Van w/Trl: 0 0 0 Pickup Truck/Utility Van: 5 10 0 Dry: 41 Pickup Truck/Utility Van w/Trl: Wet: 0 0 0 2 Truck 10k lbs or Less: 0 0 Muddy: 0 1 Trucks > 10k lbs/Busses > 15 People: Snowy: 0 0 0 0 School Bus < 15 People: 0 0 0 Icy: 0 Non School Bus < 15 People: 0 0 0 Slushy: 0 Motorhome: Foreign Material: 0 0 0 0 With Road Treatment: Motorcycle: 0 0 0 0 Bicycle: Unknown: 0 0 0 2 Motorized Bicycle: 0 0 0 45 Total: Farm Equipment: 0 0 0 Hit and Run - Unknown: 9 0 0 **Accident Rates** Other: 0 0 0 \* MVMT PDO: Unknown: 2 0.77 1 0 \*\* 100 MVMT 0.25 \* INJ: 45 44 7 Total: Total: Total: 0.00 \*\* 1.02 FAT: Total:



11/10/2008





11/10/2008

Job #: 20081110133847

88A From:01/01/2001 To:12/31/2003 Highway: Begin: 0.88 End: 1.02 7th Avenue to 6th Avenue Severity **Number of Vehicles** Location PDO: 10 One Vehicle: 0 On Road: 17 INJ: 6 6:Injured Two Vehicles: 11 Off Road: 0 FAT: 1 1:Killed Three or More: 6 Unknown: 0 Unknown: 0 Total: 17 Total: 17 Total: 17 **Accident Type** Overturning: 0 Sideswipe (Same): Bicycles: 1 Other Non Collision: Sideswipe (Opposite): 0 Domestic Animal: 0 0 Approach Turn: Wild Animal: Pedestrians: 0 1 0 Broadside: Overtaking Turn: Fixed Objects: 1 0 1 Other Objects: Head On: Parked Motor Vehicle: 0 0 1 Rear End: Railway Vehicle: 0 Unknown: 0 11 17 Total: Mainline/Ramps/Frontage Rds Lighting Conditions **Weather Conditions** Mainline: 17 Daylight: None: 10 17 Ramps: 0 Dawn or Dusk: 0 Rain: 0 Frontage Roads: 0 Dark - Lighted: Snow/Sleet/Hail: 7 0 Intsx Frontage/Ramps: 0 Dark - Unlighted: Fog: 0 0 **HOV Lanes:** 0 Unknown: Dust: 0 0 Unknown: 0 Wind: 0 Total: 17 Unknown: 17 0 Total: Total: **17** Vehicle 2 Vehicle 3 Vehicle Types Vehicle 1 Passenger Car/Van: 10 13 3 **Road Conditions** Passenger Car/Van w/Trl: 0 0 0 Pickup Truck/Utility Van: 3 3 2 Dry: 17 Pickup Truck/Utility Van w/Trl: Wet: 0 0 0 0 Truck 10k lbs or Less: 0 0 0 Muddy: 0 Snowy: Trucks > 10k lbs/Busses > 15 People: 0 0 0 0 School Bus < 15 People: 0 0 0 Icy: 0 Non School Bus < 15 People: 0 0 0 Slushy: 0 Motorhome: Foreign Material: 0 0 0 0 With Road Treatment: Motorcycle: 0 0 0 0 Bicycle: Unknown: 0 1 0 0 Motorized Bicycle: 0 0 0 **17** Total: Farm Equipment: 0 0 0 Hit and Run - Unknown: 4 0 0 **Accident Rates** Other: 0 0 0 \* MVMT PDO: Unknown: 0 0.23 0 1 \*\* 100 MVMT INJ: 0.14 \* Total: 17 Total: 17 Total: 2.26 \*\* 0.38 FAT: Total:



11/10/2008

Job #: 20081110134019

88A From:01/01/2001 To:12/31/2003 Highway: Begin: 1.03 End: 1.08 6th Avenue Westbound Ramps Severity **Number of Vehicles** Location PDO: 61 One Vehicle: 1 On Road: 91 INJ: 30 40:Injured Two Vehicles: 78 Off Road: 0 FAT: 0 0:Killed Three or More: 12 Unknown: 0 Unknown: 0 Total: 91 Total: 91 Total: 91 **Accident Type** Overturning: 0 Sideswipe (Same): Bicycles: 0 14 Other Non Collision: Sideswipe (Opposite): Domestic Animal: 0 0 0 Approach Turn: Wild Animal: Pedestrians: 1 25 0 Broadside: Overtaking Turn: Fixed Objects: 17 0 1 Other Objects: Head On: Parked Motor Vehicle: 0 0 3 Rear End: 29 Railway Vehicle: 0 Unknown: 1 91 Total: Mainline/Ramps/Frontage Rds Lighting Conditions **Weather Conditions** Mainline: 90 Daylight: 56 None: 88 Ramps: Dawn or Dusk: 2 Rain: 0 Frontage Roads: 0 Dark - Lighted: Snow/Sleet/Hail: 33 3 Intsx Frontage/Ramps: 0 Dark - Unlighted: Fog: 0 0 **HOV Lanes:** 0 Unknown: Dust: 0 0 Unknown: 0 Wind: 0 Total: 91 Unknown: 0 Total: 91 Total: 91 Vehicle 2 Vehicle 3 Vehicle Types Vehicle 1 Passenger Car/Van: 52 64 **Road Conditions** Passenger Car/Van w/Trl: 0 0 Pickup Truck/Utility Van: 23 23 3 Dry: 86 Pickup Truck/Utility Van w/Trl: Wet: 0 0 2 1 Truck 10k lbs or Less: 1 0 Muddy: 0 1 Snowy: Trucks > 10k lbs/Busses > 15 People: 2 0 0 0 School Bus < 15 People: 0 0 0 Icy: 1 Non School Bus < 15 People: 0 0 0 Slushy: 0 Motorhome: Foreign Material: 0 0 0 0 With Road Treatment: Motorcycle: 0 0 0 1 Bicycle: Unknown: 0 0 0 1 Motorized Bicycle: 0 0 0 91 Total: Farm Equipment: 0 0 0 Hit and Run - Unknown: 9 0 0 **Accident Rates** Other: 0 0 0 \* MVMT PDO: Unknown: 3 1.38 1 2 \*\* 100 MVMT 0.68 \* INJ: 91 Total: Total: 90 Total: 12 0.00 \*\* 2.06 FAT: Total:



11/10/2008

Job #: 20081110134407

88A From:01/01/2001 To:12/31/2003 Highway: Begin: 1.09 End: 1.11 6th Avenue Eastbound Ramp Severity **Number of Vehicles** Location PDO: One Vehicle: 36 4 On Road: 42 INJ: 10 12:Injured Two Vehicles: 37 Off Road: 4 FAT: 0 0:Killed Three or More: 5 Unknown: 0 Unknown: 0 Total: 46 Total: 46 Total: 46 **Accident Type** Overturning: 0 Sideswipe (Same): Bicycles: 2 1 Other Non Collision: Sideswipe (Opposite): 2 Domestic Animal: 0 0 Approach Turn: Wild Animal: Pedestrians: 0 0 0 Broadside: Overtaking Turn: Fixed Objects: 4 0 4 Other Objects: Head On: 2 Parked Motor Vehicle: 0 0 Rear End: 31 Railway Vehicle: 0 Unknown: 0 Total: 46 Mainline/Ramps/Frontage Rds Lighting Conditions **Weather Conditions** Mainline: 46 Daylight: 32 None: 45 Ramps: 0 Dawn or Dusk: 0 Rain: 0 Frontage Roads: 0 Dark - Lighted: Snow/Sleet/Hail: 14 1 Intsx Frontage/Ramps: 0 Dark - Unlighted: Fog: 0 0 **HOV Lanes:** 0 Unknown: Dust: 0 0 Unknown: 0 Wind: 0 Total: 46 Unknown: 46 0 Total: Total: 46 Vehicle 2 Vehicle 3 Vehicle Types Vehicle 1 Passenger Car/Van: 29 25 4 **Road Conditions** Passenger Car/Van w/Trl: 0 0 0 Pickup Truck/Utility Van: 7 14 Dry: 44 1 Pickup Truck/Utility Van w/Trl: Wet: 2 0 0 0 Truck 10k lbs or Less: 0 Muddy: 0 1 1 Trucks > 10k lbs/Busses > 15 People: Snowy: 0 1 0 0 School Bus < 15 People: 0 0 0 Icy: 0 Non School Bus < 15 People: 0 0 0 Slushy: 0 Motorhome: Foreign Material: 0 0 0 0 With Road Treatment: Motorcycle: 0 0 0 0 Bicycle: Unknown: 0 1 0 0 Motorized Bicycle: 0 0 0 46 Total: Farm Equipment: 0 0 0 Hit and Run - Unknown: 8 0 0 **Accident Rates** Other: 0 0 0 \* MVMT PDO: Unknown: 0.83 1 0 0 \*\* 100 MVMT 0.23 \* INJ: 5 Total: 46 Total: 42 Total: 0.00 \*\* 1.07 FAT: Total:



11/10/2008

Job #: 20081110134432

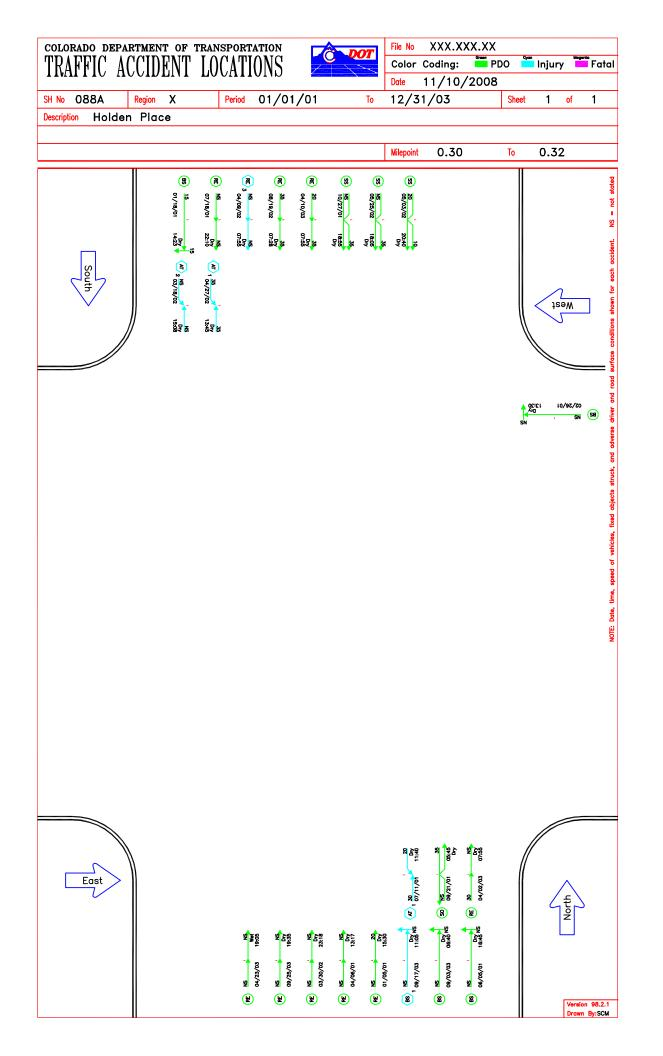
88A Highway: Begin: 1.12 End: 1.12 From:01/01/2001 To:12/31/2003 6th Avenue Eastbound On-Ramp (5th Avenue) Severity **Number of Vehicles** Location PDO: One Vehicle: 18 0 On Road: 22 INJ: 4 5:Injured Two Vehicles: 20 Off Road: 0 FAT: 0 0:Killed Three or More: 2 Unknown: 0 Unknown: 0 Total: 22 Total: 22 Total: 22 **Accident Type** Overturning: 0 Sideswipe (Same): Bicycles: 2 1 Other Non Collision: Sideswipe (Opposite): Domestic Animal: 0 1 0 Approach Turn: Wild Animal: Pedestrians: 0 10 0 Broadside: Overtaking Turn: Fixed Objects: 0 0 1 Other Objects: Head On: Parked Motor Vehicle: 0 0 0 Rear End: Railway Vehicle: 0 Unknown: 0 **22** Total: Mainline/Ramps/Frontage Rds Lighting Conditions **Weather Conditions** Mainline: 22 Daylight: 12 None: 21 Ramps: 0 Dawn or Dusk: Rain: 1 1 Frontage Roads: 0 Dark - Lighted: Snow/Sleet/Hail: 9 0 Intsx Frontage/Ramps: 0 Dark - Unlighted: 0 Fog: 0 **HOV Lanes:** 0 Unknown: Dust: 0 0 Unknown: 0 Wind: 0 Total: 22 Unknown: 22 0 Total: Total: 22 Vehicle 2 Vehicle 3 Vehicle Types Vehicle 1 Passenger Car/Van: 15 14 1 **Road Conditions** Passenger Car/Van w/Trl: 0 0 0 Pickup Truck/Utility Van: 5 7 Dry: 21 1 Pickup Truck/Utility Van w/Trl: Wet: 0 0 0 1 Truck 10k lbs or Less: 0 0 0 Muddy: 0 Snowy: Trucks > 10k lbs/Busses > 15 People: 1 0 0 0 School Bus < 15 People: 0 0 0 Icy: 0 Non School Bus < 15 People: 0 0 0 Slushy: 0 Motorhome: Foreign Material: 0 0 0 0 With Road Treatment: Motorcycle: 0 0 0 0 Bicycle: Unknown: 0 0 0 Motorized Bicycle: 0 0 0 **22** Total: Farm Equipment: 0 0 0 Hit and Run - Unknown: 0 0 **Accident Rates** Other: 0 0 0 \* MVMT PDO: Unknown: 0.42 \* 0 0 0 \*\* 100 MVMT 0.09 \* INJ: Total: 22 Total: 22 Total: 0.00 \*\* 0.51 FAT: Total:

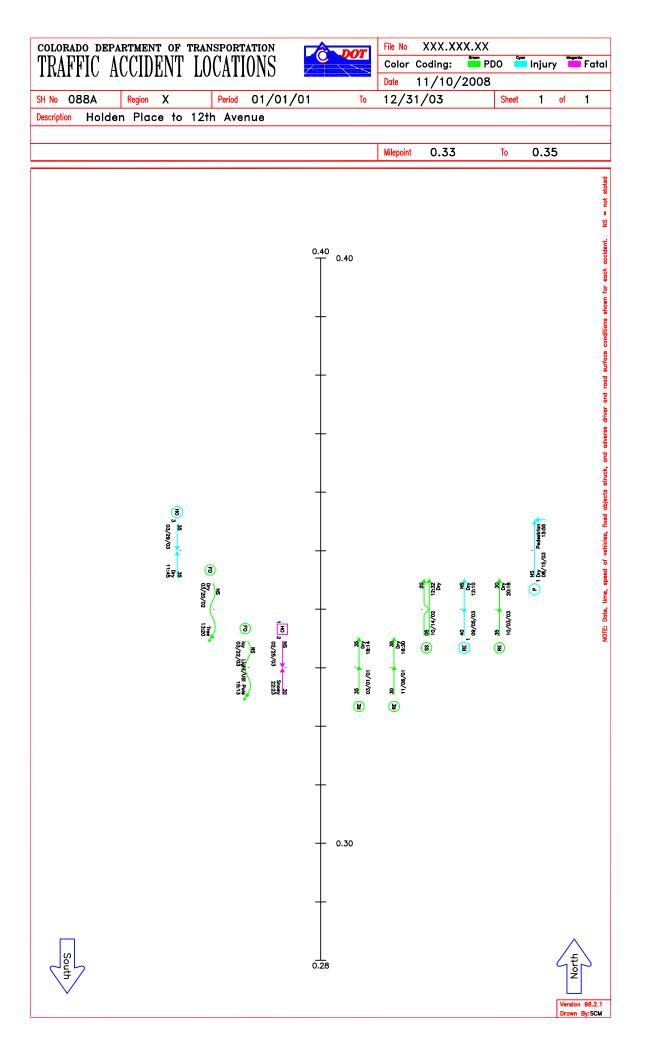


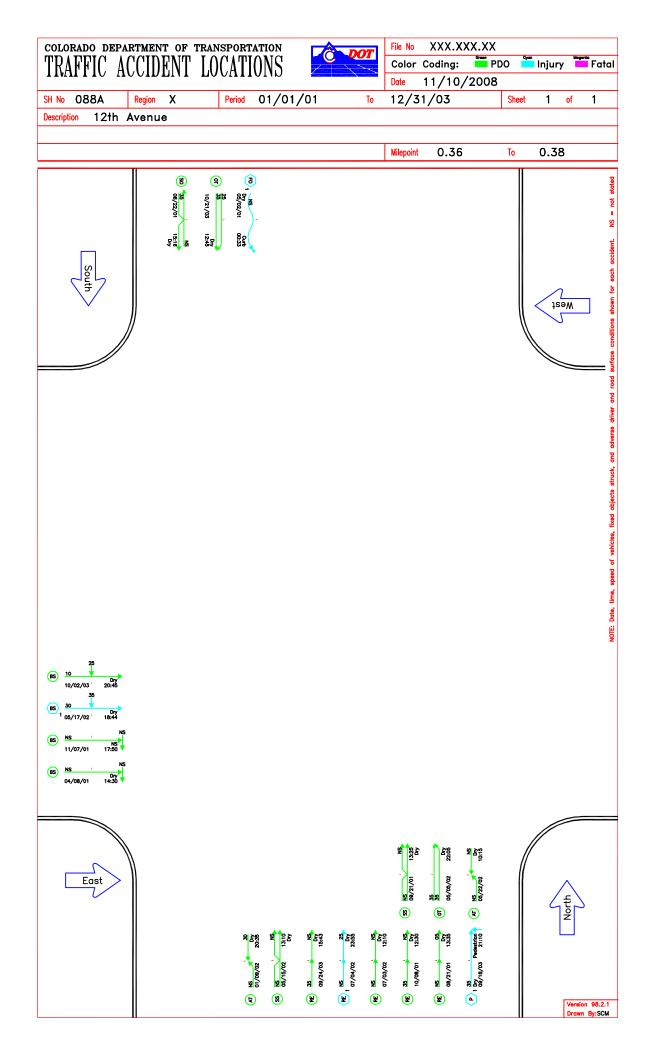
State Highway 88 (Federal Boulevard) Milepost 0.30 to 1.12 Safety Assessment Report

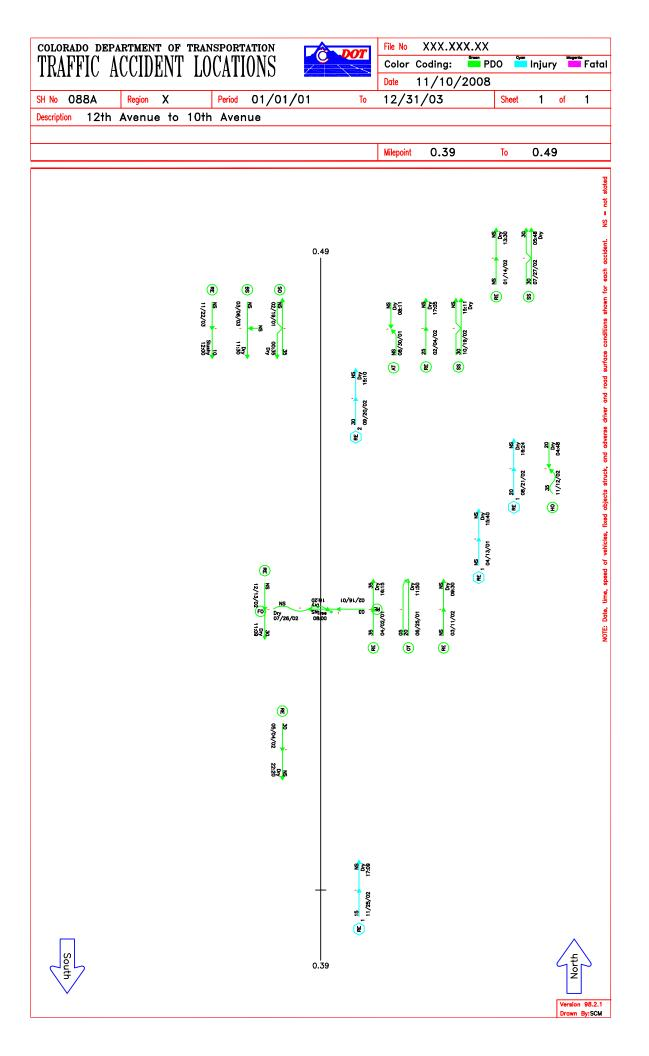
# APPENDIX C CDOT THREE-YEAR ACCIDENT DIAGRAMS

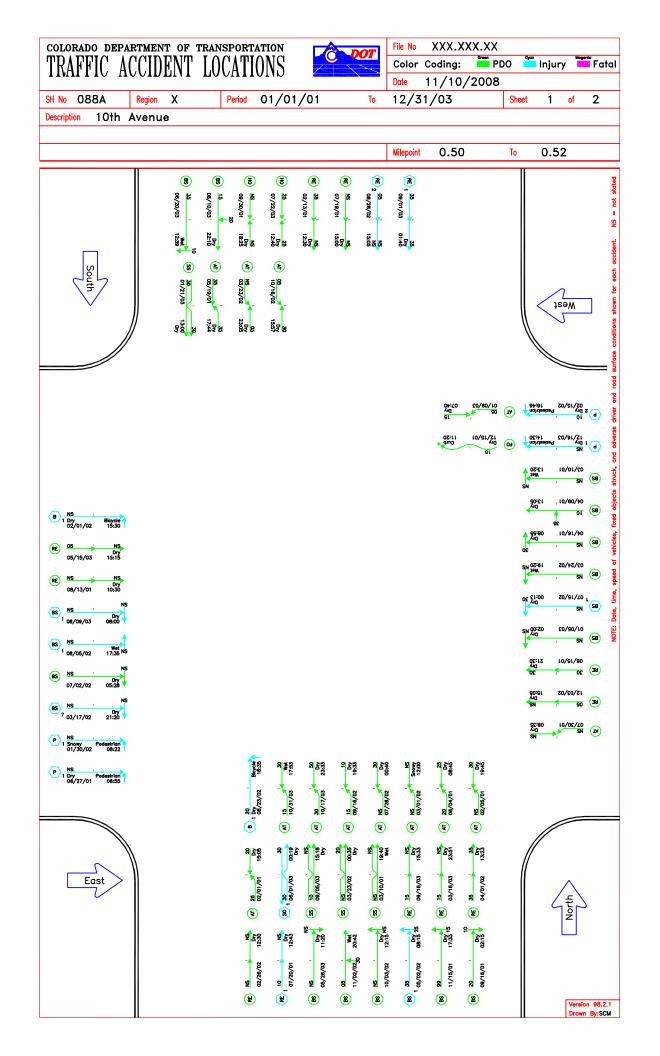
FELSBURG HOLT & ULLEVIG Appendix C

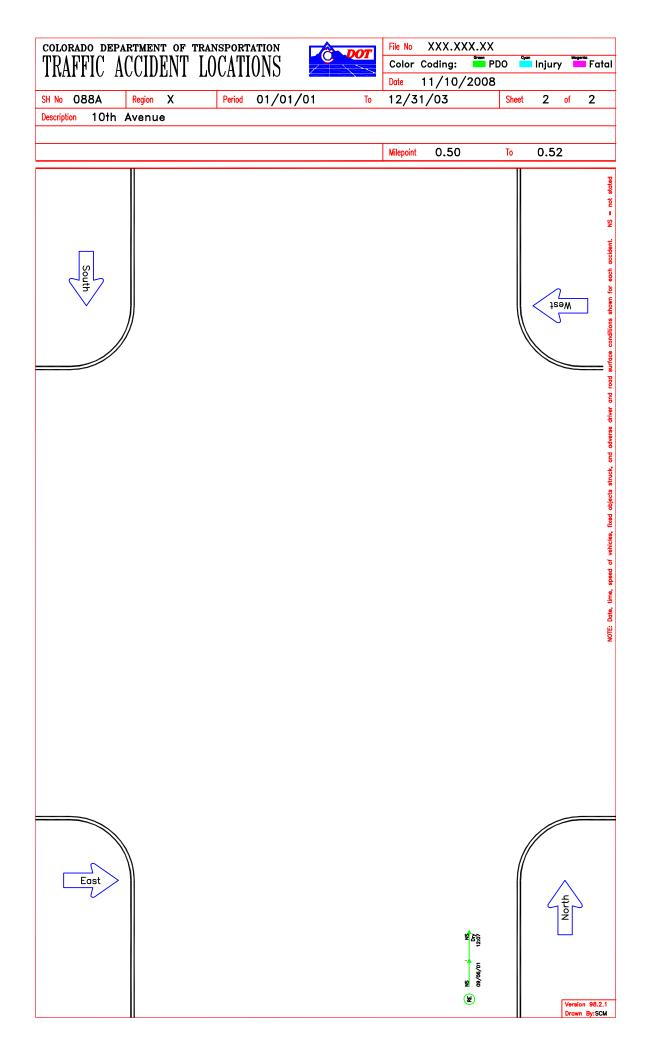


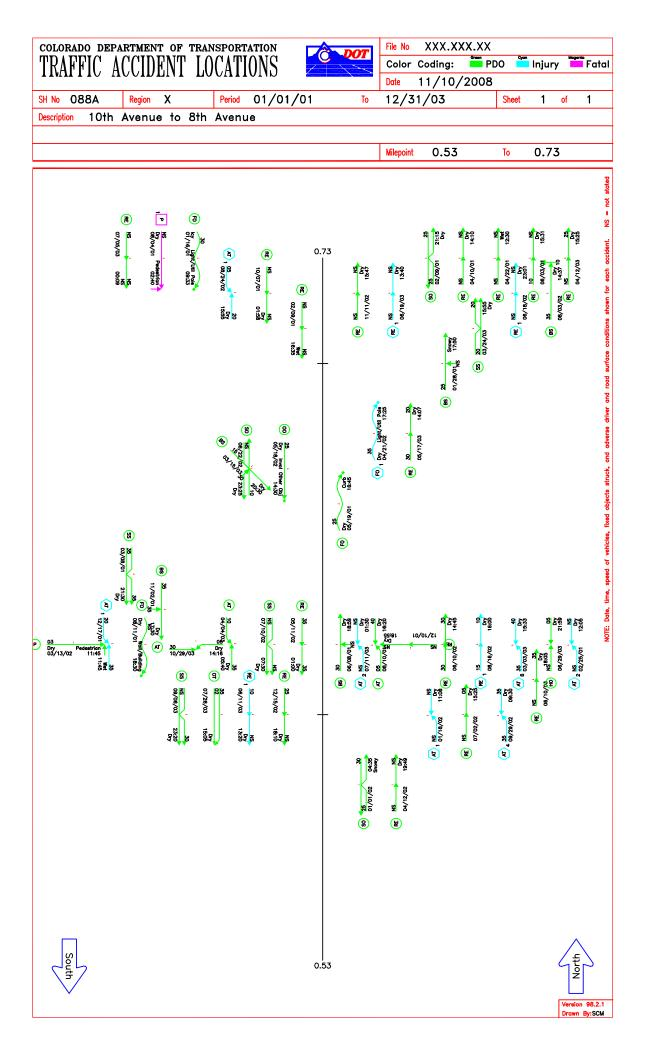


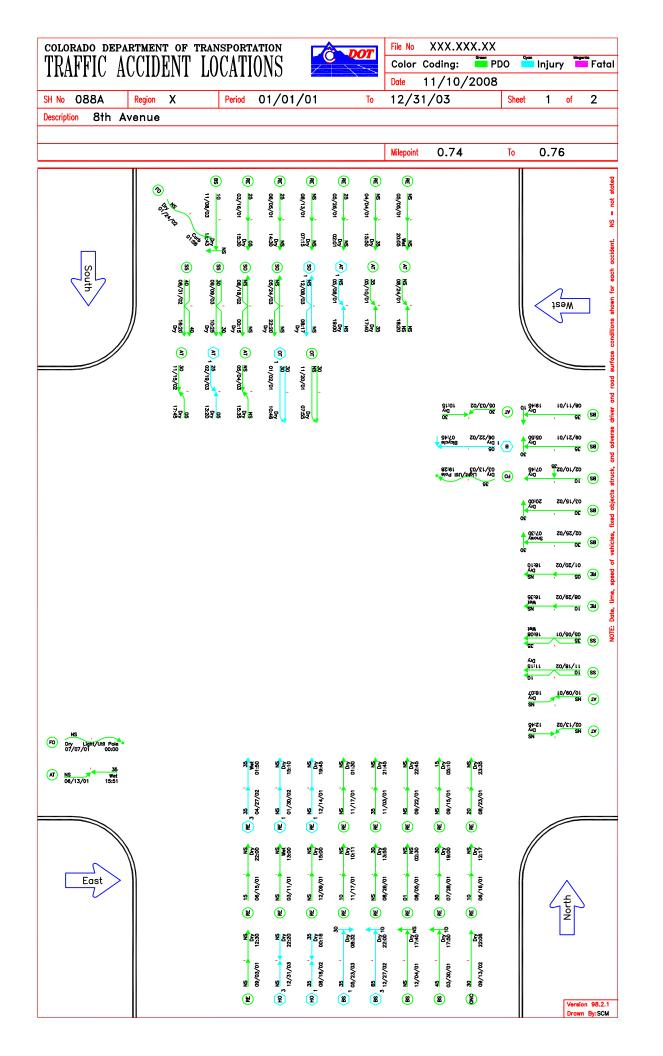


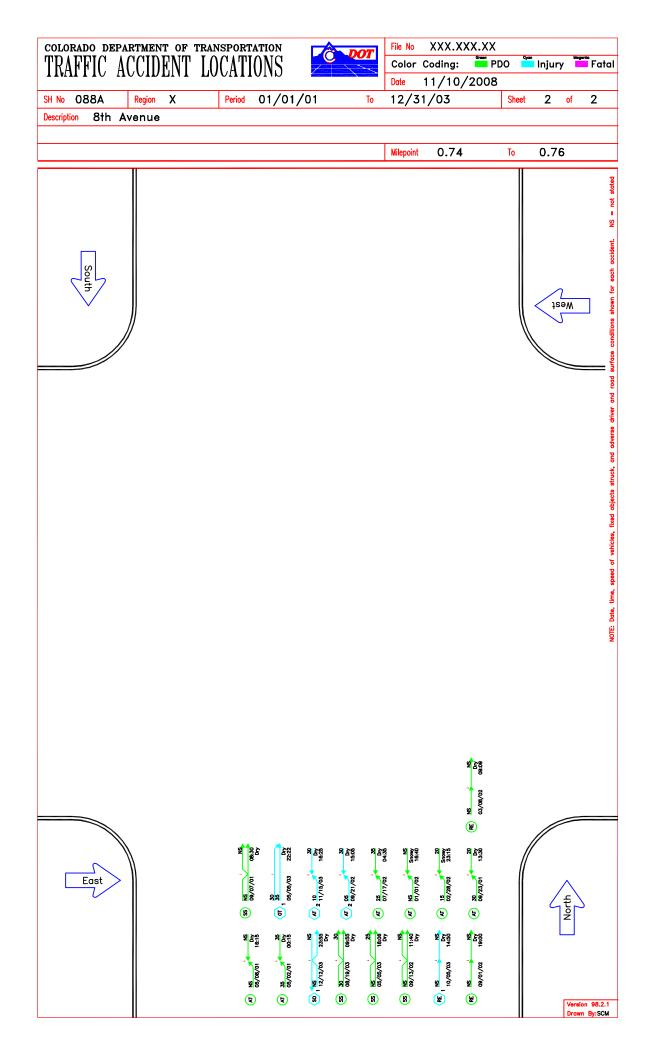


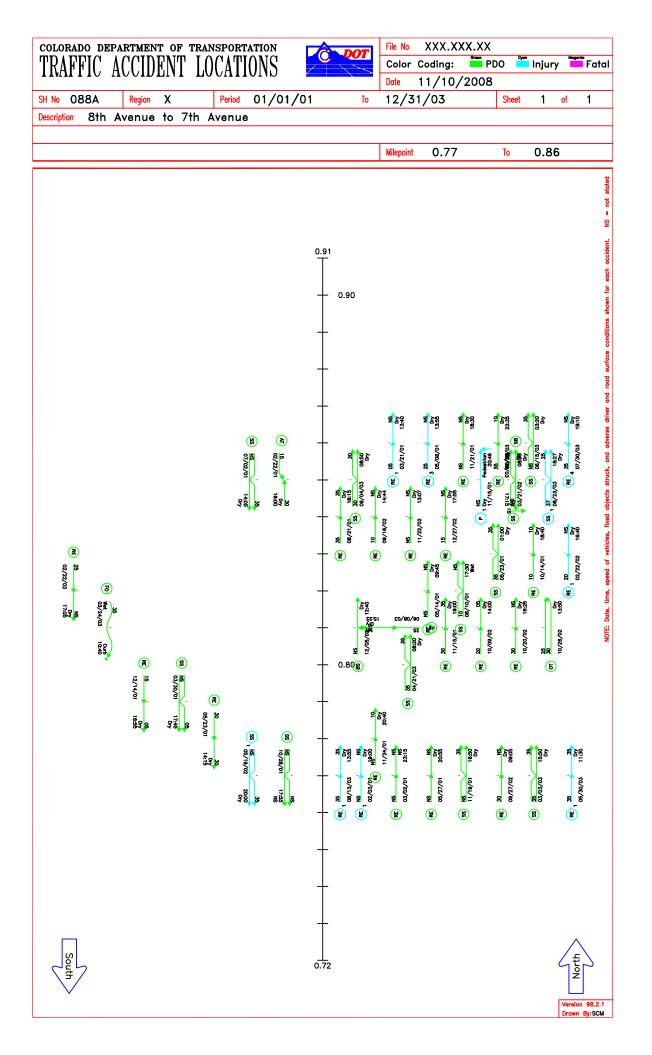


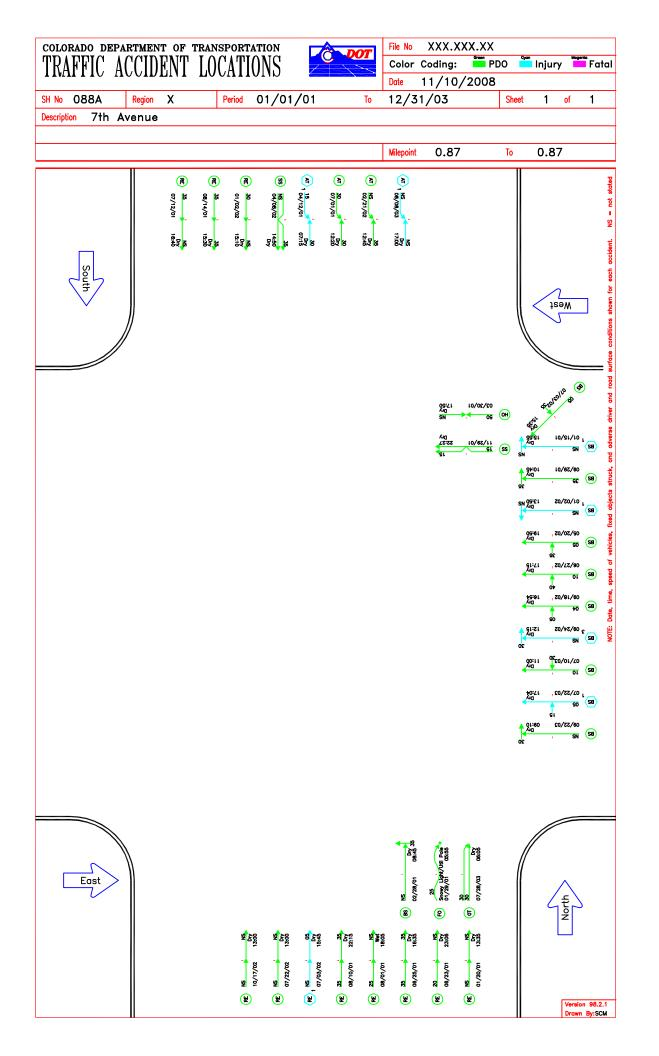





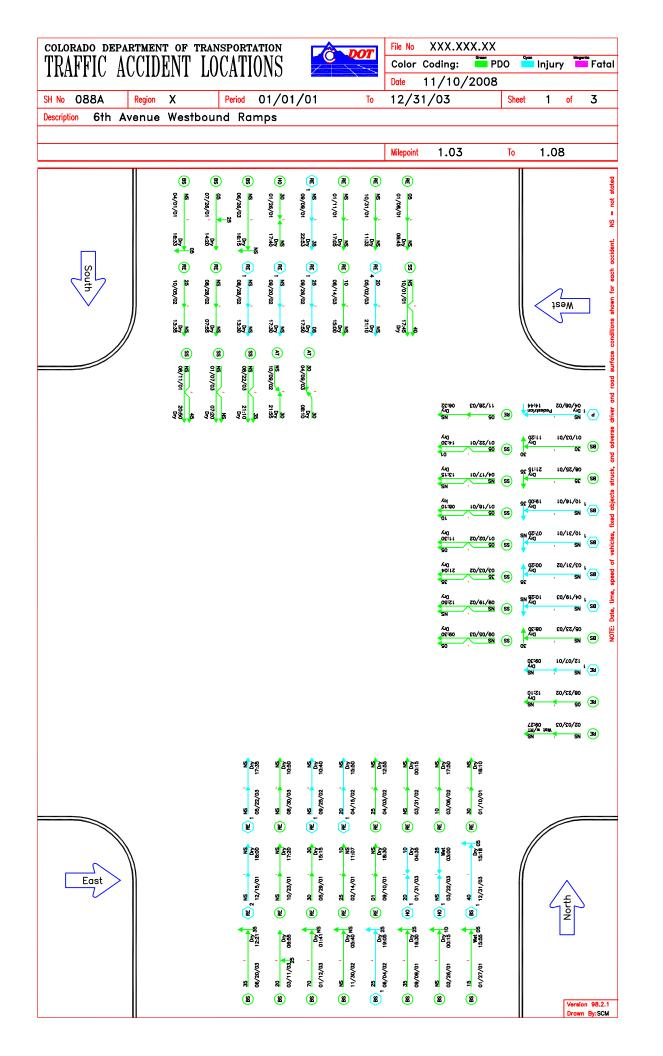


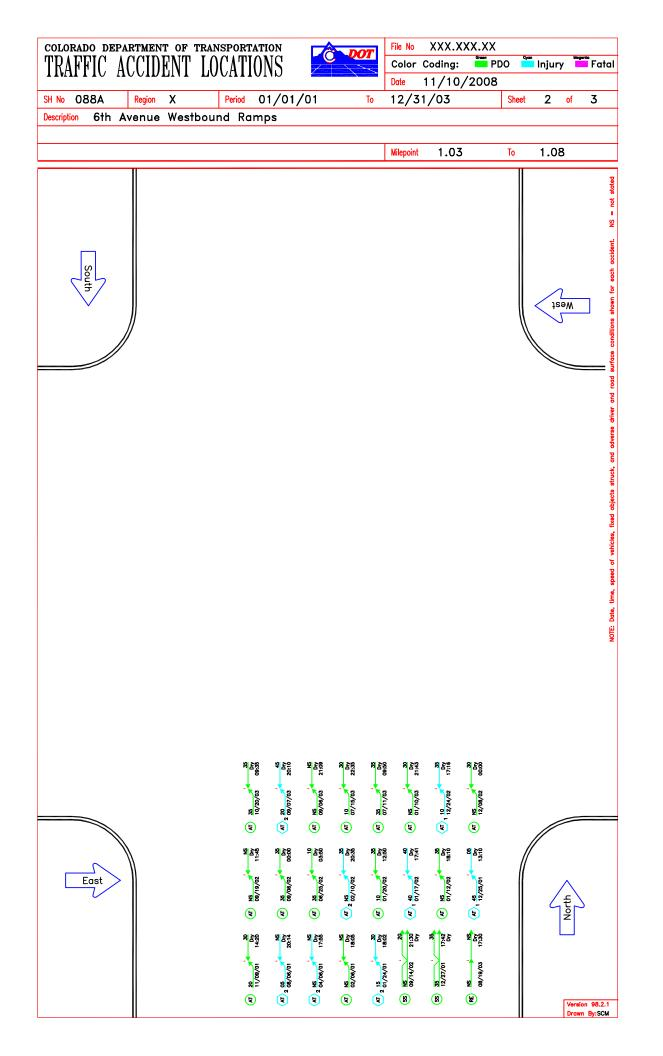


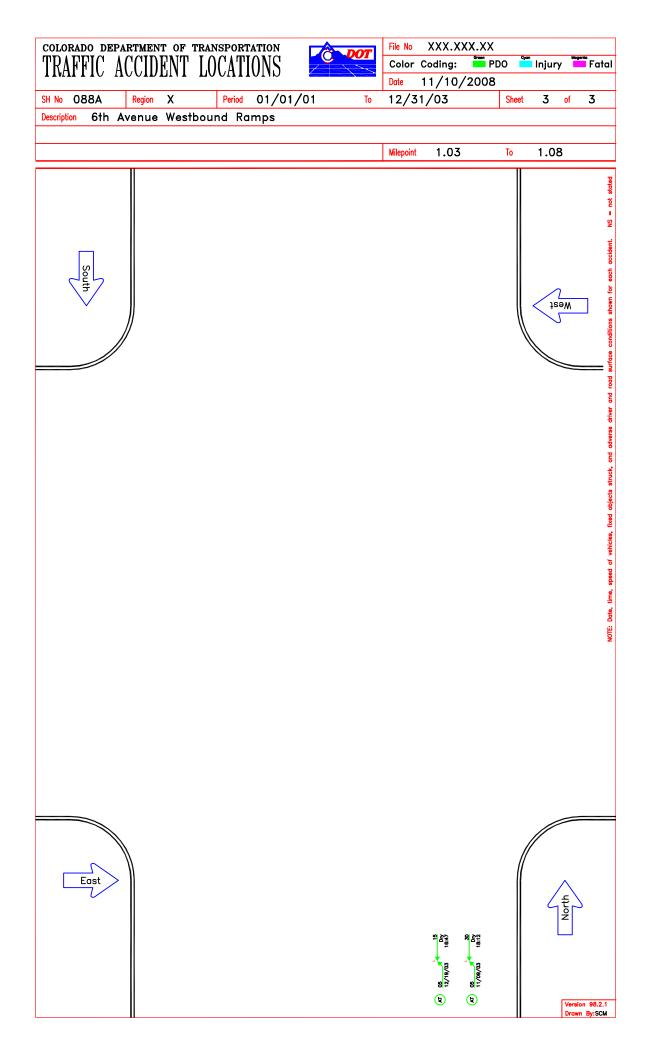


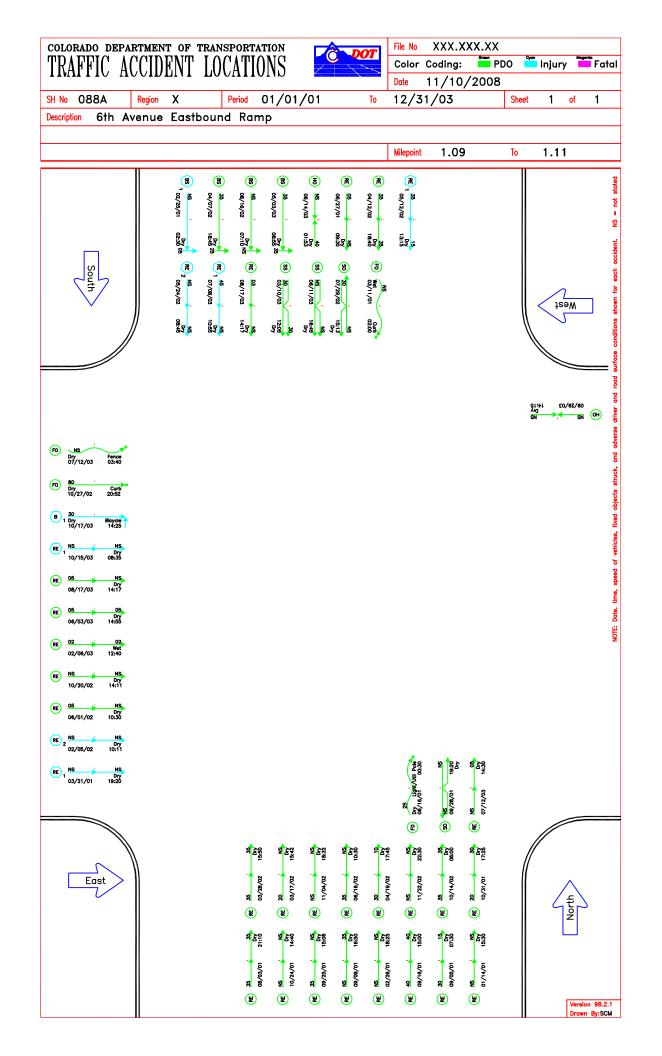


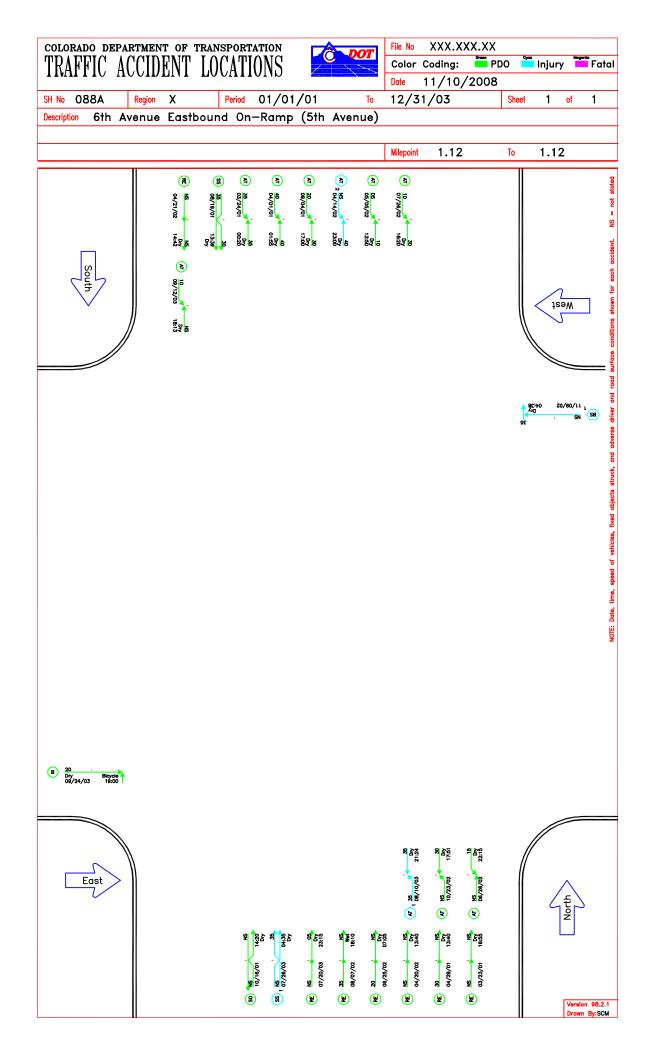














State Highway 88 (Federal Boulevard) Milepost 0.30 to 1.12 Safety Assessment Report

# APPENDIX D CDOT THREE-YEAR ACCIDENT LISTINGS

FELSBURG HOLT & ULLEVIG Appendix D

hwy	mp	date	time	SeV	serial	location	road desc	vehicles	contour	condition	lighting	weather	limit	event_1
088A	0.17				056530		INTERSECTION RELATED			DRY	DAYLIGHT	NONE	35	REAR-END
088A	0.17						INTERSECTION RELATED			DRY	DAYLIGHT	NONE	UK	REAR-END
088A		11/27/2001					NON-INTERSECTION URBAN		STRAIGHT ON-GRADE		DAYLIGHT	NONE	35	REAR-END
088A		12/12/2001					AT DRIVEWAY ACCESS		STRAIGHT ON-GRADE		DARK-LIGHTED	NONE	35	BROADSIDE
088A	0.19						NON-INTERSECTION URBAN				DAYLIGHT	NONE	35	BROADSIDE
088A	0.19						NON-INTERSECTION URBAN			DRY	DARK-LIGHTED	NONE	35	REAR-END
088A	0.19						AT DRIVEWAY ACCESS			ICY	DARK-LIGHTED		30	REAR-END
088A	0.19						NON-INTERSECTION URBAN			DRY		NONE	35	REAR-END
088A	0.19						INTERSECTION RELATED			DRY	DAYLIGHT	NONE	35	REAR-END
088A	0.19						AT DRIVEWAY ACCESS			DRY	DAYLIGHT	NONE	35	APPROACH TURN
088A	0.13						NON-INTERSECTION URBAN			DRY	DAYLIGHT	NONE	30	SIDESWIPE SAME DIRECTION
088A	0.24						NON-INTERSECTION URBAN			DRY	DAYLIGHT	NONE	35	REAR-END
088A	0.25						NON-INTERSECTION URBAN		STRAIGHT ON-GRADE		DAYLIGHT		35	SIDESWIPE SAME DIRECTION
088A	0.26						NON-INTERSECTION URBAN				DAWN OR DUSK	SNOW/SLEET/HAIL		BRIDGE RAIL
088A	0.28	3/1/2001					NON-INTERSECTION URBAN		STRAIGHT ON-GRADE		DARK-LIGHTED	NONE	35	REAR-END
088A	0.28	8/2/2001					NON-INTERSECTION URBAN			DRY	DAYLIGHT	NONE	35	REAR-END
088A	0.28	5/4/2003				ON	NON-INTERSECTION URBAN			DRY	DAWN OR DUSK	NONE	35	REAR-END
088A	0.28						NON-INTERSECTION URBAN			DRY	DARK-LIGHTED	NONE	35	BRIDGE ABUTMENT
088A	0.29	1/5/2001					INTERSECTION RELATED		STRAIGHT ON-GRADE	DRY	DAYLIGHT	NONE	35	REAR-END
088A	0.29	11/13/2002					AT DRIVEWAY ACCESS		STRAIGHT ON-GRADE		DAYLIGHT	NONE	UK	OVERTAKING TURN
088A	0.3	4/9/2002	0755	INJ	020379		AT INTERSECTION			DRY	DAYLIGHT	NONE	35	REAR-END
088A	0.3						NON-INTERSECTION URBAN			DRY	DARK-LIGHTED	NONE	35	REAR-END
088A	0.3						NON-INTERSECTION URBAN			DRY	DARK-LIGHTED	NONE	35	SIDESWIPE OPPOSITE DIRECTION
088A	0.31						AT INTERSECTION	2	STRAIGHT ON-LEVEL		DAYLIGHT	NONE	35	BROADSIDE
088A	0.31	2/26/2001	1330	PDO	018647	ON	AT INTERSECTION	2	STRAIGHT ON-LEVEL	DRY	DAYLIGHT	NONE	35	BROADSIDE
088A	0.31	6/5/2001				ON	AT INTERSECTION	2	STRAIGHT ON-GRADE	DRY	DAYLIGHT	NONE	35	BROADSIDE
088A	0.31	9/3/2003					AT INTERSECTION		STRAIGHT ON-GRADE		DAYLIGHT		UK	BROADSIDE
088A	0.31	9/17/2003					AT INTERSECTION			DRY	DAYLIGHT	NONE	35	BROADSIDE
088A	0.31	1/5/2001					NON-INTERSECTION URBAN			DRY	DAYLIGHT	NONE	30	REAR-END
088A	0.31	4/6/2001	1317	PDO	095043	ON	AT INTERSECTION	2	HILLCREST	DRY	DAYLIGHT	NONE	30	REAR-END
088A	0.31						AT INTERSECTION			DRY	DARK-LIGHTED	NONE	35	REAR-END
088A	0.31	8/19/2002					AT INTERSECTION			DRY	DAYLIGHT	NONE	25	REAR-END
088A	0.31	4/10/2003					AT INTERSECTION			DRY	DAYLIGHT	NONE	35	REAR-END
088A		4/23/2003					AT INTERSECTION			WET	DAYLIGHT	RAIN	35	REAR-END
088A		10/27/2001					AT INTERSECTION				DARK-LIGHTED	NONE	UK	SIDESWIPE SAME DIRECTION
A880	0.31	5/25/2002					NON-INTERSECTION URBAN			DRY	DAYLIGHT	NONE	UK	SIDESWIPE SAME DIRECTION
088A	0.31	7/11/2001					AT INTERSECTION			DRY	DAYLIGHT	NONE	35	APPROACH TURN
088A	0.31	3/18/2002				ON	AT INTERSECTION		STRAIGHT ON-GRADE		DAYLIGHT	NONE	35	APPROACH TURN
088A	0.31						AT INTERSECTION			DRY	DAYLIGHT	NONE	UK	
088A	0.32						AT INTERSECTION			DRY	DARK-LIGHTED	NONE	35	REAR-END
088A	0.32						NON-INTERSECTION URBAN		STRAIGHT ON-GRADE		DAYLIGHT	NONE	35	REAR-END
088A	0.32						NON-INTERSECTION URBAN		STRAIGHT ON-LEVEL		DARK-LIGHTED	NONE	35	SIDESWIPE SAME DIRECTION
088A	0.33						NON-INTERSECTION URBAN			SNOWY	DARK-LIGHTED		35	HEAD-ON
088A	0.33	3/1/2001					NON-INTERSECTION URBAN		STRAIGHT ON-GRADE		DARK-LIGHTED	NONE	25	REAR-END
088A	0.33						NON-INTERSECTION URBAN				DAWN OR DUSK	NONE	35	REAR-END
088A	0.33						NON-INTERSECTION URBAN			ICY	DAYLIGHT	NONE	35	LIGHT/UTILITY POLE
088A	0.34						NON-INTERSECTION URBAN		STRAIGHT ON-GRADE		DAYLIGHT	NONE	35	REAR-END
088A	0.34						INTERSECTION RELATED			DRY	DARK-LIGHTED	NONE	35	REAR-END
088A		10/14/2002					NON-INTERSECTION URBAN				DAYLIGHT	NONE	30	SIDESWIPE SAME DIRECTION
088A	0.34						NON-INTERSECTION URBAN			DRY	DAYLIGHT	NONE	UK	TREE
088A	0.35						NON-INTERSECTION URBAN		STRAIGHT ON-GRADE		DAYLIGHT	NONE	35	PEDESTRIAN (ALL OTHER)
088A	0.35						NON-INTERSECTION URBAN			DRY	DAYLIGHT	NONE	UK	HEAD-ON
088A	0.36 0.37						NON-INTERSECTION URBAN			DRY	DARK-LIGHTED	NONE	UK	PEDESTRIAN (ALL OTHER)
088A 088A	0.37	4/8/2001 11/7/2001					AT INTERSECTION		STRAIGHT ON-GRADE UNKNOWN		DAYLIGHT	NONE UNKNOWN	25 UK	BROADSIDE BROADSIDE
088A 088A	0.37						AT INTERSECTION AT INTERSECTION			DRY	UNKNOWN DAYLIGHT	NONE	30 30	BROADSIDE
088A	0.37	10/2/2003					AT INTERSECTION  AT INTERSECTION			DRY	DAYLIGHT DARK-LIGHTED	NONE	30 25	BROADSIDE
088A	0.37						AT INTERSECTION			DRY	DAYLIGHT	NONE	35	REAR-END
088A	0.37	7/3/2002					AT INTERSECTION				DAYLIGHT	NONE	UK	
088A	0.37						AT INTERSECTION			DRY	DARK-LIGHTED	NONE	35	REAR-END
088A	0.37						AT INTERSECTION		STRAIGHT ON-GRADE		DAYLIGHT	NONE	UK	SIDESWIPE SAME DIRECTION
088A	0.37						AT INTERSECTION		STRAIGHT ON-LEVEL		DAYLIGHT	NONE	UK	SIDESWIPE SAME DIRECTION
088A	0.37	1/9/2002					AT INTERSECTION			DRY		NONE	35	APPROACH TURN
088A	0.37	5/22/2002					AT INTERSECTION			DRY	DAYLIGHT	NONE	35	APPROACH TURN
088A	0.37	5/5/2002					NON-INTERSECTION URBAN				DARK-LIGHTED	NONE		OVERTAKING TURN
088A	0.37	10/21/2003	1245	PDO	101262	ON	AT INTERSECTION				DAYLIGHT	NONE	35	OVERTAKING TURN
088A							AT INTERSECTION		STRAIGHT ON-LEVEL		DARK-LIGHTED			CURB
088A	0.38	10/8/2001	1230	INJ	110125	ON	INTERSECTION RELATED		STRAIGHT ON-LEVEL		DAYLIGHT		35	REAR-END
088A	0.38	9/24/2003	1543	PDO	094306	ON	INTERSECTION RELATED		STRAIGHT ON-LEVEL		DAYLIGHT			REAR-END
088A	0.38	6/22/2001	1516	PDO	065486	ON	NON-INTERSECTION URBAN		STRAIGHT ON-LEVEL	DRY	DAYLIGHT			SIDESWIPE OPPOSITE DIRECTION
088A	0.4	11/25/2002	1709	INJ	127991	ON	NON-INTERSECTION URBAN	2	STRAIGHT ON-LEVEL	DRY			35	REAR-END
088A		5/4/2002				ON	NON-INTERSECTION URBAN	2	STRAIGHT ON-GRADE	DRY	DARK-LIGHTED	NONE		REAR-END
088A		2/16/2001	1620	PDO	013981	ON	AT INTERSECTION	2	STRAIGHT ON-LEVEL	DRY	DAYLIGHT			REAR-END
088A	0.44	4/2/2001	1615	PDO	028829	ON	AT INTERSECTION	2	STRAIGHT ON-LEVEL	DRY	DAYLIGHT	NONE	30	REAR-END
088A		3/11/2002					AT INTERSECTION		STRAIGHT ON-LEVEL					REAR-END
088A	0.44	12/13/2002	1109	PDO	136693	ON	AT INTERSECTION		STRAIGHT ON-LEVEL		DAYLIGHT			REAR-END
088A	0.44	6/25/2001	1150	PDO	065811	ON	AT INTERSECTION		STRAIGHT ON-LEVEL	DRY	DAYLIGHT	NONE		OVERTAKING TURN
A880	0.44	7/26/2002	0800	PDO	081435	OFF RIGHT	AT INTERSECTION		STRAIGHT ON-GRADE		DAYLIGHT	NONE		TREE
088A		4/13/2001					INTERSECTION RELATED		STRAIGHT ON-GRADE		DAYLIGHT	NONE		REAR-END
A880	0.46	11/12/2002	0448	PDO	122968	OFF LEFT	NON-INTERSECTION URBAN	2	STRAIGHT ON-LEVEL	DRY	DARK-LIGHTED	NONE	35	HEAD-ON
_			_											

hwy	mp date time sev event_2	event_3	mhe	dir 1 vehicle 1	driver 1	factor 1	speed_1
088A	0.17 6/2/2001 1245 INJ			N PASS CAR/VAN	NO IMPAIRMENT		45
088A	0.17 8/25/2001 1710 PDO			N PASS CAR/VAN	NO IMPAIRMENT	NONE APPARENT	35
088A	0.17 11/27/2001 0910 PDO		REAR-END	S PASS CAR/VAN	NO IMPAIRMENT	UNKNOWN	UK
088A	0.18 12/12/2001 2245 PDO		BROADSIDE I	E PASS CAR/VAN	NOT OBSERVED	UNKNOWN	UK
088A	0.19 9/22/2002 1215 PDO			N PICKUP TRUCK/UTILITY VAN	NO IMPAIRMENT	NONE APPARENT	25
088A	0.19 5/6/2001 0020 PDO			N PASS CAR/VAN	UNKNOWN	UNKNOWN	25
088A	0.19 2/14/2002 2115 PDO			S PASS CAR/VAN	NOT OBSERVED	DRIVER INEXPERIENCE	35
088A	0.19 4/6/2003 2300 PDO		REAR-END S	S PASS CAR/VAN	NOT OBSERVED	NONE APPARENT	04
088A	0.19 9/16/2003 1610 INJ		REAR-END I	N PICKUP TRUCK/UTILITY VAN	NO IMPAIRMENT	NONE APPARENT	35
088A	0.19 9/27/2003 1739 PDO		APPROACH TURN	N PASS CAR/VAN	NOT OBSERVED	UNKNOWN	UK
		LIEAD ON			NOT OBSERVED		
088A	0.2 5/22/2001 1620 FAT OVERTURNING	HEAD-ON		N HIT & RUN - UNKNOWN		DRIVER PREOCCUPIED	35
088A	0.24 9/12/2001 1250 PDO			N PASS CAR/VAN	NO IMPAIRMENT	NONE APPARENT	35
088A	0.25 1/29/2001 0805 PDO		SIDESWIPE SAME DIRECTION	S PASS CAR/VAN	NO IMPAIRMENT	DRIVER PREOCCUPIED	35
088A	0.26 11/1/2002 0550 PDO			N PASS CAR/VAN	NOT OBSERVED	NONE APPARENT	35
088A	0.28 3/1/2001 1810 PDO			N PASS CAR/VAN	NO IMPAIRMENT	NONE APPARENT	UK
088A	0.28 8/2/2001 1340 PDO			N PASS CAR/VAN	NO IMPAIRMENT	NONE APPARENT	30
088A	0.28 5/4/2003 1923 PDO			S TRUCK GVW <= 10K LBS	NO IMPAIRMENT	DRIVER PREOCCUPIED	05
088A	0.28 4/6/2003 2250 PDO		BRIDGE ABUTMENT	S PASS CAR/VAN	ALCOHOL	NONE APPARENT	UK
A880	0.29 1/5/2001 1416 PDO		REAR-END :	S PASS CAR/VAN	NO IMPAIRMENT	DRIVER INEXPERIENCE	UK
088A	0.29   11/13/2002   1315   INJ   CURB		OVERTAKING TURN	S PASS CAR/VAN	NO IMPAIRMENT		UK
088A	0.3 4/9/2002 0755 INJ		REAR-END S	S PASS CAR/VAN	NO IMPAIRMENT	NONE APPARENT	UK
088A	0.3 9/25/2003 1935 PDO		REAR-END I	N PASS CAR/VAN	UNKNOWN	UNKNOWN	UK
A880	0.3 9/21/2001 0545 INJ		SIDESWIPE OPPOSITE DIRECTION I	N HIT & RUN - UNKNOWN	NOT OBSERVED	UNKNOWN	UK
088A	0.31 1/18/2001 1423 PDO		BROADSIDE	S PICKUP TRUCK/UTILITY VAN	NO IMPAIRMENT	NONE APPARENT	15
088A	0.31 2/26/2001 1330 PDO			W PASS CAR/VAN	NO IMPAIRMENT	UNKNOWN	UK
088A	0.31 6/5/2001 1645 PDO			N PASS CAR/VAN	NO IMPAIRMENT	NONE APPARENT	UK
088A	0.31 9/3/2003 0640 PDO			N PASS CAR/VAN	NO IMPAIRMENT	UNKNOWN	UK
088A	0.31 9/17/2003 1105 INJ			N PASS CAR/VAN	NOT OBSERVED	NONE APPARENT	UK
088A	0.31 1/5/2001 1530 PDO			N HIT & RUN - UNKNOWN	NOT OBSERVED	NONE APPARENT	00
088A	0.31 4/6/2001 1317 PDO	1	REAR-END I	N PASS CAR/VAN	NO IMPAIRMENT		UK
088A	0.31 7/18/2001 1317 PDO	1	REAR-END S	S HIT & RUN - UNKNOWN	UNKNOWN	UNKNOWN	UK
088A	0.31 8/19/2002 0728 PDO		REAR-END S	S PASS CAR/VAN	NO IMPAIRMENT	NONE APPARENT	35
088A	0.31 4/10/2003 0755 PDO		REAR-END S	S PASS CAR/VAN	NO IMPAIRMENT	DRIVER PREOCCUPIED	20
088A	0.31 4/3/2003 1905 PDO			N PASS CAR/VAN	UNKNOWN	NONE APPARENT	UK
				S HIT & RUN - UNKNOWN	UNKNOWN	NONE APPARENT	UK
088A	0.31 10/27/2001 1855 PDO						
088A	0.31 5/25/2002 1805 PDO			S HIT & RUN - UNKNOWN	NOT OBSERVED	UNKNOWN	UK
088A	0.31 7/11/2001 1140 INJ		APPROACH TURN	N PASS CAR/VAN	NO IMPAIRMENT		30
088A	0.31 3/18/2002 1508 INJ			S PICKUP TRUCK/UTILITY VAN	NO IMPAIRMENT	DRIVER PREOCCUPIED	UK
088A	0.31 4/27/2002 1345 INJ		APPROACH TURN	S PASS CAR/VAN	ALCOHOL	NONE APPARENT	35
088A	0.32 3/30/2002 2318 PDO			N PASS CAR/VAN	ALCOHOL	NONE APPARENT	00
088A	0.32 4/2/2003 0755 PDO			N PASS CAR/VAN	NOT OBSERVED	DRIVER PREOCCUPIED	30
088A	0.32 5/3/2002 2040 PDO		SIDESWIPE SAME DIRECTION	S PASS CAR/VAN	UNKNOWN	UNKNOWN	20
088A	0.33 2/25/2003 2223 FAT		HEAD-ON S	S PASS CAR/VAN	ALCOHOL	DRIVER INEXPERIENCE	UK
088A	0.33 3/1/2001 1814 PDO		REAR-END I	N PASS CAR/VAN	NO IMPAIRMENT	NONE APPARENT	35
088A	0.33 11/6/2001 1630 PDO		REAR-END I	N PASS CAR/VAN	NOT OBSERVED	NONE APPARENT	30
A880	0.33 3/22/2003 1513 PDO		LIGHT/UTILITY POLE	S PICKUP TRUCK/UTILITY VAN	ALCOHOL	NONE APPARENT	UK
A880	0.34 9/5/2003 1210 INJ		REAR-END I	N PASS CAR/VAN	NO IMPAIRMENT	DRIVER PREOCCUPIED	40
088A	0.34 10/3/2003 2018 PDO		REAR-END I	N PASS CAR/VAN	ALCOHOL	DRIVER PREOCCUPIED	35
088A	0.34 10/14/2002 1232 PDO			N PICKUP TRUCK/UTILITY VAN	NO IMPAIRMENT	DRIVER PREOCCUPIED	05
088A	0.34 3/20/2002 1320 PDO		TREE	S PASS CAR/VAN	UNKNOWN	UNKNOWN	UK
088A	0.35 8/15/2003 1555 INJ		PEDESTRIAN (ALL OTHER)	N PICKUP TRUCK/UTILITY VAN	NOT OBSERVED	UNKNOWN	UK
088A	0.35 3/29/2003 1145 INJ			S PICKUP TRUCK/UTILITY VAN	NO IMPAIRMENT	DRIVER PREOCCUPIED	35
088A	0.36 9/18/2003 2110 INJ	1		N HIT & RUN - UNKNOWN	UNKNOWN	UNKNOWN	35
088A	0.37 4/8/2001 1430 PDO		BROADSIDE I	E PASS CAR/VAN	NO IMPAIRMENT	DRIVER PREOCCUPIED	UK
088A	0.37 11/7/2001 1750 PDO		BROADSIDE I	E HIT & RUN - UNKNOWN	UNKNOWN	UNKNOWN	UK
088A	0.37 5/17/2001 1730 FDO		BROADSIDE I	E PASS CAR/VAN	UNKNOWN	UNKNOWN	30
088A	0.37   3/17/2002   1844   1133   0.37   10/2/2003   2045   PDO		BROADSIDE I	E PASS CAR/VAN	ALCOHOL	NONE APPARENT	10
088A	0.37 8/21/2001 1335 INJ			N PASS CAR/VAN	UNKNOWN	NONE APPARENT	UK
088A	0.37 7/3/2002 1210 PDO			N PICKUP TRUCK/UTILITY VAN	NO IMPAIRMENT	NONE APPARENT	UK
088A	0.37 7/4/2002 1210 PDO 0.37 7/4/2002 2355 INJ			N PASS CAR/VAN	NO IMPAIRMENT		UK
088A	0.37				UNKNOWN	UNKNOWN	UK
A880	0.37 5/15/2002 1310 PDO				UNKNOWN	NONE APPARENT	UK
088A	0.37 1/9/2002 2035 PDO			N HIT & RUN - UNKNOWN	NOT OBSERVED	NONE APPARENT	UK
088A	0.37 5/22/2002 1015 PDO			N PICKUP TRUCK/UTILITY VAN		NONE APPARENT	UK
088A	0.37 5/5/2002 2205 PDO			N PICKUP TRUCK/UTILITY VAN		NONE APPARENT	35
088A	0.37 10/21/2003 1245 PDO			S PASS CAR/VAN	NO IMPAIRMENT		25
088A	0.37 5/2/2001 0033 INJ SIGN		CURB	S PASS CAR/VAN	ALCOHOL	NONE APPARENT	UK
088A	0.38 10/8/2001 1230 INJ			N PICKUP TRUCK/UTILITY VAN		NONE APPARENT	35
088A	0.38 9/24/2003 1543 PDO			N PASS CAR/VAN	NO IMPAIRMENT		35
088A	0.38 6/22/2001 1516 PDO			S PASS CAR/VAN	NOT OBSERVED		35
088A	0.4 11/25/2002 1709 INJ			N PICKUP TRUCK/UTILITY VAN	NO IMPAIRMENT		15
088A	0.42 5/4/2002 2220 PDO		REAR-END S	S PASS CAR/VAN	ALCOHOL	NONE APPARENT	30
088A	0.44 2/16/2001 1620 PDO			W PICKUP TRUCK/UTILITY VAN	NO IMPAIRMENT		03
088A	0.44 4/2/2001 1615 PDO			N PASS CAR/VAN	NO IMPAIRMENT		35
088A	0.44 3/11/2002 0930 PDO			N PASS CAR/VAN	NO IMPAIRMENT		00
088A	0.44 12/13/2002 1109 PDO			S PASS CAR/VAN	NOT OBSERVED	UNKNOWN	UK
088A	0.44 6/25/2001 1150 PDO	1		N HIT & RUN - UNKNOWN	UNKNOWN	UNKNOWN	05
088A	0.44 7/26/2002 0800 PDO		TREE I	E UNKNOWN	UNKNOWN	UNKNOWN	UK
088A	0.45 4/13/2001 1540 INJ			N PASS CAR/VAN	NO IMPAIRMENT	DRIVER UNFAMILIAR W/AREA	UK
088A	0.45 4/13/2001 1340 INS 0.46 11/12/2002 0448 PDO			N PASS CAR/VAN		ASLEEP AT WHEEL	35
JJUA	0.70   17/12/2002   0770   1 00	1	11272 214	I NOO ONIVANI	110 IIVII AIIXIVIEIVI	MOLLET AT WHILLE	55

								T	1
hwy	mp	date	time		veh_move_1		vehicle_2		vehicle_3
088A	0.17				GOING STRAIGHT	N	PASS CAR/VAN	N	PASS CAR/VAN
A880	0.17				GOING STRAIGHT GOING STRAIGHT	N	PASS CAR/VAN	+	
088A 088A	0.17				MAKING LEFT TURN	S	PICKUP TRUCK/UTILITY VAN UNKNOWN	+	
088A	0.18				MAKING LEFT TURN	N	PICKUP TRUCK/UTILITY VAN	+	
088A	0.19				GOING STRAIGHT	N	PICKUP TRUCK/UTILITY VAN	+	
088A	0.19				GOING STRAIGHT	S	PASS CAR/VAN	+	
088A	0.19				SLOWING	S	PASS CAR/VAN	+	
088A	0.19				GOING STRAIGHT	N	PASS CAR/VAN	+	
088A	0.19				MAKING LEFT TURN	S	PASS CAR/VAN	+	
088A	0.2				CHANGING LANES	N	PICKUP TRUCK/UTILITY VAN	S	PASS CAR/VAN
088A	0.24				GOING STRAIGHT	N	PICKUP TRUCK/UTILITY VAN		
A880	0.25	1/29/2001	0805	PDO	GOING STRAIGHT	S	PICKUP TRUCK/UTILITY VAN	N	PASS CAR/VAN
A880	0.26	11/1/2002	0550	PDO	GOING STRAIGHT	1			
088A	0.28				GOING STRAIGHT	N	PASS CAR/VAN		
A880	0.28				GOING STRAIGHT	N	PASS CAR/VAN		
088A	0.28				BACKING	N	MOTORCYCLE		
088A	0.28				GOING STRAIGHT				
088A	0.29				GOING STRAIGHT	S	PICKUP TRUCK/UTILITY VAN W/TRL		
088A	0.29				MAKING RIGHT TURN	S	PASS CAR/VAN		
088A	0.3				GOING STRAIGHT	S	TRUCK GVW > 10K/BUSSES > 15 PEOPLE	<b>↓</b>	
088A	0.3				BACKING	N	PASS CAR/VAN	4	
088A	0.3	9/21/2001			GOING STRAIGHT	S W	PASS CAR/VAN	+	
088A	0.31				GOING STRAIGHT MAKING RIGHT TURN		PASS CAR/VAN PASS CAR/VAN	+	
088A 088A	0.31				GOING STRAIGHT	N W	PASS CAR/VAN PASS CAR/VAN	+	
088A	0.31				GOING STRAIGHT	W	PASS CAR/VAN	+	
088A	0.31				MAKING RIGHT TURN	W	PASS CAR/VAN	+	
088A	0.31				STOPPED IN TRAFFIC	N	PASS CAR/VAN	+	
088A	0.31				GOING STRAIGHT	N	PASS CAR/VAN	+	
088A	0.31				GOING STRAIGHT	S	PASS CAR/VAN	+	
088A	0.31				GOING STRAIGHT	S	TRUCK GVW > 10K/BUSSES > 15 PEOPLE	<del>+</del>	
088A	0.31				GOING STRAIGHT	S	OTHER - SEE REPORT	+	
088A	0.31				GOING STRAIGHT	Ň	PASS CAR/VAN	N	PASS CAR/VAN
088A	0.31				GOING STRAIGHT	S	PICKUP TRUCK/UTILITY VAN		
088A	0.31	5/25/2002	1805	PDO	WEAVING	S	PASS CAR/VAN		
088A	0.31	7/11/2001	1140	INJ	GOING STRAIGHT	S	PASS CAR/VAN	UK	UNKNOWN
088A	0.31				MAKING LEFT TURN	N	PICKUP TRUCK/UTILITY VAN		
A880	0.31				MAKING LEFT TURN	N	PASS CAR/VAN		
088A	0.32				STOPPED IN TRAFFIC	N	PASS CAR/VAN	UK	PASS CAR/VAN
088A	0.32				GOING STRAIGHT	N	PASS CAR/VAN		
088A	0.32				GOING STRAIGHT	S	PASS CAR/VAN	<u> </u>	
088A	0.33					N	PASS CAR/VAN		
088A	0.33				GOING STRAIGHT	N	PASS CAR/VAN		
088A	0.33				GOING STRAIGHT	N	PASS CAR/VAN W/TRL		
088A 088A	0.33				GOING STRAIGHT GOING STRAIGHT	UK N	UNKNOWN PASS CAR/VAN	+	
088A	0.34				GOING STRAIGHT	N	PASS CAR/VAN	+	
088A	0.34	10/3/2003	1232	PDO	CHANGING LANES	N	PASS CAR/VAN	+	
088A	0.34					+13	I AGG CARTVAR	+	
088A	0.34				GOING STRAIGHT	E	+	+	
088A	0.35				ENTERING/LEAVING PARKED POSITION	N	PASS CAR/VAN	+	
088A	0.36				GOING STRAIGHT	<del></del>		+	
088A	0.37				MAKING LEFT TURN	S	PASS CAR/VAN	+	
088A	0.37				MAKING LEFT TURN	S	PASS CAR/VAN	+	
088A	0.37				GOING STRAIGHT	S	PASS CAR/VAN	<b>†</b>	
088A	0.37				MAKING LEFT TURN	S	PICKUP TRUCK/UTILITY VAN	1	
088A	0.37				GOING STRAIGHT	N	PASS CAR/VAN	N	PASS CAR/VAN
088A	0.37	7/3/2002	1210	PDO	GOING STRAIGHT	N	PICKUP TRUCK/UTILITY VAN		
088A	0.37				GOING STRAIGHT	N	PICKUP TRUCK/UTILITY VAN	UK	PASS CAR/VAN
088A	0.37				UNKNOWN	N	PASS CAR/VAN	N	NON-SCHOOL BUS < 15 PEOPLE
088A	0.37				CHANGING LANES	N	PICKUP TRUCK/UTILITY VAN		
088A	0.37				MAKING LEFT TURN	S	PASS CAR/VAN		
088A	0.37				MAKING LEFT TURN	S	PASS CAR/VAN		
088A	0.37				MAKING U-TURN	N	PASS CAR/VAN	1	
088A					MAKING RIGHT TURN	S	PASS CAR/VAN	1	
088A	0.37				MAKING RIGHT TURN	<del> </del>	DAGG GARAGAN	<b>↓</b>	DAGG GARAYAN
A880	0.38		1230	INJ	GOING STRAIGHT	N	PASS CAR/VAN	N	PASS CAR/VAN
088A	0.38				GOING STRAIGHT	N	PASS CAR/VAN	N	PASS CAR/VAN
A880	0.38				GOING STRAIGHT	N	PICKUP TRUCK/UTILITY VAN	4	
088A					GOING STRAIGHT	N	PASS CAR/VAN	₩	
088A	0.42				GOING STRAIGHT	S	PICKUP TRUCK/UTILITY VAN	+	
088A	0.44 0.44				BACKING COING STRAIGHT	W	PASS CAR/VAN	1	
088A 088A	0.44				GOING STRAIGHT STOPPED IN TRAFFIC	N	PICKUP TRUCK/UTILITY VAN PASS CAR/VAN	+	
088A 088A		3/11/2002	1100	PDC PDC	MAKING LEFT TURN	S	PICKUP TRUCK/UTILITY VAN	+	
088A	0.44				BACKING LEFT TURN	N	PASS CAR/VAN	+	
UOOM					UNKNOWN	IN	I AGG GAR/VAIN	+	
	0.44								
088A	0.44					N	PASS CAR/VAN	+	
	0.45	4/13/2001	1540	INJ	GOING STRAIGHT GOING STRAIGHT	N S	PASS CAR/VAN TRUCK GVW > 10K/BUSSES > 15 PEOPLE	<u> </u>	

hwy	mp	date	time	sev	serial	location	road_desc	vehicles	contour	condition	lighting	weather	limit	event_1
088A		8/21/2002					INTERSECTION RELATED			DRY	DAYLIGHT	NONE	35	REAR-END
088A		9/20/2002					INTERSECTION RELATED		STRAIGHT ON-LEVEL		DAYLIGHT	NONE	35	REAR-END
088A	0.48	3/6/2003					AT DRIVEWAY ACCESS		STRAIGHT ON-GRADE		DAYLIGHT	NONE		
A880	0.48						NON-INTERSECTION URBAN		STRAIGHT ON-LEVEL		DAYLIGHT DAYLIGHT	NONE SNOW/SLEET/HAIL	30 35	REAR-END REAR-END
088A 088A		11/22/2003					NON-INTERSECTION URBAN	2		SLUSHY DRY	DAYLIGHT	NONE	35	SIDESWIPE SAME DIRECTION
088A		2/19/2001					NON-INTERSECTION URBAN		STRAIGHT ON-GRADE		DARK-LIGHTED	NONE	35	SIDESWIPE OPPOSITE DIRECTION
088A	0.48	8/30/2001					AT DRIVEWAY ACCESS		STRAIGHT ON-GRADE		DAYLIGHT	NONE	UK	APPROACH TURN
088A	0.49	1/14/2002					NON-INTERSECTION URBAN			DRY	DAYLIGHT	NONE	35	REAR-END
088A	0.49	7/27/2002	0548	PDO	081452	ON	AT DRIVEWAY ACCESS			DRY	DAYLIGHT	NONE	35	SIDESWIPE SAME DIRECTION
088A		6/27/2001					AT INTERSECTION			DRY	DAYLIGHT	NONE	35	PEDESTRIAN (ALL OTHER)
088A	0.5						AT INTERSECTION			SNOWY	DAYLIGHT	NONE	25	PEDESTRIAN (ALL OTHER)
088A 088A	0.5	2/15/2002 12/16/2003					AT INTERSECTION AT INTERSECTION			DRY DRY	DAYLIGHT DAYLIGHT	NONE NONE	35 UK	PEDESTRIAN (ALL OTHER) PEDESTRIAN (ALL OTHER)
088A		3/10/2003					INTERSECTION RELATED			WET	DAYLIGHT	SNOW/SLEET/HAIL	30	BROADSIDE
088A	0.5						AT INTERSECTION			DRY	DAYLIGHT	NONE	35	BROADSIDE
088A		4/16/2001	0855	PDO	040128	ON	AT DRIVEWAY ACCESS	2	STRAIGHT ON-LEVEL	DRY	DAYLIGHT	NONE	35	BROADSIDE
088A	0.5						AT INTERSECTION			DRY	DARK-LIGHTED	NONE	35	BROADSIDE
A880		11/15/2001					AT INTERSECTION			DRY	DARK-LIGHTED	NONE	UK	BROADSIDE
A880	0.5						AT INTERSECTION		STRAIGHT ON-LEVEL STRAIGHT ON-GRADE	DRY	DARK-LIGHTED	NONE SNOW/SLEET/HAIL	35	BROADSIDE BROADSIDE
088A 088A	0.5	3/24/2002 5/2/2002					AT INTERSECTION AT INTERSECTION			DRY	DARK-LIGHTED DAYLIGHT	NONE	25 35	BROADSIDE
088A	0.5	7/2/2002					AT INTERSECTION			DRY	DAWN OR DUSK	NONE		BROADSIDE
088A	0.5		0013	INJ	071290	ON	AT INTERSECTION			DRY	DARK-LIGHTED	NONE	25	BROADSIDE
088A	0.5	8/5/2002	1735	INJ	082190	ON	AT INTERSECTION	2	STRAIGHT ON-LEVEL		DAYLIGHT	RAIN		BROADSIDE
088A	0.5						AT DRIVEWAY ACCESS		STRAIGHT ON-GRADE		DAYLIGHT	NONE		BROADSIDE
088A	0.5						AT INTERSECTION				DARK-LIGHTED	SNOW/SLEET/HAIL	35	BROADSIDE
088A 088A	0.5 0.5	1/5/2003 5/26/2003					AT INTERSECTION AT INTERSECTION		STRAIGHT ON-GRADE STRAIGHT ON-LEVEL		DARK-LIGHTED	NONE NONE	30	BROADSIDE BROADSIDE
088A	0.5						AT INTERSECTION  AT INTERSECTION			WET DRY	DAYLIGHT DAYLIGHT	RAIN	35	BROADSIDE
088A	0.5	8/9/2003					AT INTERSECTION			DRY	DAYLIGHT	NONE	35	BROADSIDE
088A	0.5						AT INTERSECTION			DRY	DARK-LIGHTED	NONE	30	BROADSIDE
088A	0.5	9/30/2001	1825	INJ	104384	ON	INTERSECTION RELATED	3	STRAIGHT ON-GRADE		DAYLIGHT	NONE	35	HEAD-ON
088A	0.5						AT INTERSECTION		STRAIGHT ON-LEVEL		DAYLIGHT	NONE	20	HEAD-ON
088A		2/13/2001					AT INTERSECTION			DRY	DAYLIGHT	NONE	20	REAR-END
A880		6/15/2001					INTERSECTION RELATED		STRAIGHT ON-GRADE STRAIGHT ON-LEVEL		DAYLIGHT	NONE	UK	
088A 088A	0.5	7/20/2001 8/13/2001					AT INTERSECTION AT INTERSECTION		STRAIGHT ON-LEVEL		DAYLIGHT DAYLIGHT	NONE NONE	35 UK	REAR-END REAR-END
088A	0.5	9/6/2001					AT INTERSECTION		STRAIGHT ON-GRADE		DAYLIGHT	NONE	UK	REAR-END
088A		2/26/2002					INTERSECTION RELATED			DRY	DAYLIGHT	NONE	35	REAR-END
088A	0.5	4/1/2002					AT INTERSECTION			DRY	DAYLIGHT	NONE	UK	REAR-END
088A	0.5						AT INTERSECTION			UNKNOWN	DAYLIGHT	NONE	35	REAR-END
088A	0.5	12/3/2002					AT INTERSECTION			DRY	DAYLIGHT	NONE	30	REAR-END
A880	0.5						AT INTERSECTION			DRY	DARK-LIGHTED	NONE	35	REAR-END
088A 088A	0.5	5/15/2003 9/1/2003					AT INTERSECTION AT INTERSECTION			DRY DRY	DAYLIGHT DARK-LIGHTED	NONE NONE	25 15	REAR-END REAR-END
088A	0.5						AT INTERSECTION			DRY	DAYLIGHT	NONE	35	REAR-END
088A	0.5						AT INTERSECTION			WET	DARK-LIGHTED	SNOW/SLEET/HAIL	35	SIDESWIPE SAME DIRECTION
088A	0.5	2/1/2001					AT INTERSECTION			DRY	DAYLIGHT	NONE	30	APPROACH TURN
088A	0.5	2/5/2001					AT INTERSECTION			DRY	DARK-LIGHTED	NONE	35	APPROACH TURN
088A	0.5						AT INTERSECTION			DRY	DAYLIGHT	NONE	30	APPROACH TURN
A880	0.5	6/4/2001					AT INTERSECTION			DRY	DAYLIGHT	NONE	35	APPROACH TURN
088A 088A	0.5 0.5	7/30/2001 3/1/2002	1200	PDO	017341	ON	AT INTERSECTION AT INTERSECTION		STRAIGHT ON-GRADE STRAIGHT ON-LEVEL		DAYLIGHT DAYLIGHT	NONE SNOW/SLEET/HAIL	UK 35	APPROACH TURN APPROACH TURN
088A	0.5						AT INTERSECTION			DRY	DARK-LIGHTED	NONE	35	APPROACH TURN
088A		7/28/2002					AT INTERSECTION			DRY	DARK-LIGHTED	NONE	35	APPROACH TURN
088A	0.5	9/16/2002	1933	PDO	103863	ON	AT INTERSECTION	2	STRAIGHT ON-LEVEL	DRY	DARK-LIGHTED	NONE	35	APPROACH TURN
088A		10/16/2002					AT INTERSECTION			DRY	DAYLIGHT	NONE	35	APPROACH TURN
A880	0.5	1/9/2003					AT INTERSECTION			DRY	DAYLIGHT	NONE	25	APPROACH TURN
088A 088A		10/17/2003 10/31/2003					AT INTERSECTION AT INTERSECTION			DRY WET	DARK-LIGHTED DARK-LIGHTED	NONE RAIN	35 35	APPROACH TURN APPROACH TURN
088A		8/23/2002					AT INTERSECTION			DRY	DAYLIGHTED DAYLIGHT	NONE	35	BICYCLE
088A							AT INTERSECTION			DRY	DAYLIGHT	NONE	25	CURB
088A		7/19/2001					INTERSECTION RELATED		STRAIGHT ON-LEVEL		DAYLIGHT	NONE	35	REAR-END
088A	0.51	3/23/2002	0035	PDO	019030	ON	NON-INTERSECTION URBAN	2	STRAIGHT ON-LEVEL	DRY	DARK-LIGHTED	NONE	35	SIDESWIPE SAME DIRECTION
088A		1/21/2003					NON-INTERSECTION URBAN		STRAIGHT ON-LEVEL		DAYLIGHT	NONE	35	SIDESWIPE SAME DIRECTION
088A		9/5/2003					NON-INTERSECTION URBAN				DAYLIGHT	NONE		SIDESWIPE SAME DIRECTION
088A 088A	0.51 0.52	2/1/2002 6/1/2003					NON-INTERSECTION URBAN NON-INTERSECTION URBAN		STRAIGHT ON-LEVEL STRAIGHT ON-LEVEL		DAYLIGHT DARK-LIGHTED	NONE NONE	UK 30	BICYCLE SIDESWIPE OPPOSITE DIRECTION
088A	0.52						NON-INTERSECTION URBAN		STRAIGHT ON-LEVEL		DARK-LIGHTED	NONE	35	REAR-END
088A	0.58	1/1/2002					NON-INTERSECTION URBAN		STRAIGHT ON-GRADE		DARK-LIGHTED	SNOW/SLEET/HAIL	35	SIDESWIPE OPPOSITE DIRECTION
088A	0.6						INTERSECTION RELATED		STRAIGHT ON-LEVEL		DAYLIGHT	NONE	35	REAR-END
088A	0.6	12/15/2002	1810	PDO	136883	ON	NON-INTERSECTION URBAN	3	STRAIGHT ON-LEVEL	DRY	DARK-LIGHTED	NONE	35	REAR-END
A880	0.6	6/11/2003	1320	INJ	054717	ON	AT DRIVEWAY ACCESS	2	STRAIGHT ON-LEVEL	DRY	DAYLIGHT	NONE	35	REAR-END
088A	0.6						INTERSECTION RELATED		STRAIGHT ON-LEVEL		DARK-LIGHTED	NONE		SIDESWIPE SAME DIRECTION
088A		1/18/2002					AT DRIVEWAY ACCESS		STRAIGHT ON-LEVEL		DAYLIGHT	NONE		APPROACH TURN
088A		9/29/2002 7/26/2003					NON-INTERSECTION URBAN AT DRIVEWAY ACCESS		STRAIGHT ON-GRADE STRAIGHT ON-LEVEL		DAYLIGHT DAYLIGHT	NONE		APPROACH TURN  OVERTAKING TURN
088A 088A		6/10/2003					INTERSECTION RELATED		STRAIGHT ON-LEVEL		DAYLIGHT	NONE NONE		REAR-END
088A		3/13/2002					AT INTERSECTION		STRAIGHT ON-LEVEL		DAYLIGHT	NONE		PEDESTRIAN (ALL OTHER)
	0.02			, ,,,,	, , , ,				0.,			,		

MAX   C. 67   197-100   T. 67   T. 6	hwy	mp	date	time se	v event_2	event	3 m	nhe	dir 1	vehicle 1	driver 1	factor 1	speed_1
March   Marc						0.00.10							
March   1960													
Column													
Dec.   6   107/000   70   70   70   70   70   70   7													
BAD													
18.0													
Col.   Absolution   Display   Disp						NDECTION					NOT OBSERVED	NONE APPARENT	
Math						DIRECTION			0				
Decomposition   Composition   Composition									IN				
Dec.													
March   Marc									N				
Dec.   1.5   20000000   2000000000000000000000000									E		UNKNOWN		
Dec   1976-2002									E				
BRANCO													
BANK   C.   MACKED TO THE   SOCKED   DO NOT THE													
BROADSSEE   W.   HIT & BROADSSEE   W.   HIT													
Section   Sect													
									W				UK
BRA.   6.5   97/2002   100									N				
BARN   0.3   24/4070   100	A880								N				99
DIAM	A880	0.5	3/17/2002	2120 IN	J SIDESWIPE OPPOS	ITE DIRECTION	В	ROADSIDE	Е				UK
SEALASSE    E. PASS_CANAMIN   M. DIRPORTINE   DOIS PREARRY   M. D. DEPARRY	088A						В	ROADSIDE	W	PASS CAR/VAN			
BROADSDE   P. PASS CARVANI   NO IMPORTANT   INC.									N				
BRAADSDE   W									Е				
BRADESSE   E			7/15/2002	0013 IN	J				W				
SEA   10.5000   17.500   17.									E				
DRAM   10,000   11,0000   10,000   10													
						TREE							
BRADDISTE   N. PASS CARAVAN   NO IMPARENT   NOW APPARENT   S. PASS CARAVAN   NO IMPARENT   NOW APPARENT   S. PASS CARAVAN   N. C. PAS						1.122							
BIRDA   0.5   600/2000   120													
BRADE   1982													
DRAM									F				
DRIAD   DISCOUNT   LIGHTUT   LIGHT									S		NO IMPAIRMENT	NONE APPARENT	
SARA   0.5   77222001   724   POD     HEADON   S. PASS CARVAN   NO IMPARMENT   NOKE APPARENT   35   50   75   75   75   75   75   75   7						DIRECTION LIGHT			9		NO IMPAIRMENT	DDIVED INEXDEDIENCE	
BRANK   D.   21/32/00/11/00   PO						DIRECTION LIGHT			9				
B88A   0.5   6159207   150   POD     REAR-END   W   PASS CARDVAN   ALCOHOL   UNKNOWN   30   ALCOHOL   UNKNOWN   ALCOHOL									0				
BBBA   C. S.   72/2002   T. S. D. D.													
B88A   0.5   99/2001   1030   PDO													
B88A   0.5   89/2007   1207   NU									IN				
BREAR   0.5   2762002   130   PDO									E				
B88A   0.5   8/28/2002   1505   PIO     REAR-END   N   PASS CARVAN   NO IMPARIENT   NO MEPARENT   35   1506   NO   1506   NO   NO   PARENT   35   1506   NO   NO   PARENT   35   1506   NO   NO   PARENT   35   1506   NO   PARENT   36   NO													
DBBA   0.5   12/29/2001   1505   PDD   REAR-END   S   PASS CARAVAN   NO IMPAIRMENT   DRIVER PRECOCUPIED   05													
BBBA   0.5   37/2020  1509 PDO   REAR-END   N   PICKUP TRUCKUTILITY VAN   NO IMPAIRMENT   NORE APPARENT   05													
088A   0.5   51/52003   1515 PDO   REAR-END   E PASS CARVAN   NO IMPAIRMENT   15   15   15   15   15   15   15   1									_				
DBBA   0.5   91/2003   101/5   POD   REAR-END   E   PASS CARVAN   NO IMPAIRMENT   DRIVER INEXPERIENCE   0.5   0.5   91/2003   103/5   POD   N   PASS CARVAN   NO IMPAIRMENT   DRIVER PARTICULUT   VAN   NO IMPAIRMENT   NONE APPARENT   UK   VAN   V													
DRBAA   0.5   91/2003   0140   IN.J     REAR-END   S.   PASS CARVAN   NO IMPARAMENT   DRIVER PATIGUE   35   0884   0.5   91/2003   0139   PDO   SIDESWIPE SAME DIRECTION   N.   PICKUP TRUCKUTILITY VAN NO IMPARAMENT   DRIVER PATIGUE   35   0884   0.5   21/2001   1940   PDO   SIDESWIPE SAME DIRECTION   N.   HIT A RUN UNKNOWN   NOT OSSERVED   UNKNOWN   U.K.   0884   0.5   21/2001   1945   PDO   APPROACH TURN   N.   PICKUP TRUCKUTILITY VAN NO IMPARAMENT   NONE APPARENT   U.K.   0884   0.5   22/2001   1945   PDO   APPROACH TURN   N.   HIT A RUN UNKNOWN   NOT OSSERVED   NONE APPARENT   U.K.   0884   0.5   23/2001   1945   PDO   APPROACH TURN   N.   HIT A RUN UNKNOWN   NOT OSSERVED   NONE APPARENT   U.K.   0884   0.5   23/2001   1945   PDO   APPROACH TURN   N.   PICKUP TRUCKUTILITY VAN NO IMPARAMENT   NONE APPARENT   U.K.   0884   0.5   33/2002   1095   PDO   APPROACH TURN   N.   PICKUP TRUCKUTILITY VAN NO IMPARAMENT   NONE APPARENT   U.K.   0884   0.5   33/2002   200   PDO   APPROACH TURN   N.   PASS CARVAN   N.   N.   MARAMENT   NONE APPARENT   U.K.   0884   0.5   33/2002   200   PDO   APPROACH TURN   N.   PASS CARVAN   N.   N.   DICKUP TRUCKUTILITY VAN   N.   N.   DICKUP TRUCKUTILITY VAN   N.   N.   PASS CARVAN   N.   N.   PASS													
BBSA   0.5   914/2003   1533   PDO   REAR-END   N   PICKUP TRUCKUTILITY VAN   NO IMPAIRMENT   DRIVER PRECOCUPIED   15									E				
SBBA   0.5   37/02/001   1946   PDO     SIDESWIPE SAME DIRECTION N   HIT & RUN. JUNKNOWN NOT OBSERVED   UNKNOWN   UNKNOWN   UNKNOWN   SBBA   0.5   27/52/001   1946   PDO   APPROACH TURN N   HIT & RUN. JUNKNOWN NOT OBSERVED   NONE APPARENT   25   SAME   25   S7/92/001   1946   PDO   APPROACH TURN N   HIT & RUN. JUNKNOWN NOT OBSERVED   NONE APPARENT   UK   SAME   25   S7/92/001   1946   PDO   APPROACH TURN N   PICKUP TRUCKUTILITY VAN NO IMPAIRMENT NONE APPARENT   20   SAME   25   S7/92/001   1946   PDO   APPROACH TURN N   PICKUP TRUCKUTILITY VAN NO IMPAIRMENT NONE APPARENT   20   SAME   25   SAME									S				
DBBA   0.5   21/2001   1505   IN.									N				
DBBA   0.5   25/2001   1945   PDO     APPROACH TURN   N   HIT & RUN - UNKNOWN   NOT OBSERVED   NONE APPARENT   UK   DBBA   0.5   51/92001   1944   PDO   APPARENT   UK   DBBA   0.5   61/2001   1945   PDO   APPROACH TURN   N   DBBA   0.5   77/92002   1955   PDO   APPROACH TURN   N   DBBA   0.5   77/92002   1955   PDO   APPROACH TURN   N   DBBA   0.5   77/92002   2005   PDO   APPROACH TURN   N   DBBA   0.5   77/92002   1935   PDO   APPROACH TURN   N   DBBA   0.5   91/9202   1935   PDO   DBBA   0.5   91/9202   1935   PDO   APPROACH TURN   N   DBBA   0.5   91/9202   1935   PDO   DBBA   0.5   91/9202   1935   PDO   APPROACH TURN   N   DBBA   0.5   91/9202   1935   PDO   DBBA   0.5   91/9202   1935   PDO   APPROACH TURN   N   DBBA   0.5   91/9202   1935   PDO   DBBA   0.5   91/9202   1935   PDO   APPROACH TURN   N   DBBA   0.5   91/9202   1935   PDO   DBBA   0.5   91/9202   1935   PDO   APPROACH TURN   N   DBBA   0.5   91/9202   1935   PDO   DBBA   0.5   91/9202   1935   PDO   APPROACH TURN   N   DBBA   0.5   91/9202   1935   PDO   DBBA   0.5   91/9202   1935   PDO   APPROACH TURN   N   DBBA   0.5   91/9202   1935   PDO   APPROACH TURN   N   DBBBA   0.5   91/9202   1935   PDO   APPROACH									N				
0.5   6/19/2001   1744   PDC									N				
0.5   6/4/2001   0845   PDO													
0.5   7/30/2001   0.05   PDO   APPROACH TURN   W   PASS CAR/VAN   NO IMPAIRMENT   NONE APPARENT   UK									S				
APPROACH TURN   N									N				
0.5   323/2002   2305   PO													
088A   0.5   7/28/2002   0904   PDO     APPROACH TURN   N   PICKUP TRUCKUPTILITY VAN   UNKNOWN   NONE APPARENT   UK   APPROACH TURN   N   PICKUP TRUCKUPTILITY VAN   NONE APPARENT   UK   APPROACH TURN   N   PICKUP TRUCKUPTILITY VAN   NONE APPARENT   UK   APPROACH TURN   N   PICKUP TRUCKUPTILITY VAN   NONE APPARENT   055   088A   0.5   10/18/2003   1749   PDO   APPROACH TURN   N   PICKUP TRUCKUPTILITY VAN   NONE APPARENT   055   088A   0.5   10/17/2003   2333   PDO   APPROACH TURN   N   PASS CAR/VAN   UNKNOWN													
0.68									S				
088A   0.5   10/16/2002   1567   PDO     APPROACH TURN   S   PASS CARVAN   UNKNOWN   UNKNOWN   0.05									N				
08BA         0.5         1/9/2003 0740 PDO         APPROACH TURN         W         PICKUP TRUCKUTILITY VAN         NO IMPAIRMENT         NOIS APPARENT         0.5           08BA         0.5         10/17/2003 23/33 PDO         APPROACH TURN         N         PASS CAR/VAN         NUMNOWN         UNKNOWN         30           08BA         0.5         10/31/2003 1753 PDO         TRAFFIC SIGNAL POLE         OTHER FIXED OBJECT         APPROACH TURN         N         PASS CAR/VAN         NO IMPAIRMENT         DRIVER INVESTIGATION         30           08BA         0.5         8/23/2002 1638 INJ         BICYCLE         N         BICYCLE         N DIMPAIRMENT         NO IMPAIRMENT         NO IMPAIRMENT         20           08BA         0.5         17/19/2001 1500 PDO         HEAD-ON         HEAD-ON         W PASS CAR/VAN         NO IMPAIRMENT         NO IMPAIRMENT         NO IMPAIRMENT         20           08BA         0.51         17/19/2001 1500 PDO         M REAR-END         SIDESWIPE SAME DIRECTION         N PASS CAR/VAN         NO TOBSERVED         UNKNOWN         UKNOWN	088A								N				15
088A         0.5         1/9/2003   0740   PDO         APPROACH TURN         W         PICKUP TRUCKUTLITY VAN         NO IMPAIRMENT         NONE APPARENT         05           08BA         0.5         10/31/2003   1753   PDO         APPROACH TURN         N         PASS CAR/VAN         NUNKNOWN         JUKNOWN         30           08BA         0.5         10/31/2003   1753   PDO         TRAFFIC SIGNAL POLE         OTHER FIXED OBJECT         APPROACH TURN         N         PASS CAR/VAN         NUNKNOWN         JUKNOWN		0.5							S				05
088A   0.5   10/17/2003   2333   PDO     APPROACH TURN   N   PASS CAR/VAN   UNKNOWN   UNKNOWN   30   088A   0.5   10/31/2003   1763   PDO   TRAFFIC SIGNAL POLE   OTHER FIXED OBJECT   APPROACH TURN   N   PASS CAR/VAN   NO IMPAIRMENT   DRIVER INEXPERIENCE   15   15   15   15   15   15   15   1	088A								W	PICKUP TRUCK/UTILITY VAN	NO IMPAIRMENT	NONE APPARENT	
088A   0.5   10/31/2003   1753   PDO   TRAFFIC SIGNAL POLE   OTHER FIXED OBJECT   APPROACH TURN   N   PASS CARVAN   NO IMPAIRMENT   DRIVER INEXPERIENCE   15		0.5						PPROACH TURN	N				
BBA   0.5   8/23/202   1635   IN						OLE OTHE	ER FIXED OBJECT A	PPROACH TURN	N		NO IMPAIRMENT	DRIVER INEXPERIENCE	
088A   0.5   12/15/2001   1100   PDO   HEAD-ON   HEAD-ON   W   PASS CARVAN   NO IMPAIRMENT   NONE APPARENT   15									N				
088A   0.51   7/19/2001   1500   PDO     REAR-END   S   HIT & RUN - UNKNOWN   UNKNOW									W				
088A   0.51   3/23/2002   0035   DO   SIDESWIPE SAME DIRECTION   N   PASS CAR/VAN   NOT OBSERVED   UNKNOWN   UK   088A   0.51   9/5/2003   1518   PDO   SIDESWIPE SAME DIRECTION   N   PASS CAR/VAN   NO IMPAIRMENT   NONE APPARENT   30   088A   0.51   2/1/2002   1530   IN   NO   SIDESWIPE SAME DIRECTION   N   PASS CAR/VAN   NO IMPAIRMENT   NONE APPARENT   10   088A   0.51   2/1/2003   1019   IN   NO   SIDESWIPE SAME DIRECTION   N   PASS CAR/VAN   NO IMPAIRMENT   NONE APPARENT   10   088A   0.52   6/1/2003   1019   IN   NO   SIDESWIPE SAME DIRECTION   N   PASS CAR/VAN   NO IMPAIRMENT   NONE APPARENT   UK   088A   0.52   6/1/2003   1019   IN   NO   SIDESWIPE OPPOSITE DIRECTION   N   PASS CAR/VAN   NO IMPAIRMENT   NONE APPARENT   UK   088A   0.58   4/1/2/2002   1435   PDO   REAR-END   N   PASS CAR/VAN   NO IMPAIRMENT   NONE APPARENT   UK   088A   0.58   1/1/2/2002   1530   IN   NO   SIDESWIPE OPPOSITE DIRECTION   N   PASS CAR/VAN   NO IMPAIRMENT   NONE APPARENT   25   088A   0.6   1/1/5/2002   1530   IN   NO   SIDESWIPE SAME DIRECTION   N   PASS CAR/VAN   NO IMPAIRMENT   NONE APPARENT   25   088A   0.6   1/1/5/2002   1530   IN   NO   SIDESWIPE SAME DIRECTION   N   PASS CAR/VAN   NO IMPAIRMENT   NONE APPARENT   25   088A   0.6   1/1/5/2003   1320   IN   NO   SIDESWIPE SAME DIRECTION   N   PASS CAR/VAN   NO IMPAIRMENT   DRIVER PREOCCUPIED   10   088A   0.6   1/1/5/2003   1320   IN   PARKED MOTOR VEHICLE   APPROACH TURN   N   PASS CAR/VAN   NO IMPAIRMENT   DRIVER PREOCCUPIED   35   088A   0.6   1/1/5/2002   1030   IN   PARKED MOTOR VEHICLE   APPROACH TURN   N   PASS CAR/VAN   NO IMPAIRMENT   DRIVER PREOCCUPIED   35   088A   0.6   6/1/2/2003   1005   PDO   REAR-END   N   PASS CAR/VAN   NO IMPAIRMENT   DRIVER PREOCCUPIED   35   088A   0.6   6/1/2/2003   1005   PDO   REAR-END   N   PASS CAR/VAN   NO IMPAIRMENT   DRIVER PREOCCUPIED   35   088A   0.6   6/1/2/2003   1005   PDO   REAR-END   N   PASS CAR/VAN   NO IMPAIRMENT   DRIVER PREOCCUPIED   35									_				
088A   0.51   1/21/2003   1300   PDO   SIDESWIPE SAME DIRECTION   STRUCK GVW <= 10K LBS   NO IMPAIRMENT   NONE APPARENT   30   088A   0.51   2/1/2003   1518   PDO   SIDESWIPE SAME DIRECTION   N   PASS CAR/VAN   NO IMPAIRMENT   NONE APPARENT   10   088A   0.51   2/1/2003   0191   IN													
088A   0.51   9/5/2003   1518   PDO   SIDESWIPE SAME DIRECTION   N   PASS CAR/VAN   NO IMPAIRMENT   NONE APPARENT   10													
088A   0.51   2/1/2002   1530   N.J													
088A   0.52   6/1/2003   0019   IN.     SIDESWIPE OPPOSITE DIRECTION N   PASS CAR/VAN   NO IMPAIRMENT   ASLEEP AT WHEEL   30   088A   0.58   1/1/2002   0435   PDO   SIDESWIPE OPPOSITE DIRECTION N   PASS CAR/VAN   NOT OBSERVED   NONE APPARENT   25   088A   0.6   7/2/2002   1525   PDO   REAR-END   N   PICKUP TRUCK/UTILITY VAN   NOT OBSERVED   DRIVER PREOCCUPIED   UK   N   PICKUP TRUCK/UTILITY VAN   NOT OBSERVED   DRIVER PREOCCUPIED   UK   N   PICKUP TRUCK/UTILITY VAN   NOT IMPAIRMENT   DRIVER PREOCCUPIED   UK   N   PICKUP TRUCK/UTILITY VAN   NOT IMPAIRMENT   DRIVER PREOCCUPIED   UK   N   PICKUP TRUCK/UTILITY VAN   NOT IMPAIRMENT   DRIVER PREOCCUPIED   UK   N   PICKUP TRUCK/UTILITY VAN   NOT IMPAIRMENT   DRIVER PREOCCUPIED   UK   N   PICKUP TRUCK/UTILITY VAN   NOT IMPAIRMENT   DRIVER PREOCCUPIED   UK   PICKUP TRUCK/UTILITY VAN   NOT IMPAIRMENT   DRIVER PREOCCUPIED   35   PICKUP TRUCK/UTILITY VAN   NOT IMPAIRMENT													
088A   0.58   4/12/2002   1949   PDO     REAR-END   N   PASS CAR/VAN   NOT OBSERVED   NONE APPARENT   UK													
088A   0.58   11/12/002   0435   PDO   SIDESWIPE OPPOSITE DIRECTION N   PASS CARVAN   NO IMPAIRMENT   NONE APPARENT   25   088A   0.6   7/2/2002   1525   PDO   REAR-END   N   PICKUP TRUCK/UTILITY VAN   NOTO OBSERVED   DRIVER PREOCCUPIED   UK   1/2/2002   1810   PDO   REAR-END   S   PICKUP TRUCK/UTILITY VAN   NO IMPAIRMENT   NONE APPARENT   25   088A   0.6   0/11/2003   1320   INJ   REAR-END   S   PICKUP TRUCK/UTILITY VAN   NO IMPAIRMENT   DRIVER PREOCCUPIED   10   088A   0.6   0/11/2003   2320   PDO   SIDESWIPE SAME DIRECTION   S   HIT & RUN - UNKNOWN   UNKN													
088A   0.6   7/2/2002   1525   PDO   REAR-END   N   PICKUP TRUCK/UTILITY VAN   NOT OBSERVED   DRIVER PREOCCUPIED   UK									N				
088A         0.6         12/15/2002         1810         PDO         REAR-END         S         PICKUP TRUCK/UTILITY VAN         NO IMPAIRMENT         NONE APPARENT         25           088A         0.6         6/11/2003         1320         INJ         NO IMPAIRMENT         DRIVER PREOCCUPIED         10           088A         0.6         9/6/2003         2320         PDO         SIDESWIPE SAME DIRECTION         SIDESWIPE SAME DIRECTION         UNKNOWN         UNKNOW									N				
088A         0.6         6/11/2003 1320 INJ         INJ         REAR-END         S         PICKUP TRUCK/UTILITY VAN         NO IMPAIRMENT         DRIVER PREOCCUPIED         10           088A         0.6         9/6/2003 2320 PDO         NO IMPAIRMENT         NO IMPAIRMENT         UNKOWN         UNKNOWN		0.6	1/2/2002	1525 PI	20				IN				
088A         0.6         9/6/2003         2320         PDO         SIDESWIPE SAME DIRECTION         S         HIT & RUN - UNKNOWN         UNKNOWN         UNKNOWN         UNKNOWN         UK         088A         0.6         1/18/2002         1108 INJ         PARKED MOTOR VEHICLE         APPROACH TURN         N         PASS CAR/VAN         NO IMPAIRMENT         NOME APPARENT         UK         088A         0.6         9/29/2002         1930 INJ         NO IMPAIRMENT         DRIVER PREOCCUPIED         35           088A         0.6         7/26/2003         1505 PDO         OVERTAKING TURN         S         PICKUP TRUCK/UTILITY VAN         NO IMPAIRMENT         DRIVER PREOCCUPIED         35           088A         0.61         6/10/2003         1805 PDO         REAR-END         N         PASS CAR/VAN         UNKNOWN         UNKNOWN         UNKNOWN         UK									2				
088A         0.6         1/18/2002         1108         INJ         PARKED MOTOR VEHICLE         APPROACH TURN         N         PASS CAR/VAN         NO IMPAIRMENT         NONE APPARENT         UK           088A         0.6         9/29/2002         1930         INJ         NO IMPAIRMENT         DRIVER PREOCCUPIED         35           088A         0.6         7/26/2003         1505         PDO         OVERTAKING TURN         S         PICKUP TRUCK/UTILITY VAN         NO IMPAIRMENT         DRIVER PREOCCUPIED         35           088A         0.61         6/10/2003         1805         PDO         REAR-END         N         PASS CAR/VAN         UNKNOWN         UNKNOWN         UNKNOWN									0				
688A         0.6         9/29/2002   0930   IN.J         APPROACH TURN         N         PASS CAR/VAN         NO IMPAIRMENT         DRIVER PREOCCUPIED         35           088A         0.6 1         6/10/2003   1505   PDO         OVERTAKING TURN         S         PICKUP TRUCK/UTILITY VAN         NO IMPAIRMENT         DRIVER PREOCCUPIED         35           088A         0.61         6/10/2003   1805   PDO         REAR-END         N         PASS CAR/VAN         UNKNOWN         UNKNOWN         UNKNOWN         UK						LUOLE							
088A         0.6         7/26/2003   1505 PDO         OVERTAKING TURN         S         PICKUP TRUCK/UTILITY VAN         NO IMPAIRMENT         DRIVER PREOCCUPIED         35           088A         0.61         6/10/2003   1805 PDO         N         PASS CAR/VAN         UNKNOWN         UNKNOWN         UNKNOWN         UK						HICLE							
088A 0.61 6/10/2003 1805 PDO REAR-END N PASS CAR/VAN UNKNOWN UNKNOWN UK													
		0.6	7/26/2003	1505 PI	00				S	PICKUP TRUCK/UTILITY VAN			
1088A   0.62  3/13/2002 1145 PDO     PEDESTRIAN (ALL OTHER)   E   PASS CAR/VAN   UNKNOWN   UNKNOWN   03									N				
	088A	0.62	3/13/2002	1145 PI	00		P	EDESTRIAN (ALL OTHER)	E	PASS CAR/VAN	UNKNOWN	UNKNOWN	03

			14.5			II. 0	1 1:1 0	I. 0	1:1.0
	mp	date	time		veh_move_1		vehicle_2		vehicle_3
A880	0.46				GOING STRAIGHT	N	PASS CAR/VAN	UK	PASS CAR/VAN
A880	0.47	9/20/2002			GOING STRAIGHT MAKING LEFT TURN	N S	PASS CAR/VAN	-	
088A 088A	0.48 0.48	2/4/2002			GOING STRAIGHT	N	PASS CAR/VAN	UK	PASS CAR/VAN
088A		11/22/2003					PICKUP TRUCK/UTILITY VAN PASS CAR/VAN	UK	PASS CAR/VAIN
088A	0.48				GOING STRAIGHT GOING STRAIGHT	S N	TRUCK GVW > 10K/BUSSES > 15 PEOPLE		
088A	0.48				GOING STRAIGHT	N	PASS CAR/VAN	N	PASS CAR/VAN
088A	0.48				MAKING LEFT TURN	S	PASS CAR/VAN	IN	PASS CAR/VAIN
088A	0.46	1/14/2002			GOING STRAIGHT	N	PICKUP TRUCK/UTILITY VAN		
088A	0.49				MAKING RIGHT TURN	N	PASS CAR/VAN	+	
088A	0.49	6/27/2001			MAKING LEFT TURN	IN	FASS CAR/VAIN	+	
088A	0.5	1/30/2002			MAKING LEFT TURN			+	
088A	0.5	2/15/2002			MAKING LEFT TURN	E	OTHER - SEE REPORT	+	
088A	0.5	12/16/2003			MAKING LEFT TURN	W	OTHER GEETREFORT	+	
088A	0.5	3/10/2001			MAKING RIGHT TURN	N	PASS CAR/VAN		
088A	0.5	4/9/2001			MAKING RIGHT TURN	N	PASS CAR/VAN		
088A	0.5	4/16/2001				N	PICKUP TRUCK/UTILITY VAN		
088A	0.5				GOING STRAIGHT	Е	PASS CAR/VAN		
088A	0.5				MAKING LEFT TURN	W	PASS CAR/VAN		
088A	0.5	3/17/2002			GOING STRAIGHT	S	PASS CAR/VAN	UK	PASS CAR/VAN
088A	0.5	3/24/2002			GOING STRAIGHT	S	PASS CAR/VAN		
088A	0.5	5/2/2002			GOING STRAIGHT	W	PICKUP TRUCK/UTILITY VAN		
088A	0.5				GOING STRAIGHT	S	PASS CAR/VAN		
088A	0.5	7/15/2002			GOING STRAIGHT	S	PASS CAR/VAN		
088A	0.5	8/5/2002	1735	INJ	MAKING LEFT TURN	N	OTHER - SEE REPORT		
088A	0.5	10/3/2002			UNKNOWN	W	PASS CAR/VAN		
088A	0.5				MAKING RIGHT TURN	N	PASS CAR/VAN	L	
088A	0.5				GOING STRAIGHT	S	HIT & RUN - UNKNOWN		
088A	0.5				GOING STRAIGHT	Е	PASS CAR/VAN		
088A	0.5				GOING STRAIGHT	W	PASS CAR/VAN		
088A	0.5	8/9/2003			GOING STRAIGHT	S	PASS CAR/VAN		
088A	0.5	8/10/2003			GOING STRAIGHT	W	PASS CAR/VAN	1	
088A	0.5	9/30/2001			OTHER	N	PASS CAR/VAN	N	PASS CAR/VAN
088A	0.5	7/22/2003			GOING STRAIGHT	W	PASS CAR/VAN		
088A	0.5	2/13/2001			CHANGING LANES	S	PASS CAR/VAN		
088A	0.5				SLOWING	W	PASS CAR/VAN	-	
A880	0.5				GOING STRAIGHT	N	PASS CAR/VAN	1	
A880	0.5				GOING STRAIGHT	E	PASS CAR/VAN	0	PICKUP TRUCK/UTILITY VAN
A880	0.5	9/6/2001			UNKNOWN SLOWING	S	PASS CAR/VAN	S	PICKUP IKUCKUTILITY VAN
A880	0.5	2/26/2002				N N	PASS CARAVAN	LUZ	DASS CARA/AN
088A 088A	0.5 0.5	4/1/2002 8/28/2002			GOING STRAIGHT GOING STRAIGHT	S	PASS CAR/VAN TRUCK GVW > 10K/BUSSES > 15 PEOPLE	UK	PASS CAR/VAN
088A	0.5	12/3/2002			BACKING	W	PASS CAR/VAN	1	
088A	0.5	3/16/2003			SLOWING	N	PASS CAR/VAN	1	
088A	0.5				GOING STRAIGHT	E	PASS CAR/VAN	Е	PASS CAR/VAN
088A	0.5				GOING STRAIGHT	S	PASS CAR/VAN	-	7.100 0/110 7/11
088A	0.5				GOING STRAIGHT	N	PASS CAR/VAN	N	PASS CAR/VAN
088A		0,.0,2000			GOING STRAIGHT	N	PASS CAR/VAN	+	
088A	0.5	3/10/2001		PDO			1		n l
	0.5 0.5		1940		MAKING LEFT TURN		PASS CAR/VAN		
088A	0.5	2/1/2001	1940 1505	INJ	MAKING LEFT TURN MAKING LEFT TURN	S	PASS CAR/VAN PICKUP TRUCK/UTILITY VAN		
088A 088A			1940 1505 1945	INJ PDO	MAKING LEFT TURN MAKING LEFT TURN GOING STRAIGHT		PASS CAR/VAN PICKUP TRUCK/UTILITY VAN PICKUP TRUCK/UTILITY VAN		
	0.5 0.5	2/1/2001 2/5/2001 5/19/2001	1940 1505 1945 1744	INJ PDO PDO	MAKING LEFT TURN	S S	PICKUP TRUCK/UTILITY VAN		
088A	0.5 0.5 0.5	2/1/2001 2/5/2001 5/19/2001 6/4/2001	1940 1505 1945 1744 0845	INJ PDO PDO PDO	MAKING LEFT TURN GOING STRAIGHT	S S N	PICKUP TRUCK/UTILITY VAN PICKUP TRUCK/UTILITY VAN		
A880 A880	0.5 0.5 0.5 0.5	2/1/2001 2/5/2001 5/19/2001 6/4/2001	1940 1505 1945 1744 0845 0635	INJ PDO PDO PDO PDO	MAKING LEFT TURN GOING STRAIGHT MAKING LEFT TURN	S S N S	PICKUP TRUCK/UTILITY VAN PICKUP TRUCK/UTILITY VAN PASS CAR/VAN		
088A 088A 088A	0.5 0.5 0.5 0.5	2/1/2001 2/5/2001 5/19/2001 6/4/2001 7/30/2001	1940 1505 1945 1744 0845 0635 1200	PDO PDO PDO PDO PDO PDO	MAKING LEFT TURN GOING STRAIGHT MAKING LEFT TURN MAKING LEFT TURN	S S N S	PICKUP TRUCK/UTILITY VAN PICKUP TRUCK/UTILITY VAN PASS CAR/VAN PICKUP TRUCK/UTILITY VAN		
088A 088A 088A 088A 088A	0.5 0.5 0.5 0.5 0.5 0.5	2/1/2001 2/5/2001 5/19/2001 6/4/2001 7/30/2001 3/1/2002 3/23/2002 7/28/2002	1940 1505 1945 1744 0845 0635 1200 2305 0040	PDO PDO PDO PDO PDO PDO PDO PDO	MAKING LEFT TURN GOING STRAIGHT MAKING LEFT TURN	S N S E S E	PICKUP TRUCK/UTILITY VAN PICKUP TRUCK/UTILITY VAN PASS CAR/VAN PICKUP TRUCK/UTILITY VAN PASS CAR/VAN PASS CAR/VAN PASS CAR/VAN PASS CAR/VAN		
088A 088A 088A 088A	0.5 0.5 0.5 0.5 0.5 0.5 0.5	2/1/2001 2/5/2001 5/19/2001 6/4/2001 7/30/2001 3/1/2002 3/23/2002 7/28/2002 9/16/2002	1940 1505 1945 1744 0845 0635 1200 2305 0040 1933	PDO PDO PDO PDO PDO PDO PDO PDO PDO	MAKING LEFT TURN GOING STRAIGHT MAKING LEFT TURN	S N S E S E S	PICKUP TRUCK/UTILITY VAN PICKUP TRUCK/UTILITY VAN PASS CAR/VAN PICKUP TRUCK/UTILITY VAN PASS CAR/VAN PASS CAR/VAN PASS CAR/VAN PASS CAR/VAN PASS CAR/VAN PASS CAR/VAN		
088A 088A 088A 088A 088A 088A 088A 088A	0.5 0.5 0.5 0.5 0.5 0.5 0.5 0.5 0.5 0.5	2/1/2001 2/5/2001 5/19/2001 6/4/2001 7/30/2001 3/1/2002 3/23/2002 7/28/2002 9/16/2002	1940 1505 1945 1744 0845 0635 1200 2305 0040 1933 1557	PDO PDO PDO PDO PDO PDO PDO PDO PDO PDO	MAKING LEFT TURN GOING STRAIGHT MAKING LEFT TURN	S S N S E S E S N	PICKUP TRUCKUTILITY VAN PICKUP TRUCKUTILITY VAN PASS CARVAN PICKUP TRUCKUTILITY VAN PASS CARVAN		
088A 088A 088A 088A 088A 088A 088A 088A	0.5 0.5 0.5 0.5 0.5 0.5 0.5 0.5 0.5 0.5	2/1/2001 2/5/2001 5/19/2001 6/4/2001 7/30/2001 3/1/2002 7/28/2002 9/16/2002 1/9/2003	1940 1505 1945 1744 0845 0635 1200 2305 0040 1933 1557 0740	PDO PDO PDO PDO PDO PDO PDO PDO PDO PDO	MAKING LEFT TURN GOING STRAIGHT MAKING LEFT TURN	S S N S E S E S N	PICKUP TRUCK/UTILITY VAN PICKUP TRUCK/UTILITY VAN PASS CAR/VAN PICKUP TRUCK/UTILITY VAN PASS CAR/VAN PICKUP TRUCK/UTILITY VAN		
088A 088A 088A 088A 088A 088A 088A 088A	0.5 0.5 0.5 0.5 0.5 0.5 0.5 0.5 0.5 0.5	2/1/2001 2/5/2001 5/19/2001 6/4/2001 7/30/2001 3/1/2002 7/28/2002 9/16/2002 1/9/2003 10/17/2003	1940 1505 1945 1744 0845 0635 1200 2305 0040 1933 1557 0740 2333	PDO PDO PDO PDO PDO PDO PDO PDO PDO PDO	MAKING LEFT TURN GOING STRAIGHT MAKING LEFT TURN	S S N S E S S N E S S N E S S N E S S N E S S N E S S N E S S N E S S N E S S N E S S N E S S S N E S S S N E S S S N E S S S N E S N E S S N E S	PICKUP TRUCK/UTILITY VAN PICKUP TRUCK/UTILITY VAN PASS CAR/VAN PICKUP TRUCK/UTILITY VAN PASS CAR/VAN		
088A 088A 088A 088A 088A 088A 088A 088A	0.5 0.5 0.5 0.5 0.5 0.5 0.5 0.5 0.5 0.5	2/1/2001 2/5/2001 5/19/2001 6/4/2001 3/1/2002 3/23/2002 7/28/2002 9/16/2002 10/16/2002 1/9/2003 10/17/2003	1940 1505 1945 1744 0845 0635 1200 2305 0040 1933 1557 0740 2333 1753	PDO	MAKING LEFT TURN GOING STRAIGHT MAKING LEFT TURN	S S N S E S S N E S S S S	PICKUP TRUCKUTILITY VAN PICKUP TRUCKUTILITY VAN PASS CARVAN PICKUP TRUCKUTILITY VAN PASS CARVAN		
088A 088A 088A 088A 088A 088A 088A 088A	0.5 0.5 0.5 0.5 0.5 0.5 0.5 0.5	2/1/2001 2/5/2001 5/19/2001 7/30/2001 3/1/2002 3/23/2002 9/16/2002 1/9/2003 10/17/2003 10/31/2003 8/23/2002	1940 1505 1945 1744 0845 0635 1200 2305 0040 1933 1557 0740 2333 1753 1635	PDO	MAKING LEFT TURN GOING STRAIGHT MAKING LEFT TURN GOING STRAIGHT	S S N S E S E S N E S S S S S S S S S S	PICKUP TRUCK/UTILITY VAN PICKUP TRUCK/UTILITY VAN PASS CAR/VAN PICKUP TRUCK/UTILITY VAN PASS CAR/VAN PASS CAR/VAN PASS CAR/VAN PASS CAR/VAN PASS CAR/VAN PASS CAR/VAN PICKUP TRUCK/UTILITY VAN PASS CAR/VAN PICKUP TRUCK/UTILITY VAN PASS CAR/VAN PASS CAR/VAN PICKUP TRUCK/UTILITY VAN PICKUP TRUCK/UTILITY VAN		
088A 088A 088A 088A 088A 088A 088A 088A	0.5 0.5 0.5 0.5 0.5 0.5 0.5 0.5	2/1/2001 2/5/2001 5/19/2001 7/30/2001 3/1/2002 3/23/2002 7/28/2002 10/16/2002 1/9/2003 10/17/2003 10/31/2003 12/15/2001	1940 1505 1945 1744 0845 0635 1200 2305 0040 1933 1557 0740 2333 1753 1635 1120	PDO	MAKING LEFT TURN GOING STRAIGHT MAKING LEFT TURN GOING STRAIGHT MAKING LEFT TURN	S S N S E S S N E S S E E	PICKUP TRUCK/UTILITY VAN PICKUP TRUCK/UTILITY VAN PASS CAR/VAN PICKUP TRUCK/UTILITY VAN PASS CAR/VAN PICKUP TRUCK/UTILITY VAN PASS CAR/VAN PASS CAR/VAN PICKUP TRUCK/UTILITY VAN PICKUP TRUCK/UTILITY VAN		
088A 088A 088A 088A 088A 088A 088A 088A	0.5 0.5 0.5 0.5 0.5 0.5 0.5 0.5	2/1/2001 2/5/2001 5/5/2001 6/4/2001 7/30/2001 3/1/2002 9/16/2002 10/16/2002 1/9/2003 10/31/2003 8/23/2002 7/28/2002 1/9/2003	1940 1505 1945 1744 0845 0635 1200 2305 0040 1933 1557 0740 2333 1753 1635 1120 1500	PDO	MAKING LEFT TURN GOING STRAIGHT MAKING LEFT TURN GOING STRAIGHT MAKING LEFT TURN GOING STRAIGHT	S S N S E S S S E E S S E E S S	PICKUP TRUCKUTILITY VAN PICKUP TRUCKUTILITY VAN PASS CARVAN PICKUP TRUCKUTILITY VAN PASS CARVAN PICKUP TRUCKUTILITY VAN PASS CARVAN PASS CARVAN PICKUP TRUCKUTILITY VAN		
088A 088A 088A 088A 088A 088A 088A 088A	0.5 0.5 0.5 0.5 0.5 0.5 0.5 0.5	2/1/2001 2/5/2001 5/19/2001 6/4/2001 7/30/2001 3/1/2002 9/16/2002 1/9/2003 10/17/2003 8/23/2002 12/15/2001 3/23/2002	1940 1505 1945 1744 0845 0635 1200 2305 0040 1933 1557 0740 2333 1753 1635 1120 1500	N	MAKING LEFT TURN GOING STRAIGHT MAKING LEFT TURN GOING STRAIGHT MAKING LEFT TURN GOING STRAIGHT GOING STRAIGHT	S S S S S S S S S S S S S S S S S S S	PICKUP TRUCK/UTILITY VAN PICKUP TRUCK/UTILITY VAN PASS CAR/VAN PICKUP TRUCK/UTILITY VAN PASS CAR/VAN PASS CAR/VAN PASS CAR/VAN PASS CAR/VAN PASS CAR/VAN PASS CAR/VAN PICKUP TRUCK/UTILITY VAN PASS CAR/VAN PICKUP TRUCK/UTILITY VAN PASS CAR/VAN PASS CAR/VAN PASS CAR/VAN		
088A 088A 088A 088A 088A 088A 088A 088A	0.5 0.5 0.5 0.5 0.5 0.5 0.5 0.5 0.5 0.5	2/1/2001 2/5/2001 5/19/2001 6/4/2001 7/30/2001 3/3/2002 7/28/2002 1/9/2003 10/17/2003 10/17/2003 10/17/2003 12/15/2001 1/21/2003 1/21/2002 1/21/2002	1940 1505 1945 1744 0845 0635 1200 2305 0040 1933 1557 0740 2333 1753 1635 1120 1500 0035	INJ PDO	MAKING LEFT TURN GOING STRAIGHT MAKING LEFT TURN GOING STRAIGHT GOING STRAIGHT GOING STRAIGHT GOING STRAIGHT	S S S S S S S S S S S S S S S S S S S	PICKUP TRUCK/UTILITY VAN PICKUP TRUCK/UTILITY VAN PASS CAR/VAN PICKUP TRUCK/UTILITY VAN PASS CAR/VAN PICKUP TRUCK/UTILITY VAN PASS CAR/VAN PASS CAR/VAN PICKUP TRUCK/UTILITY VAN PASS CAR/VAN PASS CAR/VAN PASS CAR/VAN PASS CAR/VAN		
088A 088A 088A 088A 088A 088A 088A 088A	0.5 0.5 0.5 0.5 0.5 0.5 0.5 0.5 0.5 0.5	2/1/2001 2/5/2001 5/19/2001 6/4/2001 7/30/2001 3/1/2002 3/23/2002 1/9/2003 10/16/2002 1/9/2003 10/31/2003 10/31/2003 3/33/2002 1/9/2003 10/31/2003 9/5/2003	1940 1505 1945 1744 0845 0635 1200 2305 0040 1933 1557 0740 2333 1753 1635 1120 0035 1300	PDO	MAKING LEFT TURN GOING STRAIGHT MAKING LEFT TURN MOKING LEFT TURN MOKING LEFT TURN GOING STRAIGHT GOING STRAIGHT GOING STRAIGHT GOING STRAIGHT GOING STRAIGHT GOING STRAIGHT	S S S E S S S E E S N S S E E S N S S E E S N S S E E S N S S E E S N S S E E S N S N	PICKUP TRUCKUTILITY VAN PICKUP TRUCKUTILITY VAN PASS CARVAN PICKUP TRUCKUTILITY VAN PASS CARVAN PICKUP TRUCKUTILITY VAN PASS CARVAN PASS CARVAN PASS CARVAN PASS CARVAN PASS CARVAN PASS CARVAN	N	PASS CAR/VAN
088A 088A 088A 088A 088A 088A 088A 088A	0.5 0.5 0.5 0.5 0.5 0.5 0.5 0.5 0.5 0.5	2/1/2001 2/5/2001 5/19/2001 6/4/2001 7/30/2001 3/12/002 3/3/2002 9/16/2002 9/16/2002 10/16/2002 10/17/2003 10/31/2003	1940 1505 1945 1744 0845 1200 2305 0040 1933 1557 0740 2333 1753 1120 0035 1300 1518	NJ	MAKING LEFT TURN GOING STRAIGHT MAKING LEFT TURN GOING STRAIGHT GOING STRAIGHT GOING STRAIGHT GOING STRAIGHT GOING STRAIGHT GOING STRAIGHT	S	PICKUP TRUCK/UTILITY VAN PICKUP TRUCK/UTILITY VAN PASS CAR/VAN PICKUP TRUCK/UTILITY VAN PASS CAR/VAN PASS CAR/VAN PASS CAR/VAN PASS CAR/VAN PASS CAR/VAN PASS CAR/VAN PICKUP TRUCK/UTILITY VAN PASS CAR/VAN PICKUP TRUCK/UTILITY VAN PASS CAR/VAN	N	PASS CAR/VAN
088A 088A 088A 088A 088A 088A 088A 088A	0.5 0.5 0.5 0.5 0.5 0.5 0.5 0.5 0.5 0.5	2/1/2001 2/5/2001 5/19/2001 6/4/2001 7/30/2001 3/1/2002 3/23/2002 3/23/2002 10/16/2002 10/16/2002 10/31/2003 10/31/2003 8/23/2002 1/21/2003 9/5/2003 2/1/2003 2/1/2003	1940 1505 1945 1744 0845 1200 2305 0040 1933 1557 0740 2333 1635 1120 0035 1300 0035 1300 0035 1300 0035	N	MAKING LEFT TURN GOING STRAIGHT MAKING LEFT TURN GOING STRAIGHT	S   S   N   S   E   S   S   S   E   S   S   E   S   S	PICKUP TRUCK/UTILITY VAN PICKUP TRUCK/UTILITY VAN PASS CAR/VAN PICKUP TRUCK/UTILITY VAN PASS CAR/VAN PICKUP TRUCK/UTILITY VAN PASS CAR/VAN PASS CAR/VAN PASS CAR/VAN PICKUP TRUCK/UTILITY VAN PASS CAR/VAN		
088A 088A 088A 088BA	0.5 0.5 0.5 0.5 0.5 0.5 0.5 0.5 0.5 0.5	2/1/2001 2/1/2001 5/19/2001 6/4/2001 3/13/2002 3/23/2002 9/16/2002 9/16/2002 9/16/2002 10/16/2002 10/16/2002 10/16/2002 12/16/2001 3/23/2002 12/16/2001 1/2/2002 2/1/2002 4/1/2002	1940 1505 1945 1945 0845 00845 1200 2305 0040 1933 1557 0740 2333 1635 1300 0035 1300 0019	N	MAKING LEFT TURN GOING STRAIGHT MAKING LEFT TURN GOING STRAIGHT MAKING LEFT TURN GOING STRAIGHT	S S N S E S S S S S S S S S S S S S S S	PICKUP TRUCKUTILITY VAN PICKUP TRUCKUTILITY VAN PASS CARVAN PICKUP TRUCKUTILITY VAN PASS CARVAN PICKUP TRUCKUTILITY VAN PASS CARVAN PICKUP TRUCKUTILITY VAN PICKUP TRUCKUTILITY VAN PICKUP TRUCKUTILITY VAN PICKUP TRUCKUTILITY VAN PASS CARVAN	N UK	PASS CAR/VAN  PICKUP TRUCK/UTILITY VAN
088A 088A 088A 088A 088A 088A 088A 088A	0.5 0.5 0.5 0.5 0.5 0.5 0.5 0.5 0.5 0.5	2/1/2001 2/15/2001 5/19/2001 6/4/2001 7/30/2001 3/12/002 3/33/2002 9/16/2002 10/16/2002 10/16/2002 10/17/2003 10/31/2003	1940 1505 1945 1945 0635 1200 2305 0040 1933 1753 1120 2333 1753 1120 0035 1300 0035 1300 1518 1537 0019 1949	N	MAKING LEFT TURN GOING STRAIGHT MAKING LEFT TURN GOING STRAIGHT MAKING LEFT TURN GOING STRAIGHT	S	PICKUP TRUCK/UTILITY VAN PICKUP TRUCK/UTILITY VAN PASS CAR/VAN PICKUP TRUCK/UTILITY VAN PASS CAR/VAN PICKUP TRUCK/UTILITY VAN PASS CAR/VAN PASS CAR/VAN PICKUP TRUCK/UTILITY VAN PICKUP TRUCK/UTILITY VAN PICKUP TRUCK/UTILITY VAN PICKUP TRUCK/UTILITY VAN PASS CAR/VAN		
088A 088A 088A 088A 088A 088A 088A 088A	0.5 0.5 0.5 0.5 0.5 0.5 0.5 0.5 0.5 0.5	2/1/2001 2/5/2001 5/19/2001 6/4/2001 7/30/2001 3/1/2002 3/23/2002 3/23/2002 10/16/2002 10/16/2002 10/16/2002 10/16/2002 10/17/2003 10/31/2003 10/31/2003 1/2/5/2001 3/23/2002 1/2/5/2001 3/23/2002 6/1/2003 4/12/2002 1/1/2002 1/1/2002	1940 1505 1945 0635 1200 2305 0740 1933 1557 0740 2333 1635 1120 0035 1518 1530 0019 1949 1949 1949 1949 1525	N	MAKING LEFT TURN GOING STRAIGHT MAKING LEFT TURN GOING STRAIGHT	S   S   S   S   S   S   S   S   S   S	PICKUP TRUCK/UTILITY VAN PICKUP TRUCK/UTILITY VAN PASS CAR/VAN PICKUP TRUCK/UTILITY VAN PASS CAR/VAN PICKUP TRUCK/UTILITY VAN PICKUP TRUCK/UTILITY VAN PICKUP TRUCK/UTILITY VAN PICKUP TRUCK/UTILITY VAN PASS CAR/VAN	UK	PICKUP TRUCK/UTILITY VAN
088A 088A 088A 088BA	0.5 0.5 0.5 0.5 0.5 0.5 0.5 0.5 0.5 0.5	2/1/2001 5/19/2001 5/19/2001 6/4/2001 3/13/2002 9/16/2002 10/16/2002 10/16/2002 10/16/2002 10/16/2002 10/16/2002 12/15/2001 1/2/2003 2/1/2002 12/15/2002 11/1/2002 11/1/2002 11/1/2002 11/1/2002 11/1/2002 11/1/2002 11/1/2002	1940 1505 1945 0635 1200 2305 1507 0740 2335 1557 0740 2333 1557 1120 1500 0035 1120 1500 1518 1518 1530 0019 1949 0435 1525 1810	N	MAKING LEFT TURN GOING STRAIGHT MAKING LEFT TURN GOING STRAIGHT	S S S S S S S S S S S S S S S S S S S	PICKUP TRUCKUTILITY VAN PICKUP TRUCKUTILITY VAN PASS CARVAN PICKUP TRUCKUTILITY VAN PASS CARVAN PICKUP TRUCKUTILITY VAN PASS CARVAN	UK	
088A 088A 088A 088A 088A 088A 088A 088A	0.5 0.5 0.5 0.5 0.5 0.5 0.5 0.5 0.5 0.5	2/1/2001 5/19/2001 6/4/2001 6/4/2001 6/4/2001 6/4/2001 7/30/2001 3/12/002 3/23/2002 10/16/2002 10/16/2002 10/17/2003 10/3/2003 10/3/2003 10/3/2003 10/3/2003 12/15/2001 1/2/2002	1940 1505 1945 1945 1200 0635 1200 0740 1933 1753 1635 1120 0035 1300 1518 1518 1518 1518 1518 1518 1518 15	N	MAKING LEFT TURN GOING STRAIGHT MAKING LEFT TURN GOING STRAIGHT	S   S   S   E   S   S   S   E   S   S	PICKUP TRUCK/UTILITY VAN PICKUP TRUCK/UTILITY VAN PASS CAR/VAN PICKUP TRUCK/UTILITY VAN PASS CAR/VAN PICKUP TRUCK/UTILITY VAN PASS CAR/VAN PICKUP TRUCK/UTILITY VAN PICKUP TRUCK/UTILITY VAN PASS CAR/VAN	UK	PICKUP TRUCK/UTILITY VAN
088A 088A 088A 088A 088A 088A 088A 088A	0.5 0.5 0.5 0.5 0.5 0.5 0.5 0.5 0.5 0.5	2/1/2001 2/5/2001 5/19/2001 6/4/2001 7/30/2001 3/1/2002 3/23/2002 3/23/2002 10/16/2002 10/16/2002 10/16/2002 10/16/2002 10/17/2003 10/31/2003 8/23/2002 11/21/2003 9/5/2003 4/12/2002 6/11/2003 6/1/2003 12/15/2001 12/15/2001 6/1/2003 12/15/2001 12/15/2002 12/15/2002 12/15/2002 12/15/2002 12/15/2002 12/15/2002	1940 1505 1744 0845 0635 0635 0040 1933 1753 1757 0740 2333 1753 1120 1500 0015 1518 1530 0019 1518 1525 1810 0435 1525 1810 2320	N	MAKING LEFT TURN GOING STRAIGHT MAKING LEFT TURN MOKING LEFT TURN MOKING STRAIGHT GOING STRAIGHT	S   S   N   S   S   S   S   S   S   S	PICKUP TRUCKUTILITY VAN PICKUP TRUCKUTILITY VAN PASS CAR/VAN PICKUP TRUCKUTILITY VAN PASS CAR/VAN PICKUP TRUCKUTILITY VAN PASS CAR/VAN	UK	PICKUP TRUCK/UTILITY VAN  PASS CAR/VAN
088A 088A 088A 088A 088A 088A 088A 088A	0.5.5 0.5.6 0.6.6 0.	2/1/2001 5/19/2001 6/4/2001 3/13/2002 9/16/2002 10/16/2002 10/16/2002 10/16/2002 10/16/2002 10/16/2002 10/16/2002 10/16/2002 10/16/2002 10/16/2002 12/16/2003 3/23/2002 12/16/2003 2/16/2003 2/16/2003 2/16/2003 1/16/2003 1/16/2003 1/16/2003 1/16/2003 1/16/2003 1/16/2003 1/16/2003 1/16/2003 1/16/2003 1/16/2003 1/16/2003 1/16/2003 1/16/2003 1/16/2003	1940 1505 1945 1945 1744 0845 1200 2305 0040 1933 1557 1635 1635 1300 0035 1300 0049 1518 1518 1530 0049 1548 1559 1548 1559 1549 1549 1549 1549 1549 1549 1549	N	MAKING LEFT TURN GOING STRAIGHT MAKING LEFT TURN GOING STRAIGHT MAKING LEFT TURN GOING STRAIGHT	S   S   S   S   S   S   S   S   S   S	PICKUP TRUCKUTILITY VAN PICKUP TRUCKUTILITY VAN PASS CARVAN PICKUP TRUCKUTILITY VAN PASS CARVAN PICKUP TRUCKUTILITY VAN PASS CARVAN	UK	PICKUP TRUCK/UTILITY VAN
088A 088A	0.5 0.5 0.5 0.5 0.5 0.5 0.5 0.5 0.5 0.5	2/1/2001 5/19/2001 6/4/2001 6/4/2001 6/4/2001 7/30/2001 3/12/002 3/23/2002 9/16/2002 10/16/2002 10/16/2002 10/16/2002 12/15/2001 10/2/2003 10/3/2003 10/3/2003 10/3/2003 10/3/2003 10/3/2003 12/15/2001 1/21/2002	1940 1505 1744 0845 0635 1200 2305 0040 1933 11557 0740 2333 1635 1120 0035 1518 1530 0019 1949 0435 1525 1525 1525 1520 1320 1320 1320 1320 1320 1320 1320 13	N	MAKING LEFT TURN GOING STRAIGHT MAKING LEFT TURN MOKING LEFT TURN MOKING LEFT TURN GOING STRAIGHT COING STRAIGHT CHANGING LEFT TURN WEAVING	S   S   S   S   S   S   S   S   S   S	PICKUP TRUCK/UTILITY VAN PICKUP TRUCK/UTILITY VAN PASS CAR/VAN PICKUP TRUCK/UTILITY VAN PASS CAR/VAN	UK	PICKUP TRUCK/UTILITY VAN  PASS CAR/VAN
088A 088A 088A 088BA	0.5 0.5 0.5 0.5 0.5 0.5 0.5 0.5 0.5 0.5	2/1/2001 5/19/2001 5/19/2001 6/4/2001 7/30/2001 3/12/2002 9/16/2002 10/16/2002 10/16/2002 10/16/2002 10/16/2002 10/16/2002 10/16/2002 10/16/2002 10/16/2003 10/17/2003 10/17/2002 10/16/2003 10/17/2002 10/16/2003 10/17/2002 10/17/200	1940 1505 1744 0845 0635 0635 11200 2306 0040 0740 1557 0740 0035 11200 0035 11500 0035 11500 0049 1949 1949 1526 1810 2320 1108 2320 2320 2320 1108 2320 2320 2320 2320 2320 2320 2320 23	N	MAKING LEFT TURN GOING STRAIGHT MAKING LEFT TURN MOKING LEFT TURN MOKING LEFT TURN MOKING LEFT TURN GOING STRAIGHT	S   S   S   S   S   S   S   S   S   S	PICKUP TRUCKUTILITY VAN PICKUP TRUCKUTILITY VAN PASS CARVAN PICKUP TRUCKUTILITY VAN PASS CARVAN PICKUP TRUCKUTILITY VAN PASS CARVAN	UK	PICKUP TRUCK/UTILITY VAN  PASS CAR/VAN
088A 088A 088A 088A 088A 088A 088A 088A 088A 088A 088A 088A 088A 088A 088A 088A 088A 088A 088A 088A	0.5 0.5 0.5 0.5 0.5 0.5 0.5 0.5 0.5 0.5	2/1/2001 2/15/2001 5/19/2001 6/4/2001 6/4/2001 3/1/2002 3/3/2002 3/3/2002 9/16/2002 10/16/2002 10/16/2002 10/17/2003 10/3/12/003 10/3/12/003 10/3/12/003 10/3/2003 10/3/2003 10/3/2003 12/15/2001 12/15/2002 12/15/2002 12/15/2002 12/15/2002 12/15/2002 12/15/2002 12/15/2002 12/15/2002 12/15/2002 13/16/2003 13/16/2003 13/16/2003 13/16/2003 13/16/2003 13/16/2003 13/16/2003 13/16/2003 13/16/2003 13/16/2003 13/16/2003 13/16/2003 13/16/2003	1940 1505 1744 0845 0635 0635 0740 2305 0740 2333 1557 0740 2333 1635 1120 0035 1300 0019 1518 1530 0019 1549 1525 1810 1320 1320 1320 1320 1320 1320 1320 13	N	MAKING LEFT TURN GOING STRAIGHT MAKING LEFT TURN MOKING LEFT TURN MOKING LEFT TURN GOING STRAIGHT COING STRAIGHT CHANGING LEFT TURN WEAVING	S   S   S   S   S   S   S   S   S   S	PICKUP TRUCK/UTILITY VAN PICKUP TRUCK/UTILITY VAN PASS CAR/VAN PICKUP TRUCK/UTILITY VAN PASS CAR/VAN	UK	PICKUP TRUCK/UTILITY VAN  PASS CAR/VAN

Description	m	on (	date time	sev	serial lo	ocation	road desc	vehicles	contour	condition	lighting	weather	limit	event 1
Dec.														
DATE   DEPTITION OF DEPTITION   DATE   STREET PROPERTY   DATE   STREE			6/20/2003 215	DDO	058509									
Dec.   100														
DEADLE   DESCRIPTION   DESCR														
DAY   DAY														
Description														
DATE														
Dec   Dec														
BAA.   0.05   19779001   110   100   19875   100   21   170900   21														
BAA   GO   AVADOR (SES   D. PRODO DE   AT REPRESCRICIA   D. PREADOR COLLEGE   D. AVADOR   D. AVADOR														
DATE														
Dear												NONE		
Deal														
DAMA														
BASK   GEST   1/62/001   1/62   POP   1/62   POP   P														
DAME														
DATA														
DAMA														SIDESWIPE SAME DIRECTION
DATE														
DAM														
Dear														SIDESWIPE OPPOSITE DIRECTION
DAMA   0.29   227   2000   728   PM   101193   107	A	0.67					NON-INTERSECTION URBAN							INVOLVING OTHER OBJECT
DAR														
GRAAL   0.71   298/2003   1656   POD   10147   DN   NON-INTERSECTION IRSAN   2   STRAGGHT CHALVEL, DWY   DAVIGHT   NONE   30   REAR-RIND   108/AB   2   STRAGGHT CHALVEL   DWY   DAVIGHT   NONE   30   REAR-RIND   108/AB   2   STRAGGHT CHALVEL   DWY   DAVIGHT   NONE   30   REAR-RIND   108/AB   2   STRAGGHT CHALVEL   DWY   DAVIGHT   NONE   30   REAR-RIND   108/AB   2   STRAGGHT CHALVEL   DWY   DAVIGHT   NONE   30   REAR-RIND   108/AB   2   STRAGGHT CHALVEL   DWY   DAVIGHT   NONE   30   REAR-RIND   108/AB   2   STRAGGHT CHALVEL   DWY   DAVIGHT   NONE   30   REAR-RIND   108/AB   2   STRAGGHT CHALVEL   DWY   DAVIGHT   NONE   30   REAR-RIND   108/AB   2   STRAGGHT CHALVEL   DWY   DAVIGHT   NONE   30   REAR-RIND   108/AB   2   STRAGGHT CHALVEL   DWY   DAVIGHT   NONE   30   REAR-RIND   108/AB   2   STRAGGHT CHALVEL   DWY   DAVIGHT   NONE   30   REAR-RIND   108/AB   2   STRAGGHT CHALVEL   DWY   DAVIGHT   NONE   30   REAR-RIND   108/AB   2   STRAGGHT CHALVEL   DWY   DAVIGHT   NONE   30   REAR-RIND   108/AB   2   STRAGGHT CHALVEL   DWY   DAVIGHT   NONE   30   REAR-RIND   108/AB   2   STRAGGHT CHALVEL   DWY   DAVIGHT   NONE   30   REAR-RIND   108/AB   2   STRAGGHT CHALVEL   DWY   DAVIGHT   NONE   30   REAR-RIND   108/AB   2   STRAGGHT CHALVEL   DWY   DAVIGHT   NONE   30   REAR-RIND   108/AB   2   STRAGGHT CHALVEL   DWY   DAVIGHT   NONE   30   REAR-RIND   108/AB   2   STRAGGHT CHALVEL   DWY   DAVIGHT   NONE   30   REAR-RIND   108/AB   2   STRAGGHT CHALVEL   DWY   DAVIGHT   NONE   30   REAR-RIND   108/AB   2   STRAGGHT CHALVEL   DWY   DAVIGHT   NONE   30   REAR-RIND   108/AB   2   STRAGGHT CHALVEL   DWY   DAVIGHT   NONE   30   REAR-RIND   108/AB   2   STRAGGHT CHALVEL   DWY   DAVIGHT   NONE   30   REAR-RIND   108/AB   2   STRAGGHT CHALVEL   DWY   DAVIGHT   NONE   30   REAR-RIND   108/AB   2   STRAGGHT CHALVEL   DWY   DAVIGHT   NONE   30   REAR-RIND   108/AB   2   STRAGGHT CHALVEL   DWY   DAVIGHT   NONE   30   REAR-RIND   108/AB   2   STRAGGHT CHALVEL   DWY   DAVIGHT   NONE   30   REAR-RIND   108/AB   2   STRAGGHT CHALVEL   D														LIGHT/UTILITY POLE
DAMA	Α	0.7						2	STRAIGHT ON-LEVEL			SNOW/SLEET/HAIL		
DAMA	A	0.71						2	STRAIGHT ON-LEVEL	WET	DAYLIGHT	NONE	30	REAR-END
GBAB.   0.772   09/2002   1437   PPO   02/174   ON   AT DRIVEWAY ACCESS   2   STRAGHT ONLEVEL   DWY   DANLIGHT   NOVE   30   REAR-RID   NOVE   10   REAR-RID   NOVE   NOV	A	0.71					NON-INTERSECTION URBAN				DAYLIGHT	NONE	25	SIDESWIPE SAME DIRECTION
DRAIN   0.72   1077/2010   1918   10.1   10797   10.1														
1986   0.72   678-0002   251   INL   05599   ON   NON-INTERSECTION URBAN   2   STRAGHT ONLEVEL   DIV			10/7/2001 015	3 INJ	107878 C	N								
Design			6/18/2002 230	1 INJ	063999 C	ON								
DRAIL														
Dear														
BBSA   0.73   34/22/031   DEO   DE														
B88A   0.73   4702001   1410   PDO   34081   ON   AT DRIVEWAY ACCESS   2   STRAIGHT ON GRADE   WET														PEDESTRIAN (ALL OTHER)
DBBA														
DBBA														
B88A   0.73   A1/22003 [252] PDD   033133   ON   NON-INTERSECTION URBAN   2   STRAIGHT ON-LEVEL   DRY   DAYLIGHT   NONE   30   REAR-END   088A   0.73   75/2003   DRO   10353   ON   INTERSECTION READ   2   STRAIGHT ON-LEVEL   DRY   DARKLIGHTED   NONE   30   SIDESWIPE OPPOSIT   0.73   71/18/2001   0.73   0.74   0.74   0.75														
DB8A														
088A   0.73   176/2001 03315   DN   INTERSECTION RELATED   2   STRAIGHT ONLEVEL   DRY   DARK-LIGHTED   NONE   30   SIDESWIPE OPPOSITED   DAY   176/2002 0745   DPD   003315   DN   AT DRIVEWAY ACCESS   2   STRAIGHT ONLEVEL   DRY   DARK-LIGHTED   NONE   UK LIGHT/UTILITY POLE   DRY   DARK-LIGHTED   NONE   UK STRAIGHT ONLEVEL   DRY   DAYLIGHT   NONE   UK STRAIGHT ONLEVEL   DRY   DAKK-LIGHTED   NONE   UK STRAIGHT ONLEVEL   DRY   DAKK-LI														
088A   0.73   1762001 09353   PO   004552   OFF RIGHT   NON-INTERSECTION URBAN   1   STRAIGHT ON-LEVEL   CY   DAYL-GHTE   NONE   UK   LIGHT/UTILITY POLE   088A   0.74   2762002   2000   PO   016437   ON   AT DRIVEWAY ACCESS   STRAIGHT ON-LEVEL   DRY   DARK-LIGHTED   NONE   10   BROADSIDE   088A   0.74   3762002   2000   PO   016437   ON   AT DRIVEWAY ACCESS   STRAIGHT ON-LEVEL   DRY   DARK-LIGHTED   NONE   10   BROADSIDE   088A   0.74   3762002   0.75														SIDESWIPE OPPOSITE DIRECTION
088A   0.74   21/2020/2009 PDO 193318   DN   AT DRIVEWAY ACCESS   2 STRAIGHT ON-LEVEL   DRY   DARKLIGHTED   NONE   35   BROADSDIDE   088A   0.74   31/5200/2009 PDO 19437   DN   AT DRIVEWAY ACCESS   2 STRAIGHT ON-LEVEL   DRY   DAYLIGHT   NONE   30   REAR-END   088A   0.74   31/5200/2001   1530   PDO 1056617   ON   NON-INTERSECTION RELATED   2 STRAIGHT ON-LEVEL   DRY   DAYLIGHT   NONE   35   REAR-END   088A   0.74   31/52001   10715   PDO 108750/2   ON   INTERSECTION RELATED   2 STRAIGHT ON-LEVEL   DRY   DAYLIGHT   NONE   UK   REAR-END   088A   0.74   31/52001   1230   PDO 109747   ON   NON-INTERSECTION RELATED   2 STRAIGHT ON-LEVEL   DRY   DAYLIGHT   NONE   UK   REAR-END   088A   0.74   31/52001   1230   PDO 109747   ON   NON-INTERSECTION RELATED   2 STRAIGHT ON-LEVEL   DRY   DAYLIGHT   NONE   UK   REAR-END   088A   0.74   12/52002   1810   PDO 101547   OFF REAR-END   CONTINUES   DRY   DAYLIGHT   NONE   UK   REAR-END   088A   0.74   12/52002   1810   PDO 101547   OFF REAR-END   CONTINUES   DRY   DAYLIGHT   NONE   UK   REAR-END   088A   0.75   91/52002   2006   PDO 103715   ON   AT INTERSECTION   2 STRAIGHT ON-LEVEL   DRY   DAYLIGHT   NONE   STRAIG														
088A   0.74   3152002   2000   PDO   018437   ON   AT DRIVEWAY ACCESS   2 STRAIGHT ON-LEVEL   DRY   DAYLIGHT   NONE   10   RROADSIDE   088A   0.74   3152002   1450   PDO   056617   ON   NON-INTERSECTION URBAN   3 STRAIGHT ON-LEVEL   DRY   DAYLIGHT   NONE   35   REAR-END   088A   0.74   8732001   1250   PDO   056617   ON   NON-INTERSECTION URBAN   2 STRAIGHT ON-LEVEL   DRY   DAYLIGHT   NONE   UK   REAR-END   088A   0.74   8732001   1250   PDO   056717   ON   FROM														
088A   0.74   46/2001   1530   PDO   022864   ON   INTERSECTION RELATED   2   STRAIGHT ON-LEVEL   DRY   DAYLIGHT   NONE   30   REAR-END   088A   0.74   66/2001   1530   PDO   087902   ON   INTERSECTION RELATED   2   STRAIGHT ON-CRADE   DRY   DAYLIGHT   NONE   UK   REAR-END   088A   0.74   9/2001   1030   PDO   087902   ON   INTERSECTION RELATED   2   STRAIGHT ON-CRADE   DRY   DAYLIGHT   NONE   UK   REAR-END   088A   0.74   9/2002   1530   PDO   07175   ON   ON-INTERSECTION RELATED   2   STRAIGHT ON-CRADE   DRY   DAYLIGHT   NONE   UK   REAR-END   088A   0.74   2/28/2002   215   PDO   107157   ON   ON-INTERSECTION RELATED   2   STRAIGHT ON-LEVEL   DRY   DAYLIGHT   NONE   UK   REAR-END   088A   0.74   2/28/2002   215   PDO   107157   ON   ON-INTERSECTION RELATED   2   STRAIGHT ON-LEVEL   DRY   DARK-LIGHTED   NONE   UK   REAR-END   088A   0.75														
088A   0.74   8/32001   1430   PDO   056617   ON   NON-INTERSECTION URBAN   3   STRAIGHT ON-LEVEL   DRY   DAYLIGHT   NONE   35   REAR-END   088A   0.74   9/32001   1230   PDO   094719   ON   NON-INTERSECTION URBAN   2   STRAIGHT ON-LEVEL   DRY   DAYLIGHT   NONE   35   REAR-END   088A   0.74   1/22002   1810   PDO   094719   ON   NON-INTERSECTION URBAN   2   STRAIGHT ON-LEVEL   DRY   DAYLIGHT   NONE   35   REAR-END   088A   0.74   1/22002   2315   PDO   017275   ON   NON-INTERSECTION URBAN   2   STRAIGHT ON-LEVEL   DRY   DARK-LIGHTED   NONE   10   REAR-END   088A   0.74   7/72001   0000   PDO   096777   OFF RIGHT   INTERSECTION URBAN   2   STRAIGHT ON-LEVEL   DRY   DARK-LIGHTED   SNOW/SILEET/HALL   35   APPROACH TURN   088A   0.75   9/132002   2206   PDD   019375   ON   AT INTERSECTION URBAN   2   STRAIGHT ON-LEVEL   DRY   DARK-LIGHTED   NONE   35   APPROACH TURN   088A   0.75   9/132002   2206   PDD   019375   ON   AT INTERSECTION   2   STRAIGHT ON-LEVEL   DRY   DARK-LIGHTED   NONE   35   OTHER NON-COLLIS   ORSA   0.75   9/132002   2006   PDD   019375   ON   AT INTERSECTION   2   STRAIGHT ON-LEVEL   DRY   DARK-LIGHTED   NONE   35   BROADSIDE   088A   0.75   9/12/2001   0565   PDD   019375   ON   AT INTERSECTION   2   STRAIGHT ON-LEVEL   DRY   DARK-LIGHTED   NONE   35   BROADSIDE   088A   0.75   9/12/2001   0565   PDD   019375   ON   AT INTERSECTION   2   STRAIGHT ON-LEVEL   DRY   DARK-LIGHTED   NONE   35   BROADSIDE   088A   0.75   9/12/2001   0365   PDD   019375   ON   AT INTERSECTION   2   STRAIGHT ON-LEVEL   DRY   DARK-LIGHTED   NONE   35   BROADSIDE   088A   0.75   9/12/2001   0364   ON   AT INTERSECTION   2   STRAIGHT ON-LEVEL   DRY   DARK-LIGHTED   NONE   35   BROADSIDE   088A   0.75   9/12/2001   0364   ON   AT INTERSECTION   2   STRAIGHT ON-LEVEL   DRY   DARK-LIGHTED   NONE   35   BROADSIDE   088A   0.75   1/2/2001   0364   ON   AT INTERSECTION   2   STRAIGHT ON-LEVEL   DRY   DARK-LIGHTED   NONE   35   BROADSIDE   088A   0.75   1/2/2001   0364   ON   AT INTERSECTION   2   STRAIGHT ON-LEVEL   DRY   DAY														
088A   0.74   91/32001   1231   PDO   087502   ON   INTERSECTION RELATED   2   STRAIGHT ON-GRADE   DRY   DAYLIGHT   NONE   UK   REAR-END   088A   0.74   91/20/2002   1810   PDO   001471   OTF RIGHT   AT DRIVEWAY ACCESS   2   STRAIGHT ON-LEVEL   DRY   DARKLIGHTED   NONE   10   REAR-END   088A   0.74   71/20/2002   2815   PDO   1017275   ON   NON-INTERSECTION RELATED   1   STRAIGHT ON-LEVEL   DRY   DARKLIGHTED   NONE   10   REAR-END   088A   0.74   77/7001   0000   PDO   089577   OFF RIGHT   INTERSECTION RELATED   1   STRAIGHT ON-GRADE   DRY   DARKLIGHTED   NONE   35   LIGHTUTILITY POLE   088A   0.75   91/32002   2026   PDO   103715   ON   AT INTERSECTION   2   STRAIGHT ON-LEVEL   DRY   DARKLIGHTED   NONE   35   UGHTUTILITY POLE   088A   0.75   91/32002   2026   PDO   103715   ON   AT INTERSECTION   2   STRAIGHT ON-LEVEL   DRY   DAYLIGHT   NONE   35   BROADSIDE   088A   0.75   91/32002   0700   PDO   10981   ON   AT INTERSECTION   2   STRAIGHT ON-LEVEL   DRY   DAYLIGHT   NONE   35   BROADSIDE   088A   0.75   91/32002   0700   PDO   101981   ON   AT INTERSECTION   2   STRAIGHT ON-LEVEL   DRY   DAYLIGHT   NONE   35   BROADSIDE   088A   0.75   22/52002   0730   PDO   104191   ON   AT INTERSECTION   2   STRAIGHT ON-LEVEL   DRY   DARKLIGHTED   NONE   35   BROADSIDE   088A   0.75   22/52002   0730   PDO   004419   ON   AT INTERSECTION   2   STRAIGHT ON-LEVEL   DRY   DARKLIGHTED   NONE   35   BROADSIDE   088A   0.75   22/52002   0730   PDO   004419   ON   AT INTERSECTION   2   STRAIGHT ON-LEVEL   DRY   DARKLIGHTED   NONE   35   BROADSIDE   088A   0.75   12/52002   0730   PDO   004419   ON   AT INTERSECTION   2   STRAIGHT ON-LEVEL   DRY   DARKLIGHTED   NONE   35   BROADSIDE   088A   0.75   12/52002   0730   PDO   004419   ON   AT INTERSECTION   2   STRAIGHT ON-LEVEL   DRY   DARKLIGHTED   NONE   35   BROADSIDE   088A   0.75   12/52002   0730   PDO   004419   ON   AT INTERSECTION   2   STRAIGHT ON-LEVEL   DRY   DARKLIGHTED   NONE   35   BROADSIDE   088A   0.75   13/52003   1433   PDO   05516   ON   AT INTERSECTION   2														
088A   0.74   19/2000   1810 POD   094719   0N   NON-INTERSECTION URBAN   2 STRAIGHT ON-LEVEL   DRY   DARK-LIGHTED   NONE   13 REAR-END   088A   0.74   12/2000   2151 POD   017275   0N   NON-INTERSECTION URBAN   2 STRAIGHT ON-LEVEL   SNOWY   DARK-LIGHTED   SNOW/SLEET/HAIL   35 APPROACH TURN   088A   0.74   77/2001   1000 POD   09870 POF RIGHT   INTERSECTION RELATED   1 STRAIGHT ON-LEVEL   DRY   DARK-LIGHTED   NONE   35 ILGHT/TUTI/UT POLE   088A   0.75   91/32002   2206 POD   103715   0N   AT INTERSECTION   2 STRAIGHT ON-LEVEL   DRY   DARK-LIGHTED   NONE   35 ILGHT/TUTI/UT POLE   088A   0.75   91/32000   2500 POD   03715   0N   AT INTERSECTION   2 STRAIGHT ON-LEVEL   DRY   DARK-LIGHTED   NONE   35 BROADSIDE   088A   0.75   81/12001   1945 POD   087352   0N   AT INTERSECTION   2 STRAIGHT ON-LEVEL   DRY   DAYLIGHT   NONE   35 BROADSIDE   088A   0.75   91/2000   1650 POD   10981   0N   AT INTERSECTION   2 STRAIGHT ON-LEVEL   DRY   DAYLIGHT   NONE   35 BROADSIDE   088A   0.75   12/4/2001   1740 POD   129075   0N   AT INTERSECTION   2 STRAIGHT ON-LEVEL   DRY   DARK-LIGHTED   NONE   35 BROADSIDE   088A   0.75   12/4/2001   1740 POD   129075   0N   AT INTERSECTION   2 STRAIGHT ON-LEVEL   DRY   DARK-LIGHTED   NONE   35 BROADSIDE   088A   0.75   12/4/2001   1740 POD   129075   0N   AT INTERSECTION   2 STRAIGHT ON-LEVEL   DRY   DARK-LIGHTED   NONE   35 BROADSIDE   088A   0.75   12/4/2001   1740 POD   129075   0N   AT INTERSECTION   2 STRAIGHT ON-GRADE   DRY   DARK-LIGHTED   NONE   35 BROADSIDE   088A   0.75   12/4/2001   1740 POD   129075   0N   AT INTERSECTION   2 STRAIGHT ON-LEVEL   DRY   DARK-LIGHTED   NONE   35 BROADSIDE   088A   0.75   12/4/2000   1740 POD   129075   0N   AT INTERSECTION   2 STRAIGHT ON-LEVEL   DRY   DAYLIGHT   NONE   35 BROADSIDE   088A   0.75   12/4/2000   1740 POD   129075   0N   AT INTERSECTION   2 STRAIGHT ON-LEVEL   DRY   DAYLIGHT   NONE   35 BROADSIDE   088A   0.75   12/4/2000   1740 POD   129075   0N   AT INTERSECTION   2 STRAIGHT ON-LEVEL   DRY   DAYLIGHT   NONE   35 BROADSIDE   088A   0.7														
088A   0.74   12022002   1810   POD   001547   OFF RIGHT   AT DRIVEWAY ACCESS   2 STRAIGHT ON-LEVEL   DRY   DARK-LIGHTED   NONE   10   REAR-END   088A   0.74   2282002   2315   POD   017275   ON   NON-INTERSECTION URBAN   2 STRAIGHT ON-LEVEL   SNOWY   DARK-LIGHTED   NONE   35   LIGHT/DILITY POLE   088A   0.75   9132002   2026   POD   103715   ON   AT INTERSECTION RELATED   1 STRAIGHT ON-LEVEL   DRY   DARK-LIGHTED   NONE   35   LIGHT/DILITY POLE   088A   0.75   30302001   1750   POD   028906   ON   AT INTERSECTION   2 STRAIGHT ON-LEVEL   DRY   DAYLIGHT   NONE   35   BROADSIDE   088A   0.75   9132001   1750   POD   028906   ON   AT INTERSECTION   2 STRAIGHT ON-LEVEL   DRY   DAYLIGHT   NONE   35   BROADSIDE   088A   0.75   91212001   1850   POD   028906   ON   AT INTERSECTION   2 STRAIGHT ON-LEVEL   DRY   DAYLIGHT   NONE   35   BROADSIDE   088A   0.75   10242001   1740   POD   129075   ON   AT INTERSECTION   2 STRAIGHT ON-LEVEL   DRY   DARK-LIGHTED   NONE   35   BROADSIDE   088A   0.75   10242002   2200   INX   192075   ON   AT INTERSECTION   2 STRAIGHT ON-GRADE   DRY   DARK-LIGHTED   NONE   35   BROADSIDE   088A   0.75   10242002   2200   INX   193620   ON   AT INTERSECTION   2 STRAIGHT ON-GRADE   DRY   DARK-LIGHTED   NONE   35   BROADSIDE   088A   0.75   10242002   2200   INX   193620   ON   AT INTERSECTION   2 STRAIGHT ON-GRADE   SNOWY   DAYLIGHT   NONE   UK BROADSIDE   088A   0.75   10242003   0882   INX   128452   ON   AT INTERSECTION   2 STRAIGHT ON-GRADE   DRY   DARK-LIGHTED   NONE   UK BROADSIDE   088A   0.75   10242003   0882   INX   128452   ON   AT INTERSECTION   2 STRAIGHT ON-LEVEL   DRY   DAYLIGHT   NONE   UK BROADSIDE   088A   0.75   10242003   0882   INX   128452   ON   AT INTERSECTION   2 STRAIGHT ON-GRADE   DRY   DAYLIGHT   NONE   UK BROADSIDE   088A   0.75   10242003   0884										DRY				
088A   0.74   772001   0000   POD   0007   POD   0007   POD   0000   POD   0009											DAYLIGHT			
088A   0.75   1772001   0000   PDO   069577   OFF RIGHT   INTERSECTION   1 STRAIGHT ON-GRADE   DRY   DARK-LIGHTED   NONE   35   LIGHT/ILITY POLE   DRY   DARK-LIGHTED   NONE   35   LIGHT/ILITY POLE   DRY   DARK-LIGHTED   NONE   35   DRAF														
0.75   9/13/2002   2206   PDO   103715   ON   AT INTERSECTION   2   STRAIGHT ON-LEVEL   DRY   DAYLIGHT   NONE   35   OTHERS   O														
0.75   3/30/2001   1750   POD   0.29996   ON   AT INTERSECTION   2   STRAIGHT ONLEVEL   DRY   DAYLIGHT   NONE   35   BROADSIDE   0.884   0.75   81/12/2001   1945   POD   0.87352   ON   AT INTERSECTION   2   STRAIGHT ONLEVEL   DRY   DAYLIGHT   NONE   35   BROADSIDE   0.884   0.75   9/21/2001   1740   POD   129075   ON   AT INTERSECTION   2   STRAIGHT ONLEVEL   DRY   DAYLIGHT   NONE   35   BROADSIDE   0.884   0.75   12/2/2001   1740   POD   129075   ON   AT INTERSECTION   2   STRAIGHT ONLEVEL   DRY   DAYRLIGHTED   NONE   35   BROADSIDE   0.884   0.75   12/2/2001   0.730   POD   0.04419   ON   AT INTERSECTION   2   STRAIGHT ONLEVEL   DRY   DAYRLIGHTED   NONE   UK   BROADSIDE   0.884   0.75   12/2/2002   0.892   DRY   DAYRLIGHTED   NONE   UK   BROADSIDE   0.884   0.75   12/2/2002   0.892   DRY   DAYRLIGHTED   NONE   UK   BROADSIDE   0.884   0.75   12/2/2003   0.892   DRY   DAYRLIGHTED   NONE   UK   BROADSIDE   0.884   0.75   12/2/2003   0.892   DRY   DAYRLIGHTED   NONE   UK   BROADSIDE   0.884   0.75   12/2/2003   0.892   DRY   DAYRLIGHTED   NONE   UK   BROADSIDE   0.884   0.75   12/2/2003   0.892   DRY   DAYRLIGHTED   NONE   UK   BROADSIDE   0.884   0.75   12/2/2003   0.892   DRY   DAYRLIGHTED   NONE   UK   BROADSIDE   0.884   0.75   0.872   DRYRLIGHTED   D														
088A   0.75   8/11/2001   1956   PDO   087352   ON   AT INTERSECTION   2   STRAIGHT ON-LEVEL   DRY   DAYLLIGHT   NONE   35   BROADSIDE														
Dear														
0.75   12/4/2001   1740   PDO   129075   ON														
DRIAN   0.75   2/25/2002   0730   PDO   004419   ON														
088A   0.75   12/27/2002   2200   INJ   137620   ON   AT INTERSECTION   2   STRAIGHT ON-LEVEL   DRY   DARK-LIGHTED   NONE   35   BROADSIDE   OR   OR   OR   OR   OR   OR   OR   O														
0.75   0.75														
088A   0.75   11/8/2003   1143   PDO   105518   ON   AT INTERSECTION   2   STRAIGHT ON-GRADE   DRY   DAYLIGHT   NOME   35   BROADSIDE   088A   0.75   8/18/2002   016   INJ   083126   ON   AT INTERSECTION   3   STRAIGHT ON-GRADE   DRY   DARK-LIGHTED   NONE   UK   HEAD-ON   088A   0.75   12/31/2003   22/0   INJ   129702   ON   AT INTERSECTION   2   STRAIGHT ON-LEVEL   DRY   DARK-LIGHTED   NONE   40   HEAD-ON   088A   0.75   5/26/2001   02/0   PDO   055478   ON   AT INTERSECTION   2   STRAIGHT ON-LEVEL   DRY   DARK-LIGHTED   NONE   35   REAR-END   088A   0.75   6/16/2001   12/17   INJ   063294   ON   AT INTERSECTION   2   STRAIGHT ON-LEVEL   DRY   DAYLIGHT   NONE   35   REAR-END   088A   0.75   6/16/2001   12/17   INJ   063294   ON   AT INTERSECTION   2   STRAIGHT ON-LEVEL   DRY   DAYLIGHT   NONE   35   REAR-END   088A   0.75   8/26/2001   230   POO   08305   ON   AT INTERSECTION   2   STRAIGHT ON-LEVEL   DRY   DAYLIGHT   NONE   35   REAR-END   088A   0.75   8/26/2001   13/5   INJ   090357   ON   INTERSECTION   2   STRAIGHT ON-LEVEL   DRY   DAYLIGHT   NONE   35   REAR-END   088A   0.75   12/2/2001   13/5   INJ   090357   ON   INTERSECTION   2   STRAIGHT ON-LEVEL   DRY   DAYLIGHT   NONE   088A   0.75   12/2/2001   13/5   INJ   090357   ON   INTERSECTION   2   STRAIGHT ON-LEVEL   DRY   DAYLIGHT   NONE   35   REAR-END   088A   0.75   12/2/2001   15/0   PDO   12/2734   ON   AT INTERSECTION   2   STRAIGHT ON-LEVEL   DRY   DAYLIGHT   NONE   35   REAR-END   088A   0.75   13/2/2002   13/0   PDO   13/2/2001   13/0   ON   AT INTERSECTION   2   STRAIGHT ON-LEVEL   DRY   DAYLIGHT   NONE   35   REAR-END   088A   0.75   13/2/2002   13/0   PDO   13/2/26   ON   AT INTERSECTION   2   STRAIGHT ON-LEVEL   DRY   DAYLIGHT   NONE   35   REAR-END   088A   0.75   13/2/2002   13/0   PDO   13/2/26   ON   AT INTERSECTION   2   STRAIGHT ON-GRADE   DRY   DAYLIGHT   NONE   35   REAR-END   088A   0.75   13/2/2002   13/0   PDO   13/2/2002   13/0   ON   AT INTERSECTION   2   STRAIGHT ON-LEVEL   DRY   DAYLIGHT   NONE   35   REAR-END   088A   0.7														
D88A														
D88A														
D88A   0.75   5/26/2001   0201   PDO   055478   ON   AT INTERSECTION   2 STRAIGHT ON-LEVEL   DRY   DAYLIGHT   NONE   35 REAR-END   088A   0.75   7/28/2001   1900   PDO   080218   ON   AT INTERSECTION   2 STRAIGHT ON-LEVEL   DRY   DAYLIGHT   NONE   35 REAR-END   088A   0.75   7/28/2001   1900   PDO   080218   ON   AT INTERSECTION   2 STRAIGHT ON-LEVEL   UNKNOWN   DAYLIGHT   NONE   35 REAR-END   088A   0.75   8/5/2001   0320   PDO   083005   ON   AT INTERSECTION   2 STRAIGHT ON-LEVEL   UNKNOWN   DAYLIGHT   NONE   UK REAR-END   088A   0.75   11/17/2001   1011   PDO   122734   ON   AT INTERSECTION   2 STRAIGHT ON-LEVEL   DRY   DAYLIGHT   NONE   UK REAR-END   088A   0.75   11/17/2001   1011   PDO   122734   ON   AT INTERSECTION   2 STRAIGHT ON-LEVEL   DRY   DAYLIGHT   NONE   35 REAR-END   088A   0.75   12/9/2001   1500   PDO   132226   ON   AT INTERSECTION   2 STRAIGHT ON-GRADE   DRY   DAYLIGHT   NONE   35 REAR-END   088A   0.75   13/30/2002   1510   INJ   002310   ON   AT INTERSECTION   2 STRAIGHT ON-GRADE   DRY   DAYLIGHT   NONE   35 REAR-END   088A   0.75   3/8/2002   0909   PDO   018015   ON   AT INTERSECTION   2 STRAIGHT ON-GRADE   DRY   DAYLIGHT   NONE   35 REAR-END   088A   0.75   3/8/2002   0909   PDO   018015   ON   AT INTERSECTION   2 STRAIGHT ON-GRADE   DRY   DAYLIGHT   NONE   35 REAR-END   088A   0.75   3/8/2002   0909   PDO   018015   ON   AT INTERSECTION   2 STRAIGHT ON-GRADE   DRY   DAYLIGHT   NONE   35 REAR-END   088A   0.75   8/29/2002   1635   PDO   090995   ON   AT INTERSECTION   2 STRAIGHT ON-GRADE   WET   DAYLIGHT   NONE   35 REAR-END   088A   0.75   9/1/2002   1900   PDO   091132   ON   AT INTERSECTION   2 STRAIGHT ON-LEVEL   DRY   DAYLIGHT   NONE   35 REAR-END   088A   0.75   9/1/2002   1900   PDO   091132   ON   AT INTERSECTION   2 STRAIGHT ON-LEVEL   DRY   DAYLIGHT   NONE   35 REAR-END   088A   0.75   9/1/2002   1900   PDO   091132   ON   AT INTERSECTION   2 STRAIGHT ON-LEVEL   DRY   DAYLIGHT   NONE   35 REAR-END   088A   0.75   9/1/2002   1900   PDO   09095   ON   AT INTERSECTION   2 STRA														
D88A   0.75   6/16/2001   1217   INJ   063294   ON   AT INTERSECTION   2 STRAIGHT ON-GRADE   DRY   DAYLIGHT   NONE   35 REAR-END														
D88A   0.75   6/16/2001   1217   INJ   063294   ON   AT INTERSECTION   2 STRAIGHT ON-GRADE   DRY   DAYLIGHT   NONE   35 REAR-END		0.75												
D88A	A									DRY	DAYLIGHT	NONE	35	REAR-END
D88A   0.75   8/5/201   1355   NJ   090357   ON   AT INTERSECTION   2 STRAIGHT ON-LEVEL   UNKNOWN   DARK-LIGHTED   UNKNOWN   35   REAR-END	A	0.75						2	STRAIGHT ON-LEVEL		DAYLIGHT	NONE		
D88A   0.75   8/26/2001   1355   INJ   090357   ON   INTERSECTION RELATED   2 STRAIGHT ON-LEVEL   DRY   DAYLIGHT   NONE   UK   REAR-END	A	0.75						2	STRAIGHT ON-LEVEL			UNKNOWN		
088A   0.75   12/9/2001   1500   PDO   132226   ON   AT INTERSECTION   2   STRAIGHT ON-GRADE   DRY   DAYLIGHT   NONE   35   REAR-END														
088A   0.75   1/30/2002   1510   INJ   002310   ON   AT INTERSECTION   2   STRAIGHT ON-GRADE   DRY   DAYLIGHT   NONE   35   REAR-END														
088A   0.75   3/8/2002   0909   PDO   018015   ON   AT INTERSECTION   2   STRAIGHT ON-GRADE   DRY   DAYLIGHT   FOG   UK   REAR-END   088A   0.75   8/29/2002   1635   PDO   090795   ON   AT INTERSECTION   2   STRAIGHT ON-GRADE   WET   DAYLIGHT   RAIN   30   REAR-END   REAR-END   088A   0.75   8/29/2002   1635   PDO   090795   ON   AT INTERSECTION   2   STRAIGHT ON-LEVEL   DRY   DAYLIGHT   RAIN   30   REAR-END   REAR-END   088A   0.75   9/1/2002   1900   PDO   091132   ON   AT INTERSECTION   2   STRAIGHT ON-LEVEL   DRY   DAYLIGHT   NONE   35   REAR-END   088A   0.75   5/5/2001   1608   PDO   047967   ON   AT INTERSECTION   2   STRAIGHT ON-LEVEL   DRY   DAYLIGHT   RAIN   UK   SIDESWIPE SAME DI   088A   0.75   9/1/2001   0830   PDO   095034   ON   AT INTERSECTION   2   STRAIGHT ON-LEVEL   DRY   DAYLIGHT   RAIN   UK   SIDESWIPE SAME DI   088A   0.75   9/1/2001   0830   PDO   095034   ON   AT INTERSECTION   2   STRAIGHT ON-LEVEL   DRY   DAYLIGHT   NONE   UK   SIDESWIPE SAME DI   088A   0.75   9/1/2002   1600   PDO   095055   ON   AT INTERSECTION   2   STRAIGHT ON-LEVEL   DRY   DAYLIGHT   NONE   UK   SIDESWIPE SAME DI   088A   0.75   9/1/2002   1400   PDO   095055   ON   AT INTERSECTION   2   STRAIGHT ON-LEVEL   DRY   DAYLIGHT   NONE   UK   SIDESWIPE SAME DI   088A   0.75   9/1/3/2002   1400   PDO   095055   ON   AT INTERSECTION   2   STRAIGHT ON-LEVEL   DRY   DAYLIGHT   NONE   UK   SIDESWIPE SAME DI   088A   0.75   9/1/3/2002   1400   PDO   03613   ON   AT INTERSECTION   2   STRAIGHT ON-LEVEL   DRY   DAYLIGHT   NONE   35   SIDESWIPE SAME DI   089A   0.75   9/1/3/2002   1400   PDO   03613   ON   AT INTERSECTION   2   STRAIGHT ON-LEVEL   DRY   DAYLIGHT   NONE   35   SIDESWIPE SAME DI   089A   0.75   9/1/3/2002   1400   PDO   03613   ON   AT INTERSECTION   2   STRAIGHT ON-LEVEL   DRY   DAYLIGHT   NONE   35   SIDESWIPE SAME DI   089A   0.75   9/1/3/2002   1400   PDO   03613   ON   AT INTERSECTION   2   STRAIGHT ON-LEVEL   DRY   DAYLIGHT   NONE   35   SIDESWIPE SAME DI   089A   0.75   9/1/3/2002   1400   PDO   03613   O														
088A   0.75   4/27/2002   150   INJ   053790   ON   AT INTERSECTION   2   STRAIGHT ON-GRADE   WET   DARK-LIGHTED   RAIN   40   REAR-END														
088A   0.75   8/29/2002   1635   PDO   090795   ON   AT INTERSECTION   2   STRAIGHT ON-LEVEL   WET   DAYLIGHT   RAIN   30   REAR-END														
088A   0.75   9/1/2002   1900   PDO   091132   ON   AT INTERSECTION   2   STRAIGHT ON-LEVEL   DRY   DAYLIGHT   NONE   35   REAR-END     088A   0.75   10/5/2003   1450   INJ   095036   ON   AT INTERSECTION   2   STRAIGHT ON-LEVEL   DRY   DAYLIGHT   NONE   35   REAR-END     088A   0.75   5/5/2001   1608   PDO   047967   ON   AT INTERSECTION   2   STRAIGHT ON-LEVEL   WET   DAYLIGHT   RAIN   UK   SIDESWIPE SAME DI     088A   0.75   9/7/2001   0830   PDO   095034   ON   AT INTERSECTION   2   STRAIGHT ON-GRADE   DRY   DAYLIGHT   NONE   UK   SIDESWIPE SAME DI     088A   0.75   9/3/2002   1400   PDO   095055   ON   AT INTERSECTION   2   STRAIGHT ON-LEVEL   DRY   DAYLIGHT   NONE   UK   SIDESWIPE SAME DI     088A   0.75   9/3/2002   1440   PDO   103613   ON   AT INTERSECTION   2   STRAIGHT ON-LEVEL   DRY   DAYLIGHT   NONE   35   SIDESWIPE SAME DI     088A   0.75   9/3/2002   1140   PDO   103613   ON   AT INTERSECTION   2   STRAIGHT ON-LEVEL   DRY   DAYLIGHT   NONE   35   SIDESWIPE SAME DI     088A   0.75   9/3/2002   1140   PDO   103613   ON   AT INTERSECTION   2   STRAIGHT ON-LEVEL   DRY   DAYLIGHT   NONE   35   SIDESWIPE SAME DI														
088A   0.75   10/5/2003   1450   INJ   095036   ON   AT INTERSECTION   2   STRAIGHT ON-LEVEL   DRY   DAYLIGHT   NONE   35   REAR-END			9/1/2002 190	PDC	091132									
			10/5/2002 146	י או כ	095036	ON								
			5/5/2004 140	S PDO	047067	ON								
088A         0.75         8/31/2002         1620         PDO         0909955         ON         AT INTERSECTION         2 STRAIGHT ON-LEVEL         DRY         DAYLIGHT         NONE         UK         SIDESWIPE SAME DI           088A         0.75         9/13/2002         1140         PDO         103613         ON         AT INTERSECTION         2 STRAIGHT ON-LEVEL         DRY         DAYLIGHT         NONE         35         SIDESWIPE SAME DI														
088A 0.75 9/13/2002 1140 PDO 103613 ON AT INTERSECTION 2 STRAIGHT ON-LEVEL DRY DAYLIGHT NONE 35 SIDESWIPE SAME DI														
			0/31/2002 102	LDO	102642	NI NI								
1000A L 0.7EL44/0.00001444EIDDO 1400446 ION							AT INTERSECTION AT INTERSECTION				DAYLIGHT			
		0.75												SIDESWIPE SAME DIRECTION
														SIDESWIPE SAME DIRECTION
088A 0.75 9/9/2003 1025 PDO 086020 ON AT INTERSECTION 2 STRAIGHT ON-LEVEL DRY DAYLIGHT NONE UK SIDESWIPE SAME DI	A	0.75	9/9/2003 102	טטאן פ	U80U2U C	NIN	AT INTERSECTION	2	STRAIGHT UN-LEVEL	ואטן	DAYLIGHT	NONE	υĸ	SIDESWIPE SAME DIRECTION

hwy	mp date time sev event_2	event_3	mhe c	dir 1	vehicle 1	driver 1	factor 1	speed_1
088A	0.62 6/8/2001 1859 INJ				PASS CAR/VAN	NO IMPAIRMENT	NONE APPARENT	UK
088A	0.62 6/29/2003 2159 PDO				PASS CAR/VAN	NOT OBSERVED	UNKNOWN	UK
088A	0.62 12/10/2001 1855 PDO				PICKUP TRUCK/UTILITY VAN	NOT OBSERVED	NONE APPARENT	UK
088A	0.62 5/11/2002 0100 PDO		REAR-END S		PASS CAR/VAN	UNKNOWN	UNKNOWN	35
088A	0.62 6/10/2002 1445 PDO				PASS CAR/VAN	NO IMPAIRMENT	NONE APPARENT	30
088A	0.62 8/16/2002 1600 INJ				PASS CAR/VAN	NO IMPAIRMENT	NONE APPARENT	15
088A	0.62 7/10/2002 0730 PDO				PICKUP TRUCK/UTILITY VAN	UNKNOWN	UNKNOWN	UK
088A	0.62 2/25/2001 1205 INJ				PASS CAR/VAN PASS CAR/VAN	NO IMPAIRMENT	NONE APPARENT	UK
088A	0.62 8/10/2001 1620 INJ					NO IMPAIRMENT	NONE APPARENT	05
088A	0.62 12/17/2001 1145 INJ		APPROACH TURN		PASS CAR/VAN	NO IMPAIRMENT	NONE APPARENT	20
088A	0.62 3/3/2003 1533 INJ HEAD-ON				PASS CAR/VAN	NO IMPAIRMENT	DRIVER INEXPERIENCE	35
088A	0.62 4/4/2003 0540 PDO		APPROACH TURN S		PICKUP TRUCK/UTILITY VAN	NO IMPAIRMENT	NONE APPARENT	10
A880	0.62 7/11/2003 0130 INJ		7.11.11.07.07.11.1		PASS CAR/VAN	ALCOHOL	NONE APPARENT	UK
088A	0.62 10/29/2003 1416 PDO		APPROACH TURN E		PICKUP TRUCK/UTILITY VAN	UNKNOWN	DRIVER PREOCCUPIED	30
088A	0.62 8/11/2001 1830 PDO		WALL/BUILDING S	S	HIT & RUN - UNKNOWN	UNKNOWN	UNKNOWN	UK
088A	0.63 11/2/2001 1730 PDO		BROADSIDE		PASS CAR/VAN	NO IMPAIRMENT	NONE APPARENT	35
088A	0.64 3/8/2001 2130 PDO		SIDESWIPE SAME DIRECTION S	S	HIT & RUN - UNKNOWN	NO IMPAIRMENT	NONE APPARENT	35
088A	0.66 5/19/2001 1645 PDO LIGHT/UTILITY POLE		CURB		PASS CAR/VAN	NO IMPAIRMENT	NONE APPARENT	25
088A	0.67 3/15/2003 2030 PDO		BROADSIDE	SE	PICKUP TRUCK/UTILITY VAN	NOT OBSERVED	DRIVER PREOCCUPIED	15
088A	0.67 6/22/2002 2325 PDO		SIDESWIPE OPPOSITE DIRECTION S	S	PASS CAR/VAN	NOT OBSERVED	DRIVER PREOCCUPIED	UK
088A	0.67 5/18/2002 1430 PDO		INVOLVING OTHER OBJECT		PASS CAR/VAN	NO IMPAIRMENT	NONE APPARENT	25
088A	0.68 5/17/2003 1407 PDO				PASS CAR/VAN	NO IMPAIRMENT	DRIVER PREOCCUPIED	30
088A	0.68 4/21/2002 1725 INJ				PASS CAR/VAN	ALCOHOL	PHYSICAL DISABILITY	35
088A	0.7 1/28/2001 1750 PDO				HIT & RUN - UNKNOWN	NOT OBSERVED	NONE APPARENT	UK
088A	0.71 2/9/2001 1635 PDO				PASS CAR/VAN	ALCOHOL	NONE APPARENT	UK
088A	0.71 3/24/2003 1555 PDO				PASS CAR/VAN	NO IMPAIRMENT	DRIVER PREOCCUPIED	20
088A	0.71 3/24/2003 1333 PDO 0.72 8/3/2002 1437 PDO				PASS CAR/VAN	NO IMPAIRMENT	DRIVER PREOCCUPIED	10
088A	0.72 8/3/2002 1437 PDO 0.72 10/7/2001 0158 INJ				PASS CAR/VAN	NOT OBSERVED	NONE APPARENT	UK
088A	0.72   10/7/2001   0158   INJ   0.72   6/18/2002   2301   INJ				PASS CAR/VAN PASS CAR/VAN	NO IMPAIRMENT	NONE APPARENT	UK
088A	0.72   6/18/2002   2301   INJ 0.72   11/11/2002   1547   PDO				PASS CAR/VAN PASS CAR/VAN	NO IMPAIRMENT	UNKNOWN	00
088A	0.72 6/19/2003 1340 INJ				UNKNOWN	UNKNOWN	UNKNOWN	UK
088A	0.72 8/24/2002 1555 INJ OVERTURNING				PASS CAR/VAN	NO IMPAIRMENT	DRIVER PREOCCUPIED	05
088A	0.73 8/4/2001 0240 FAT		PEDESTRIAN (ALL OTHER)		HIT & RUN - UNKNOWN	UNKNOWN	UNKNOWN	UK
088A	0.73 4/10/2001 1410 PDO				PASS CAR/VAN	NO IMPAIRMENT	DRIVER INEXPERIENCE	UK
088A	0.73 4/22/2001 1230 PDO				PASS CAR/VAN	NO IMPAIRMENT	DRIVER INEXPERIENCE	UK
088A	0.73 6/3/2001 1531 PDO				PASS CAR/VAN	NO IMPAIRMENT	UNKNOWN	10
088A	0.73 4/12/2003 1525 PDO				PICKUP TRUCK/UTILITY VAN	NO IMPAIRMENT	DRIVER PREOCCUPIED	00
A880	0.73 7/5/2003 0009 PDO		REAR-END S		UNKNOWN	UNKNOWN	UNKNOWN	UK
A880	0.73 2/9/2001 2115 PDO				PASS CAR/VAN	ALCOHOL	NONE APPARENT	25
088A	0.73 1/16/2001 0933 PDO		LIGHT/UTILITY POLE	S	HIT & RUN - UNKNOWN	UNKNOWN	UNKNOWN	30
088A	0.74 2/10/2002 0745 PDO		BROADSIDE V	W	PASS CAR/VAN	NOT OBSERVED	NONE APPARENT	10
088A	0.74 3/15/2002 2000 PDO		BROADSIDE V	W	PASS CAR/VAN	NO IMPAIRMENT	DRIVER INEXPERIENCE	30
088A	0.74 3/16/2001 1530 PDO		REAR-END S	S	PASS CAR/VAN	NO IMPAIRMENT	NONE APPARENT	25
088A	0.74 6/5/2001 1430 PDO		REAR-END S	S	PASS CAR/VAN	NO IMPAIRMENT	NONE APPARENT	25
088A	0.74 8/13/2001 0715 PDO		REAR-END S	S	PICKUP TRUCK/UTILITY VAN	NO IMPAIRMENT	NONE APPARENT	UK
088A	0.74 9/3/2001 1230 PDO		REAR-END N		HIT & RUN - UNKNOWN	UNKNOWN	UNKNOWN	UK
088A	0.74 1/20/2002 1810 PDO				PICKUP TRUCK/UTILITY VAN	NO IMPAIRMENT	NONE APPARENT	05
088A	0.74 2/28/2002 2315 PDO				PASS CAR/VAN	NO IMPAIRMENT	NONE APPARENT	15
088A	0.74 7/7/2001 0000 PDO		LIGHT/UTILITY POLE		HIT & RUN - UNKNOWN	UNKNOWN	UNKNOWN	UK
088A	0.75 9/13/2002 2206 PDO INVOLVING OTHER OBJECT				PASS CAR/VAN	NO IMPAIRMENT	NONE APPARENT	30
088A	0.75 3/30/2001 1750 PDO				HIT & RUN - UNKNOWN	NO IMPAIRMENT	NONE APPARENT	45
088A	0.75 8/11/2001 1945 PDO				PASS CAR/VAN	NO IMPAIRMENT	DRIVER PREOCCUPIED	35
088A	0.75 9/21/2001 1945 PDO				HIT & RUN - UNKNOWN	NOT OBSERVED	NONE APPARENT	35
088A	0.75   9/21/2001 0550 PDO   0.75   12/4/2001 1740 PDO				PASS CAR/VAN	NO IMPAIRMENT	DRIVER PREOCCUPIED	UK
								30
088A	0.75 2/25/2002 0730 PDO				PASS CAR/VAN	UNKNOWN	UNKNOWN	
088A	0.75   12/27/2002   2200   INJ				PASS CAR/VAN	NOT OBSERVED	NONE APPARENT	65
088A	0.75 5/23/2003 0832 INJ				PASS CAR/VAN	UNKNOWN	EVADING LAW ENFORCEMENT OFFICER	35
088A	0.75 11/8/2003 1143 PDO		BROADSIDE		PASS CAR/VAN	UNKNOWN	UNKNOWN	10
088A	0.75 8/18/2002 0016 INJ SIDESWIPE OPPOSITE DIRECTION		HEAD-ON N		HIT & RUN - UNKNOWN	NO IMPAIRMENT	DRIVER PREOCCUPIED	35
088A	0.75 12/31/2003 2220 INJ LIGHT/UTILITY POLE				PASS CAR/VAN	ALCOHOL	NONE APPARENT	UK
088A	0.75 5/26/2001 0201 PDO		REAR-END S		HIT & RUN - UNKNOWN	NOT OBSERVED	NONE APPARENT	25
088A	0.75 6/16/2001 1217 INJ		REAR-END		PASS CAR/VAN	NO IMPAIRMENT	UNKNOWN	10
088A	0.75 7/28/2001 1900 PDO				PICKUP TRUCK/UTILITY VAN	NO IMPAIRMENT	NONE APPARENT	30
088A	0.75 8/5/2001 0230 PDO				HIT & RUN - UNKNOWN	UNKNOWN	UNKNOWN	01
088A	0.75 8/26/2001 1355 INJ				HIT & RUN - UNKNOWN	UNKNOWN	UNKNOWN	UK
088A	0.75 11/17/2001 1011 PDO				PASS CAR/VAN		NONE APPARENT	10
088A	0.75 12/9/2001 1500 PDO		REAR-END N	N	PASS CAR/VAN	NO IMPAIRMENT	DRIVER INEXPERIENCE	UK
088A	0.75 1/30/2002 1510 INJ		REAR-END N	N	PICKUP TRUCK/UTILITY VAN	NOT OBSERVED	NONE APPARENT	UK
088A	0.75 3/8/2002 0909 PDO				UNKNOWN	UNKNOWN	UNKNOWN	UK
088A	0.75 4/27/2002 0150 INJ				PASS CAR/VAN	NO IMPAIRMENT	DISTRACTED BY PASSENGER	35
088A	0.75 8/29/2002 1635 PDO				PASS CAR/VAN		NONE APPARENT	10
088A	0.75 9/1/2002 1900 PDO				PASS CAR/VAN	UNKNOWN	UNKNOWN	UK
088A	0.75 10/5/2003 1450 INJ				PASS CAR/VAN	NO IMPAIRMENT	NONE APPARENT	UK
088A	0.75 5/5/2001 1608 PDO				HIT & RUN - UNKNOWN	NO IMPAIRMENT	UNKNOWN	35
088A	0.75 9/7/2001 0830 PDO				HIT & RUN - UNKNOWN	UNKNOWN	UNKNOWN	UK
088A	0.75 8/31/2002 1620 PDO				PASS CAR/VAN	UNKNOWN	UNKNOWN	40
088A	0.75 9/13/2002 1140 PDO				PICKUP TRUCK/UTILITY VAN	UNKNOWN	UNKNOWN	UK
088A	0.75 9/13/2002 1140 PDO 0.75 11/18/2002 1115 PDO				PASS CAR/VAN	NOT OBSERVED	NONE APPARENT	10
088A	0.75   11/18/2002   1115   PDO   0.75   5/5/2003   1806   PDO				PASS CAR/VAN PASS CAR/VAN	NOT OBSERVED	DRIVER PREOCCUPIED	UK
						UNKNOWN		30
088A	0.75 9/9/2003 1025 PDO	1	SIDESWIFE SAIVIE DIKECTION	S	PASS CAR/VAN	OINVINONIN	UNKNOWN	JU

Dec.     Dec.     Dec.   Dec			1.	l.·						1:1.0
GEAL   GEO-COUNTY   100   COOKER STREAMENT   S. PASS CARVAN   M. K. PASS CARVAN   M. R. PASS CARVAN   M. MANGE LET TURN   M. PASS CARVAN   M. P		mp	date						dır_3	vehicle_3
SEAN   O.S.   120102001   1805 PP.O BADONING   W. PASS CAREVAN										
SIGNAL   G.   SPIT   STORE   GENERAL   GENER										
SIGNA   O.S.D.   GRODON   THE PIPO   CORNES STRAIGHT   N. PASS CARVAN										
GEAL   GROUP   GEORGE   GEOR							-			
SIGNA   O.   0.52   71100020 (2707 PP DO   COING STRAIGHT   S.   PASS CARVAN   S.										
SEAS   CARVAN   S.   PASS CARVAN   N.   PASS CARV									UK	PASS CAR/VAN
Seal										
GBAA   GE   29/17/2007   11-68   RU   MARNES LEFT TURN   N   PASS CARVAN   N   PAS										
GRADA   GLOS   3202000   SSQ   INU   MADRICE LEFT TURN   N   PASS CARVAN   N   PAS		0.62					S			
SBAA   GEP   1442000   SEP) PRO   MANNE LEFT TURN   N   PASS CARVAN	088A	0.62	12/17/2001	1145	INJ	MAKING LEFT TURN	N	PASS CAR/VAN	W	PASS CAR/VAN
GRAD   GOV   7717000   TOS   DID   NAMEN   LEFT TURN   S   PASS CARVAN	088A	0.62	3/3/2003	1533	INJ	MAKING LEFT TURN	S	PASS CAR/VAN	N	PASS CAR/VAN
	088A	0.62	4/4/2003	0540	PDO	MAKING LEFT TURN	N	PASS CAR/VAN		
	088A	0.62	7/11/2003				S			
	088A	0.62	10/29/2003	1416	PDO	GOING STRAIGHT	W	PASS CAR/VAN		
	088A	0.62	8/11/2001	1830	PDO	GOING STRAIGHT				
	088A	0.63	11/2/2001	1730	PDO	OTHER	S	PICKUP TRUCK/UTILITY VAN		
698A	088A	0.64	3/8/2001	2130	PDO	GOING STRAIGHT	S	PASS CAR/VAN		
GBSA	088A	0.66	5/19/2001	1645	PDO	GOING STRAIGHT				
GBSA	088A	0.67	3/15/2003	2030	PDO	MAKING RIGHT TURN	S	PASS CAR/VAN		
598A   0.07   5182002   1430   POD   GOING STRAGHT   N   PASS CARVAN	088A	0.67	6/22/2002	2325	PDO	OTHER	N	PASS CAR/VAN		
088A   0.68   54172003   1407   POD   GOING STRAIGHT   N   PASS CARAVAN					PDO			PASS CAR/VAN		
GORA										
688A   0.77   17,829,001   1585   POO   GANGE STRAIGHT   S. PASS CARVAN										
989A 0.71 23/200011835 PDC GOONG STRAIGHT S. PASS CARVAN 989A 0.72 83/20021437 PDC MARING LANES N. PASS CARVAN 989A 0.72 83/20021437 PDC MARING LANES N. PASS CARVAN 9. PAS							N	PASS CAR/VAN		
688A   0.71   324/2003   1555   POD   CHARGING LANES   N   PASS CARVAN										
088A   0.72   83/2002   1437   POD   MAKING LEFT TURN   N   PASS CARVAN										
088A   0.72   107/2001   1058   INJ.   100   105   174   1										
BBSA										
DEBA										
Desal										
DBSA										
088A         0.73         Br/22001 (0240) FAT   GOING STRAIGHT         S. PASS CARVAN           088A         0.73         47/02001 (140) PDO   GOING STRAIGHT         N. PASS CARVAN           088A         0.73         47/02001 (130) PDO   GOING STRAIGHT         N. PASS CARVAN           088A         0.73         67/2201 (153) PDO   GOING STRAIGHT         N. PASS CARVAN           088A         0.73         147/22003 (153) PDO   STOPPED IN TRAFFIC         N. PASS CARVAN           088A         0.73         17/52003 (100) STRAIGHT         N. PASS CARVAN           088A         0.73         17/52003 (100) STRAIGHT         N. PASS CARVAN           088A         0.74         17/62001 (1033) PDO   WEAVING         S. PASS CARVAN           088A         0.74         17/62001 (1033) PDO   WEAVING         S. PASS CARVAN           088A         0.74         17/62001 (103) PDO   GOING STRAIGHT         N. PICKUP TRUCKUTILITY VAN           088A         0.74         18/62001 (103) PDO   GOING STRAIGHT         S. PASS CARVAN           088A         0.74         18/62001 (103) PDO   GOING STRAIGHT         S. PASS CARVAN           088A         0.74         18/62001 (103) PDO   GOING STRAIGHT         S. PASS CARVAN           088A         0.74         18/62001 (103) PDO   GOING STRAIGHT         S. PASS CARVAN										
088A										
088A         0.73         6/22/2001 [1230] PDG         GOING STRAIGHT         N         PASS CARVAN           088A         0.73         6/22/2001 [153] PDG         GOING STRAIGHT         N         PASS CARVAN           088A         0.73         7/52/2003 [1525] PDG         STOPPED IN TRAFFIC         N         PASS CARVAN           088A         0.73         7/52/2003 [052] PDG         GOING STRAIGHT         S         PASS CARVAN           088A         0.73         1/52/2003 [071] PDG         GOING STRAIGHT         S         PASS CARVAN           088A         0.73         1/52/2003 [071] PDG         GOING STRAIGHT         S         PASS CARVAN           088A         0.74         2/12/2002 [0745] PDG         GOING STRAIGHT         S         PASS CARVAN           088A         0.74         3/15/202 [070] PDG         GOING STRAIGHT         S         PECKUP TRUCKUTILITY VAN           088A         0.74         3/15/202 [070] PDG         GOING STRAIGHT         S         PECKUP TRUCKUTILITY VAN           088A         0.74         9/22/2001 [120] PDG         GOING STRAIGHT         S         PECKUP TRUCKUTILITY VAN           088A         0.74         1/22/2002 [170] PDG         GOING STRAIGHT         N         PECKUP TRUCKUTILITY VAN										
088A         0.73         6/32001 1531 PDC GOING STRAIGHT         N         PASS CARVAN           088A         0.73         4/12/2003 1525 PDC STOPPED IN TRAFFIC         N         PASS CARVAN           088A         0.73         1/5/2003 0009 PDC GOING STRAIGHT         S         UNKNOWN           088A         0.73         1/5/2003 0009 PDC GOING STRAIGHT         S         PASS CARVAN           088A         0.74         1/5/2003 0458 PDC MAKING LEFT TURN         S         PASS CARVAN           088A         0.74         1/5/2002 0745 PDC MAKING LEFT TURN         N         PICKUP TRUCKUTILITY VAN           088A         0.74         3/5/2002 11430 PDC GOING STRAIGHT         S         PASS CARVAN           088A         0.74         3/5/2002 11430 PDC GOING STRAIGHT         S         PASS CARVAN           088A         0.74         3/5/2001 11230 PDC GOING STRAIGHT         S         PASS CARVAN           088A         0.74         3/5/2001 11230 PDC GOING STRAIGHT         N         PICKUP TRUCKUTILITY VAN           088A         0.74         3/5/2001 1250 PDC GOING STRAIGHT         N         PICKUP TRUCKUTILITY VAN           088A         0.74         1/5/2002 1150 PDC GOING STRAIGHT         N         PASS CARVAN           088A         0.74         1/5										
088A         0.73         1/12/2003 1525 PDC STOPPED INTRAFFIC         N         PASS CARVAN           088A         0.73         7/52/200 5009 PDC GOING STRAIGHT         S         UNKNOWN           088A         0.73         1/52/200 5009 PDC GOING STRAIGHT         S         PASS CARVAN           088A         0.74         1/10/200 0745 PDC GOING STRAIGHT         S         PASS CARVAN           088A         0.74         1/10/200 0745 PDC MAKING LEFT TURN         N         PICKUP TRUCKUTILITY VAN           088A         0.74         3/15/200 2000 PDC MAKING LEFT TURN         N         PICKUP TRUCKUTILITY VAN           088A         0.74         1/12/2001 1530 PDC GOING STRAIGHT         S         PASS CARVAN           088A         0.74         1/12/2001 17/5 PDC GOING STRAIGHT         S         PASS CARVAN           088A         0.74         1/12/2001 19/5 PDC GOING STRAIGHT         S         PASS CARVAN           088A         0.74         1/12/2001 19/5 PDC GOING STRAIGHT         S         PASS CARVAN           088A         0.74         1/12/2001 19/5 PDC GOING STRAIGHT         S         PASS CARVAN           088A         0.74         1/12/2001 19/5 PDC GOING STRAIGHT         W         PASS CARVAN           088A         0.75         1/12/2001 19/										
088A   0.73   75/2003   0009   PDO   GOING STRAIGHT   S   UNKNOWN										
088A   0.73   17/82001   2115   PDO   GOING STRAIGHT   S   PASS CARVAN										
088A   0.73   1/16/2001   0933   PPO   WEAVING										
088A   0.74   2/10/2002   2016   PDC   MAKING LEFT TURN   N   PICKUP TRUCKUTILITY VAN							S	PASS CAR/VAN		
088A   0.74   3/15/2002   2000   PDC   MAKING LEFT TURN   N   PICKUP TRUCKUTILITY VAN										
088A   0.74   3/16/2001   1530   POD   GOING STRAIGHT   S   PICKUP TRUCKUTILITY VAN   S   PASS CARNAN   S   PASS CARNA										
088A   0.74   6/5/2001   1430   PDD   GOING STRAIGHT   S   PASS CAR/VAN   S   PASS CAR/										
088A   0.74   91/32/001   0715   PDC   GOING STRAIGHT   S   PASS CARVAN										
088A   0.74   9/3/2001   1230   PDO   GOING STRAIGHT   N   PICKUP TRUCKUTILITY VAN							_		S	PASS CAR/VAN
DBBA										
088A         0.74         2/28/2002         2315 PDO         SLOWING         S         PASS CARVAN           088A         0.75         9/13/2002         2206 PDO         GOING STRAIGHT         N         PASS CARVAN           088A         0.75         3/30/2001 1750 PDO         GOING STRAIGHT         W         PASS CARVAN           088A         0.75         9/11/2001 1945 PDO         GOING STRAIGHT         W         PASS CARVAN           088A         0.75         9/21/2001 1740 PDO         GOING STRAIGHT         N         PASS CARVAN           088A         0.75         9/21/2001 1740 PDO         GOING STRAIGHT         N         PASS CARVAN           088A         0.75         12/21/2001 1740 PDO         GOING STRAIGHT         N         PASS CARVAN           088A         0.75         12/21/2001 1740 PDO         MINNOWN         N         PICKUP TRUCKUTILITY VAN           088A         0.75         12/25/2002 2030 1832 INJ         MAIKING LEFT TURN         E         PASS CARVAN           088A         0.75         15/23/2003 1832 INJ         MAIKING LEFT TURN         W         PASS CARVAN           088A         0.75         16/2003 1121 PDO         MAIKING LEFT TURN         W         PASS CARVAN           088A </td <td></td>										
688A         0.74         777/2001   0000   PDC   MAKING LEFT TURN           PASS CARVAN             088A         0.75         9/34/2002   2206   PDC   GOING STRAIGHT           W PASS CARVAN             088A         0.75         3/30/2001   750   PDC   GOING STRAIGHT           W PASS CARVAN             088A         0.75         8/11/2001   1945   PDC   GOING STRAIGHT           N PASS CARVAN             088A         0.75         19/21/2001   1945   PDC   GOING STRAIGHT           N PASS CARVAN             088A         0.75         12/42/2001   1740   PDC   MAKING LEFT TURN           W PASS CARVAN             088A         0.75         12/22/2001   1970   DO   UNKNOWN           N PICKLY TRUCK/UTILITY VAN             088A         0.75         12/22/2002   1900   UNKNOWN           N PICKLY TRUCK/UTILITY VAN             088A         0.75         12/27/2002   200   INJ   GOING STRAIGHT           W PASS CARVAN             088A         0.75         12/27/2003   2032   INJ   MAKING LEFT TURN           W PASS CARVAN             088A         0.75         11/8/2003   1443   PDC   MAKING LEFT TURN           W PASS CARVAN             088A         0.75         12/31/2003   2022   INJ   WEAVING           S PICKLY TRUCK/UTILITY VAN             088A         0.75         12/31/2003   2022   INJ   WEAVING           S PICKLY TRUCK/UTILITY VAN	A880	0.74								
088A         0.75         9/13/2002 (2206) PDG GOING STRAIGHT         N         PASS CARVAN           088A         0.75         8/11/2001 (1945) PDG GOING STRAIGHT         W         PASS CARVAN           088A         0.75         8/11/2001 (1945) PDG GOING STRAIGHT         N         PASS CARVAN           088A         0.75         19/21/2001 (1946) PDG GOING STRAIGHT         N         PASS CARVAN           088A         0.75         19/21/2001 (1946) PDG MAKING LEFT TURN         W         PASS CARVAN           088A         0.75         19/21/2001 (1946) PDG MAKING LEFT TURN         W         PASS CARVAN           088A         0.75         19/21/2002 (2200) III) GOING STRAIGHT         W         PASS CARVAN           088A         0.75         19/21/2002 (2201) III) GOING STRAIGHT         W         PASS CARVAN           088A         0.75         19/21/2002 (2201) IIII GOING STRAIGHT         W         PASS CARVAN           088A         0.75         19/21/2003 (1922) IIII GOING STRAIGHT         W         PASS CARVAN           088A         0.75         19/21/2003 (1922) IIII GOING STRAIGHT         S         PASS CARVAN           088A         0.75         19/21/2003 (1922) IIII GOING STRAIGHT         S         PASS CARVAN           088A         0.75	088A	0.74					S	PASS CAR/VAN		
088A         0.75         3/30/2001   1750   PDC   GOING STRAIGHT         W PASS CARVAN           088A         0.75         8/11/2001   945   PDC   GOING STRAIGHT         S PASS CARVAN           088A         0.75         9/21/201   955   PDC   GOING STRAIGHT         N PASS CARVAN           088A         0.75         12/42/2001   1740   PDC   MAKING LEFT TURN         W PASS CARVAN           088A         0.75         12/25/2002   0730   PDC   UNKNOWN         N PICTURE PTEUCKUTILITY VAN           088A         0.75         12/25/2002   0730   PDC   UNKNOWN         N PICTURE PTEUCKUTILITY VAN           088A         0.75         12/25/2002   0730   RDC   UNKNOWN         N PASS CARVAN           088A         0.75         12/25/2002   0730   RDC   UNKNOWN         N PASS CARVAN           088A         0.75         14/25/2003   0823   LDC   UNKNOWN         PASS CARVAN           088A         0.75         17/82/2003   0823   LDC   UNKNOWN         W PASS CARVAN           088A         0.75         18/82/202   0016   INJ   GOING STRAIGHT         S PASS CARVAN           088A         0.75         17/21/2003   2201   INJ   GOING STRAIGHT         S PASS CARVAN           088A         0.75         17/21/2003   2201   INJ   GOING STRAIGHT         N PASS CARVAN           088A         0.75         18/22/2001   1035   INJ	088A	0.74	7/7/2001	0000	PDO	MAKING LEFT TURN				
088A         0.75         8/11/2001         1945 PDO         GOING STRAIGHT         S         PASS CAR/VAN           088A         0.75         12/4/2001         1740 PDO         MAKING LEFT TURN         W         PASS CAR/VAN           088A         0.75         12/4/2001         1740 PDO         MAKING LEFT TURN         W         PASS CAR/VAN           088A         0.75         12/27/2002         200 INJ         GOING STRAIGHT         W         PASS CAR/VAN           088A         0.75         12/27/2002         200 INJ         GOING STRAIGHT         W         PASS CAR/VAN           088A         0.75         5/23/2003         0832 INJ         MAKING LEFT TURN         E         PASS CAR/VAN           088A         0.75         18/18/2002         0016 INJ         GOING STRAIGHT         S         PASS CAR/VAN           088A         0.75         18/18/2002         0016 INJ         GOING STRAIGHT         S         PASS CAR/VAN           088A         0.75         18/18/2002         0016 INJ         GOING STRAIGHT         S         PASS CAR/VAN           088A         0.75         16/18/2001         190 INJ         SCOING         S         PASS CAR/VAN           088A         0.75         6/18/200	088A	0.75	9/13/2002	2206	PDO	GOING STRAIGHT	N			
688A         0.75         9/21/2001         050         PDG         GOING STRAIGHT         N         PASS CAR/VAN           088A         0.75         12/4/2001         1740         PDG         MAIKING LEFT TURN         W         PASS CAR/VAN           088A         0.75         12/27/2002         1070         PDO         UNKNOWN         N         PICKUP TRUCK/UTILITY VAN           088A         0.75         12/27/2002         2200         INJ         GOING STRAIGHT         W         PASS CAR/VAN           088A         0.75         11/8/2003         1143         PDO         MAKING LEFT TURN         E         PASS CAR/VAN           088A         0.75         11/8/2003         1143         PDO         MAKING LEFT TURN         W         PASS CAR/VAN           088A         0.75         11/8/2003         1143         PDO         MAKING LEFT TURN         W         PASS CAR/VAN           088A         0.75         12/18/2002         1061         INJ         GOING STRAIGHT         S         PASS CAR/VAN           088A         0.75         52/26/2001         150         DSLOWING         S         PASS CAR/VAN           088A         0.75         72/28/2001         150         DSLOWING	088A	0.75	3/30/2001	1750	PDO	GOING STRAIGHT	W	PASS CAR/VAN		
688A         0.75         9/21/2001         050         PDG         GOING STRAIGHT         N         PASS CAR/VAN           088A         0.75         12/4/2001         1740         PDG         MAIKING LEFT TURN         W         PASS CAR/VAN           088A         0.75         12/27/2002         1070         PDO         UNKNOWN         N         PICKUP TRUCK/UTILITY VAN           088A         0.75         12/27/2002         2200         INJ         GOING STRAIGHT         W         PASS CAR/VAN           088A         0.75         11/8/2003         1143         PDO         MAKING LEFT TURN         E         PASS CAR/VAN           088A         0.75         11/8/2003         1143         PDO         MAKING LEFT TURN         W         PASS CAR/VAN           088A         0.75         11/8/2003         1143         PDO         MAKING LEFT TURN         W         PASS CAR/VAN           088A         0.75         12/18/2002         1061         INJ         GOING STRAIGHT         S         PASS CAR/VAN           088A         0.75         52/26/2001         150         DSLOWING         S         PASS CAR/VAN           088A         0.75         72/28/2001         150         DSLOWING	088A	0.75	8/11/2001	1945	PDO	GOING STRAIGHT	S	PASS CAR/VAN		
088A   0.75   12/4/2001   1740   PDO   MAKING LEFT TURN   W   PASS CAR/VAN		0.75					N			
088A   0.75   2/25/2002   0730   PDD   UNKNOWN   N   PICKUP TRUCK/UTILITY VAN     088A   0.75   12/27/2002   2200   INJ   GOING STRAIGHT   W   PASS CAR/VAN     088A   0.75   5/22/2003   0832   INJ   MAKING LEFT TURN   E   PASS CAR/VAN     088A   0.75   11/8/2003   1143   PDD   MAKING LEFT TURN   W   PASS CAR/VAN     088A   0.75   8/18/2002   0016   INJ   GOING STRAIGHT   S   PASS CAR/VAN     UK   PASS CAR/VAN     088A   0.75   12/31/2003   2220   INJ   WEAVING   S   PICKUP TRUCK/UTILITY VAN   W   PASS CAR/VAN   UK   PASS CAR/VAN   088A   0.75   5/26/2001   0201   PDD   SLOWING   S   PASS CAR/VAN   O88A   0.75   5/26/2001   0201   PDD   SLOWING   S   PASS CAR/VAN   O88A   0.75   7/28/2001   1900   PDD   GOING STRAIGHT   N   PASS CAR/VAN   O88A   0.75   8/26/2001   0305   PDD   GOING STRAIGHT   N   PASS CAR/VAN   O88A   0.75   8/26/2001   1305   INJ   GOING STRAIGHT   N   PASS CAR/VAN   O88A   0.75   8/26/2001   1305   INJ   GOING STRAIGHT   N   PASS CAR/VAN   O88A   0.75   12/2/2001   1000   PDD   GOING STRAIGHT   N   PASS CAR/VAN   O88A   0.75   12/2/2001   1500   PDD   GOING STRAIGHT   N   PASS CAR/VAN   O88A   0.75   12/2/2001   1500   PDD   GOING STRAIGHT   N   PASS CAR/VAN   O88A   0.75   12/2/2001   1500   PDD   GOING STRAIGHT   N   PASS CAR/VAN   O88A   0.75   12/2/2001   1500   PDD   GOING STRAIGHT   N   PASS CAR/VAN   O88A   0.75   3/2/2002   0909   PDD   UNKNOWN   N   PASS CAR/VAN   O88A   0.75   3/2/2002   0909   PDD   UNKNOWN   N   PASS CAR/VAN   O88A   0.75   8/29/2002   1505   INJ   GOING STRAIGHT   N   PASS CAR/VAN   O88A   0.75   8/29/2001   1605   PDD   GOING STRAIGHT   N   PASS CAR/VAN   O88A   0.75   8/29/2002   1605   PDD   GOING STRAIGHT   N   PASS CAR/VAN   O88A   0.75   8/29/2002   1605   PDD   GOING STRAIGHT   N   PASS CAR/VAN   O88A   0.75   8/29/2002   1605   PDD   GOING STRAIGHT   N   PASS CAR/VAN   O88A   0.75   8/29/2002   1605   PDD   GOING STRAIGHT   N   PASS CAR/VAN   O88A   0.75   8/29/2002   1005   PDD   GOING STRAIGHT   N   PASS CAR/VAN   O88A   0.75   8/29/2002   1005   PDD		0.75					W			
088A   0.75   12/27/202   2200   N.   GOING STRAIGHT   W   PASS CAR/VAN		0.75					N			
088A   0.75   5/23/2003   0832   INJ   MAKING LEFT TURN   E   PASS CAR/VAN										
DRSA										
088A   0.75   8/18/2002   0016   INJ   COING STRAIGHT   S   PASS CAR/VAN   UK   PASS CAR/VAN										
B88A									UK	PASS CAR/VAN
088A										
088A         0.75         6/16/2001         1217   INJ         GOING STRAIGHT         N         PASS CAR/VAN           088A         0.75         7/28/2001         1900         PDO GOING STRAIGHT         N         PASS CAR/VAN           088A         0.75         8/5/2001         1235         INJ         GOING STRAIGHT         N         PASS CAR/VAN           088A         0.75         8/26/2001         1355         INJ         GOING STRAIGHT         N         MOTORCYCLE           088A         0.75         11/10/2001         1101         PDO         GOING STRAIGHT         N         PASS CAR/VAN           088A         0.75         11/20/2001         1500         PDO         GOING STRAIGHT         N         PASS CAR/VAN           088A         0.75         11/30/2002         1510         INJ         GOING STRAIGHT         N         PASS CAR/VAN           088A         0.75         1/30/2002         1510         INJ         GOING STRAIGHT         N         PASS CAR/VAN           088A         0.75         3/62/2002         1900         INJ         GOING STRAIGHT         N         PASS CAR/VAN           088A         0.75         3/62/2002         1900         INJ         ROING STRAIGHT<										
Desarro										
088A   0.75   8/5/2001   0230   PDO   GOING STRAIGHT   N   PASS CAR/VAN										
088A         0.75         8/26/2001   1355   INJ   GOING STRAIGHT         N MOTORCYCLE           088A         0.75         11/17/2001   1011   PDO   GOING STRAIGHT         N PASS CAR/VAN           088A         0.75         12/9/2001   1500   PDO   GOING STRAIGHT         N PASS CAR/VAN           088A         0.75         1/30/2002   1510   INJ   GOING STRAIGHT         N PASS CAR/VAN           088A         0.75         3/8/2002   0909   PDO   UNKNOWN         N PASS CAR/VAN           088A         0.75         4/27/2002   0150   INJ   GOING STRAIGHT         N PASS CAR/VAN           088A         0.75         4/27/2002   1650   INJ   GOING STRAIGHT         N PASS CAR/VAN           088A         0.75         9/1/2002   1900   PDO   GOING STRAIGHT         W PASS CAR/VAN           088A         0.75         9/1/2002   1900   PDO   GOING STRAIGHT         N PASS CAR/VAN           088A         0.75         9/1/2002   1900   PDO   GOING STRAIGHT         N PASS CAR/VAN           088A         0.75         9/1/2002   1900   PDO   GOING STRAIGHT         N PASS CAR/VAN           088A         0.75         9/1/2001   1450   INJ   CHANGING LANES         N PASS CAR/VAN           088A         0.75         9/1/2001   1608   PDO   MAKING LEFT TURN         W PICKUP TRUCK/UTILITY VAN           088A         0.75         8/31										
088A   0.75   11/17/2001   1011   PDC   GOING STRAIGHT   N   PASS CAR/VAN   N   PASS CA										
088A         0.75         12/9/2001         1500         PDO         GOING STRAIGHT         N         PASS CAR/VAN           088A         0.75         1/30/2002         1510         INJ         GOING STRAIGHT         N         PASS CAR/VAN           088A         0.75         3/8/2002         1099         PDO INKNOWN         N         PASS CAR/VAN           088A         0.75         4/27/2002         1150         INJ         GOING STRAIGHT         N         PASS CAR/VAN           088A         0.75         8/29/2002         1635         PDO         GOING STRAIGHT         W         PASS CAR/VAN           088A         0.75         9/1/2002         1900         PDO         GOING STRAIGHT         N         PASS CAR/VAN           088A         0.75         19/1/2001         1900         PDO         GOING STRAIGHT         N         PASS CAR/VAN           088A         0.75         10/5/2003         1450         INJ         CHANGING LANES         N         PASS CAR/VAN           088A         0.75         5/5/2001         1608         PDO         MAKING LEFT TURN         W         PICKUP TRUCK/UTILITY VAN           088A         0.75         8/31/2002         1600         PDO										
088A   0.75   1/30/2002   1510   INJ   GOING STRAIGHT   N   PASS CAR/VAN										
088A   0.75   3/8/2002   0909   PDO   UNKNOWN   N   PASS CAR/VAN     088A   0.75   4/27/2002   0150   INJ   GOING STRAIGHT   N   PASS CAR/VAN     088A   0.75   8/29/2002   1635   PDO   GOING STRAIGHT   W   PASS CAR/VAN     088A   0.75   9/1/2002   1900   PDO   GOING STRAIGHT   N   PASS CAR/VAN     088A   0.75   10/5/2003   1430   INJ   CHANGING LANES   N   PASS CAR/VAN     088A   0.75   5/5/2001   1608   PDO   MAKING LEFT TURN   W   PICKUP TRUCK/UTILITY VAN   088A   0.75   9/7/2001   0830   PDO   UNKNOWN   S   PASS CAR/VAN   088A   0.75   9/7/2001   0830   PDO   UNKNOWN   S   PASS CAR/VAN   088A   0.75   9/3/2002   1140   PDO   GOING STRAIGHT   N   PASS CAR/VAN   088A   0.75   9/3/2002   1140   PDO   GOING STRAIGHT   N   PASS CAR/VAN   088A   0.75   11/18/2002   1115   PDO   MAKING LEFT TURN   W   PICKUP TRUCK/UTILITY VAN   088A   0.75   9/3/2002   1140   PDO   GOING STRAIGHT   N   PASS CAR/VAN   N   PASS CAR/VAN   088A   0.75   5/5/2003   1806   PDO   CHANGING LANES   N   PASS CAR/VAN   N   PASS CAR/VA										
088A         0.75         4/27/2002 0150 IIJU GOING STRAIGHT         N         PASS CAR/VAN           088A         0.75         8/29/2002 1635 PDO GOING STRAIGHT         W         PASS CAR/VAN           088A         0.75         9/1/2002 1900 PDO GOING STRAIGHT         N         PASS CAR/VAN           088A         0.75         10/5/2003 1450 INJ CHANGING LANES         N         PASS CAR/VAN           088A         0.75         5/5/2001 1608 PDO MAKING LEFT TURN         W         PICKUP TRUCK/UTILITY VAN           088A         0.75         9/7/2001 0830 PDO UNKNOWN         S         PASS CAR/VAN           088A         0.75         8/31/2002 1620 PDO CHANGING LANES         S         PASS CAR/VAN           088A         0.75         9/3/3/2002 1140 PDO GOING STRAIGHT         N         PASS CAR/VAN           088A         0.75         9/3/3/2002 1150 PDO GOING STRAIGHT         N         PASS CAR/VAN           088A         0.75         1/18/2002 115 PDO GOING STRAIGHT         N         PASS CAR/VAN           088A         0.75         5/5/2003 1806 PDO CHANGING LANES         N         PASS CAR/VAN										
088A         0.75         8/29/2002   1835   PDO   GOING STRAIGHT         W PASS CAR/VAN           088A         0.75         9/1/2002   1900   PDO   GOING STRAIGHT         N PASS CAR/VAN           088A         0.75         10/5/2003   1450   INJ   CHANGING LANES         N PASS CAR/VAN           088A         0.75         5/5/2001   1608   PDO   MAKING LEFT TURN         W PICKUP TRUCK/UTILITY VAN           088A         0.75         9/7/2001   0830   PDO   UNKNOWN         S PASS CAR/VAN           088A         0.75         8/31/2002   1620   PDO   CHANGING LANES         S PASS CAR/VAN           088A         0.75         9/3/3/2002   1140   PDO   GOING STRAIGHT         N PASS CAR/VAN           088A         0.75         9/3/3/2002   1140   PDO   GOING STRAIGHT         N PASS CAR/VAN           088A         0.75         1/18/2002   1115   PDO   MAKING LEFT TURN         W PASS CAR/VAN           088A         0.75         5/5/2003   1806   PDO   CHANGING LANES         N PASS CAR/VAN										
088A         0.75         9/1/2002         1900         PDO         GOING STRAIGHT         N         PASS CAR/VAN           088A         0.75         10/5/2003         1450         INJ         CHANGING LANES         N         PASS CAR/VAN           088A         0.75         5/5/2001         1608         PDO         MAKING LEFT TURN         W         PICKUP TRUCK/UTILITY VAN           088A         0.75         9/7/2001         1830         PDO         UNKNOWN         S         PASS CAR/VAN           088A         0.75         8/31/2002         1620         PDO         CHANGING LANES         S         PASS CAR/VAN           088A         0.75         9/7/32002         1140         PDO         GOING STRAIGHT         N         PASS CAR/VAN           088A         0.75         11/18/2002         1151         PDO         MAKING LEFT TURN         W         PASS CAR/VAN           088A         0.75         5/5/2003         1806         PDO         CHANGING LANES         N         PASS CAR/VAN										
088A         0.75         10/5/2003         1450         INJ         CHANGING LANES         N         PASS CAR/VAN           088A         0.75         5/5/2001         1608         PDO         MAKING LEFT TURN         W         PICKUP TRUCK/UTLITY VAN           088A         0.75         9/7/2001         1080         PDO         INKNOWN         S         SAS CAR/VAN           088A         0.75         8/31/2002         1620         PDO         CHANGING LANES         S         PASS CAR/VAN           088A         0.75         9/1/3/2002         1140         PDO         GOING STRAIGHT         N         PASS CAR/VAN           088A         0.75         11/18/2002         115         PDO         MAKING LEFT TURN         W         PASS CAR/VAN           088A         0.75         5/5/2003         1806         PDO         CHANGING LANES         N         PASS CAR/VAN										<u> </u>
088A         0.75         5/5/2001 1808   PDO   MAKING LEFT TURN   W   PICKUP TRUCK/UTILITY VAN                       088A         0.75         9/7/2001 0830   PDO   UNKNOWN   S   PASS CAR/VAN                       088A         0.75         8/3/1/2002 1620   PDO   CHANGING LANES   S   PASS CAR/VAN                       088A         0.75         9/1/3/2002 1140   PDO   GOING STRAIGHT   N   PASS CAR/VAN                       088A         0.75         11/18/2002 1115   PDO   MAKING LEFT TURN   W   PASS CAR/VAN                       088A         0.75         5/5/2003 1806   PDO   CHANGING LANES   N   PASS CAR/VAN   N   PASS CAR/VAN										<u> </u>
088A         0.75         9/7/2001         0830         PDO         UNKNOWN         S         PASS CAR/VAN           088A         0.75         8/31/2002         1620         PDO         CHANGING LANES         S         PASS CAR/VAN           088A         0.75         9/13/2002         1140         PDO         GOING STRAIGHT         N         PASS CAR/VAN           088A         0.75         11/18/2002         1115         PDO         MAKING LEFT TURN         W         PASS CAR/VAN           088A         0.75         5/5/2003         1806         PDO         CHANGING LANES         N         PASS CAR/VAN         N         PASS CAR/VAN										
088A         0.75         8/31/2002         1620         PDO         CHANGING LANES         S         PASS CAR/VAN           088A         0.75         9/13/2002         1140         PDO         GOING STRAIGHT         N         PASS CAR/VAN           088A         0.75         11/18/2002         1115         PDO         MAKING LEFT TURN         W         PASS CAR/VAN           088A         0.75         5/5/2003         1806         PDO         CHANGING LANES         N         PASS CAR/VAN										
088A         0.75         9/13/2002   1140         PDO         GOING STRAIGHT         N         PASS CAR/VAN           088A         0.75         11/18/2002   1115         PDO         MAKING LEFT TURN         W         PASS CAR/VAN           088A         0.75         5/5/2003   1806         PDO         CHANGING LANES         N         PASS CAR/VAN           N         PASS CAR/VAN         N         PASS CAR/VAN         N										
088A         0.75         11/18/2002         1115         PDO         MAKING LEFT TURN         W         PASS CAR/VAN           088A         0.75         5/5/2003         1806         PDO         CHANGING LANES         N         PASS CAR/VAN         N         PASS CAR/VAN										
088A 0.75 5/5/2003 1806 PDO CHANGING LANES N PASS CAR/VAN N PASS CAR/VAN										
										DAGG GARAMAN
088A   0.75  9/9/2003 1025 PDO OTHER   S   PASS CAR/VAN									N	PASS CAR/VAN
	U88A	0.75	9/9/2003	1025	PDO	OTHER	S	PASS CAR/VAN		

hwy	mp	date	time	Sev	serial	location	road desc	vehicles	contour	condition	lighting	weather	limit	event 1
088A	0.75						AT INTERSECTION			DRY	DARK-LIGHTED	NONE	30	SIDESWIPE OPPOSITE DIRECTION
088A	0.75						AT INTERSECTION			DRY	DARK-LIGHTED	NONE	35	SIDESWIPE OPPOSITE DIRECTION
088A	0.75						AT INTERSECTION		STRAIGHT ON-GRADE		DAYLIGHT	NONE	30	SIDESWIPE OPPOSITE DIRECTION
088A		12/12/2003					AT INTERSECTION		STRAIGHT ON-LEVEL		DARK-LIGHTED	NONE	35	SIDESWIPE OPPOSITE DIRECTION
088A	0.75	5/2/2001					AT INTERSECTION				DARK-LIGHTED	NONE	UK	APPROACH TURN
088A	0.75	5/8/2001					AT INTERSECTION			DRY	DAYLIGHT	NONE	UK	APPROACH TURN
088A	0.75	5/8/2001					AT INTERSECTION			DRY	DAYLIGHT	NONE	UK	APPROACH TURN
088A	0.75	5/10/2001					AT DRIVEWAY ACCESS			DRY	DAYLIGHT	NONE	30	APPROACH TURN
088A	0.75	6/13/2001					AT INTERSECTION			WET	DAYLIGHT	RAIN	35	APPROACH TURN
088A	0.75	8/24/2001					AT INTERSECTION		UNKNOWN	UNKNOWN	UNKNOWN	UNKNOWN	UK	APPROACH TURN
088A	0.75	9/23/2001					AT INTERSECTION			DRY	DAYLIGHT	NONE	35	APPROACH TURN
088A	0.75	10/9/2001					AT INTERSECTION		STRAIGHT ON-GRADE		DAYLIGHT	NONE	35	APPROACH TURN
088A	0.75	1/1/2002					AT INTERSECTION		STRAIGHT ON-GRADE		DARK-LIGHTED	SNOW/SLEET/HAIL	35	APPROACH TURN
088A	0.75	2/13/2002					AT INTERSECTION		STRAIGHT ON-GRADE		DAYLIGHT	NONE	UK	
088A	0.75	5/3/2002					AT INTERSECTION		STRAIGHT ON-LEVEL		DAYLIGHT	NONE	10	APPROACH TURN
088A	0.75	7/17/2002					AT INTERSECTION			DRY	DARK-LIGHTED	NONE	35	APPROACH TURN
088A	0.75	9/21/2002	1505	INI	10/220	ON	AT INTERSECTION			DRY	DAYLIGHT ED	NONE	35	APPROACH TURN
088A		11/15/2002				ON	AT INTERSECTION			DRY	DARK-LIGHTED	NONE	35	APPROACH TURN
088A	0.75						AT INTERSECTION			DRY	DAYLIGHT ED	NONE	35	APPROACH TURN
088A	0.75	5/4/2003					AT INTERSECTION			DRY	DAYLIGHT	NONE	UK	APPROACH TURN
088A		11/15/2003					AT INTERSECTION			DRY	DAYLIGHT	NONE	35	APPROACH TURN
	0.75	1/2/2001					AT INTERSECTION			DRY	DAYLIGHT	NONE	UK	OVERTAKING TURN
088A 088A		11/20/2001					AT INTERSECTION  AT INTERSECTION			DRY	DAYLIGHT	NONE	UK 35	OVERTAKING TURN  OVERTAKING TURN
088A	0.75	5/5/2003					AT INTERSECTION  AT INTERSECTION			DRY	DAYLIGHT DARK-LIGHTED	NONE	35	OVERTAKING TURN  OVERTAKING TURN
	0.75						AT INTERSECTION  AT INTERSECTION				DAYLIGHTED DAYLIGHT	NONE		BICYCLE
088A													35 20	
A880	0.75						AT INTERSECTION			DRY	DARK-LIGHTED	NONE		LIGHT/UTILITY POLE
088A	0.75						AT INTERSECTION DELATED			DRY	DARK-LIGHTED	NONE ENOW/SLEET/LIAIL	30	CURB
A880	0.76	3/11/2001					INTERSECTION RELATED			WET	DAYLIGHT		UK	
A880	0.76	4/4/2001					AT DRIVEWAY ACCESS			DRY	DAYLIGHT	NONE	UK	
088A	0.76	5/5/2001					NON-INTERSECTION URBAN			WET	DARK-LIGHTED	NONE	35	REAR-END
A880	0.76	6/15/2001					INTERSECTION RELATED			DRY	DARK-LIGHTED	NONE	35	REAR-END
088A	0.76	8/23/2001					INTERSECTION RELATED		STRAIGHT ON-GRADE		DARK-LIGHTED	NONE	35	REAR-END
088A	0.76	9/15/2001					INTERSECTION RELATED			DRY	DARK-LIGHTED	NONE	35	REAR-END
088A	0.76	9/22/2001					NON-INTERSECTION URBAN			DRY	DARK-LIGHTED	NONE	35	REAR-END
088A	0.76	11/3/2001					INTERSECTION RELATED				DARK-LIGHTED	NONE	35	REAR-END
088A		11/17/2001					INTERSECTION RELATED			DRY	DARK-LIGHTED	NONE	35	REAR-END
088A		12/14/2001					INTERSECTION RELATED		STRAIGHT ON-GRADE		DARK-LIGHTED	NONE	35	REAR-END
088A	0.76	8/19/2003					NON-INTERSECTION URBAN		STRAIGHT ON-GRADE		DAYLIGHT	NONE	35	SIDESWIPE SAME DIRECTION
088A	0.77	2/3/2001					INTERSECTION RELATED		STRAIGHT ON-GRADE		DARK-LIGHTED	NONE	35	REAR-END
088A	0.77	3/2/2001					INTERSECTION RELATED		UNKNOWN	UNKNOWN	UNKNOWN	UNKNOWN	UK	REAR-END
A880	0.77	5/27/2001	2055	PDO	055643	ON	INTERSECTION RELATED		STRAIGHT ON-LEVEL		DARK-LIGHTED	NONE	35	REAR-END
088A	0.77	9/27/2002					NON-INTERSECTION URBAN		STRAIGHT ON-GRADE		DAYLIGHT	NONE	35	REAR-END
088A	0.77						AT DRIVEWAY ACCESS		STRAIGHT ON-GRADE		DAYLIGHT	NONE	20	REAR-END
A880		8/13/2003					AT INTERSECTION		STRAIGHT ON-LEVEL		DAYLIGHT	NONE	10	REAR-END
088A		10/28/2001					NON-INTERSECTION URBAN		UNKNOWN		UNKNOWN	UNKNOWN	UK	SIDESWIPE SAME DIRECTION
A880		11/19/2001					NON-INTERSECTION URBAN				DAYLIGHT	NONE	35	SIDESWIPE SAME DIRECTION
A880		5/19/2002					NON-INTERSECTION URBAN			DRY	DAWN OR DUSK	NONE	35	SIDESWIPE SAME DIRECTION
A880	0.77	3/3/2003					INTERSECTION RELATED			DRY	DAYLIGHT	NONE	05	SIDESWIPE SAME DIRECTION
088A	0.78	5/23/2001					NON-INTERSECTION URBAN			DRY	DAYLIGHT	NONE	20	REAR-END
088A		11/24/2001					INTERSECTION RELATED			DRY	DARK-LIGHTED	NONE	35	REAR-END
A880		12/14/2001					AT INTERSECTION			DRY	DARK-LIGHTED	NONE	30	REAR-END
088A	0.79	3/30/2001					NON-INTERSECTION URBAN			DRY	DAYLIGHT	NONE	35	SIDESWIPE SAME DIRECTION
A880	0.8	4/21/2003					INTERSECTION RELATED			DRY	DAYLIGHT	NONE	UK	
A880	0.81	12/5/2002					AT INTERSECTION		STRAIGHT ON-GRADE		DAYLIGHT	NONE		BROADSIDE
088A		11/15/2001					AT INTERSECTION		STRAIGHT ON-LEVEL		DARK-LIGHTED	NONE	35	REAR-END
088A	0.81	10/9/2002					AT INTERSECTION			DRY	DAYLIGHT	NONE	35	REAR-END
A880		10/20/2002					AT INTERSECTION			DRY	DAYLIGHT	NONE	30	REAR-END
A880	0.81	6/8/2003					AT INTERSECTION			DRY	DAYLIGHT	NONE	25	REAR-END
088A		10/26/2002					AT INTERSECTION				DAYLIGHT	NONE	35	OVERTAKING TURN
088A	0.81						NON-INTERSECTION URBAN		STRAIGHT ON-GRADE		DAYLIGHT	NONE	35	CURB
088A	0.82						INTERSECTION RELATED		STRAIGHT ON-GRADE		DAYLIGHT	NONE	UK	REAR-END
088A	0.82						NON-INTERSECTION URBAN		STRAIGHT ON-LEVEL		DAYLIGHT	NONE	35	REAR-END
088A	0.82	8/10/2001					NON-INTERSECTION URBAN			WET	DARK-LIGHTED	RAIN	35	SIDESWIPE SAME DIRECTION
088A	0.83	10/14/2001					NON-INTERSECTION URBAN				DAWN OR DUSK	NONE	35	REAR-END
A880	0.83	2/22/2002					NON-INTERSECTION URBAN			DRY	DAYLIGHT	NONE	35	REAR-END
A880	0.83	5/23/2001	0100	PDO	055209	ON	NON-INTERSECTION URBAN			DRY	DARK-LIGHTED	NONE	30	SIDESWIPE SAME DIRECTION
088A	0.84	8/21/2001					AT DRIVEWAY ACCESS		STRAIGHT ON-LEVEL	DRY	DAYLIGHT	NONE	35	REAR-END
088A	0.84	9/16/2002	1444	PDO	103844	ON	NON-INTERSECTION URBAN		STRAIGHT ON-LEVEL		DAYLIGHT	NONE		REAR-END
088A	0.84	11/22/2002	1307	PDO	127641	ON	NON-INTERSECTION URBAN		STRAIGHT ON-GRADE		DAYLIGHT	NONE		REAR-END
088A		12/27/2002					INTERSECTION RELATED		STRAIGHT ON-LEVEL		DARK-LIGHTED	NONE		REAR-END
088A		11/15/2001					NON-INTERSECTION URBAN		STRAIGHT ON-LEVEL		DARK-LIGHTED	NONE		PEDESTRIAN (ALL OTHER)
088A		7/2/2001					NON-INTERSECTION URBAN	2	STRAIGHT ON-LEVEL		DAYLIGHT	NONE		
088A		3/21/2002					INTERSECTION RELATED		STRAIGHT ON-LEVEL		DAYLIGHT	NONE		SIDESWIPE SAME DIRECTION
088A		8/23/2003					NON-INTERSECTION URBAN		STRAIGHT ON-LEVEL		DAYLIGHT	NONE	35	
088A	0.85						NON-INTERSECTION URBAN		STRAIGHT ON-GRADE		DAYLIGHT	NONE		SIDESWIPE SAME DIRECTION
088A		2/22/2001					AT DRIVEWAY ACCESS		STRAIGHT ON-LEVEL		DAYLIGHT	NONE		APPROACH TURN
088A	0.85						AT DRIVEWAY ACCESS		STRAIGHT ON-LEVEL		DAYLIGHT	NONE		BROADSIDE
088A		3/21/2001					AT DRIVEWAY ACCESS		STRAIGHT ON-LEVEL		DAYLIGHT	NONE	35	
088A	0.86						NON-INTERSECTION URBAN		STRAIGHT ON-LEVEL		DAYLIGHT	NONE		REAR-END
		11/21/2001					NON-INTERSECTION URBAN		STRAIGHT ON-LEVEL		DARK-LIGHTED	NONE		REAR-END
088A			11000		1.20100	U-14	PARTICION OF THE PROPERTY OF T		O OIN-LL VEL	p	S. IIII LIGHTLD		100	PACE OF LINE

hwv	mp date time sev event_2	event_3	mhe	dir 1	vehicle 1	driver 1	factor 1	speed_1
088A	0.75 8/18/2002 0015 PDO		SIDESWIPE OPPOSITE DIRECTION	S	PICKUP TRUCK/UTILITY VAN	UNKNOWN	UNKNOWN	ÚK –
088A	0.75 5/24/2003 2220 PDO		SIDESWIPE OPPOSITE DIRECTION	S	HIT & RUN - UNKNOWN	NOT OBSERVED	UNKNOWN	UK
088A	0.75 12/8/2003 0817 INJ SIDESWIPE SAME DIRECTION		SIDESWIPE OPPOSITE DIRECTION		PASS CAR/VAN	NO IMPAIRMENT	DRIVER INEXPERIENCE	UK
088A	0.75   12/12/2003   2355   INJ		SIDESWIPE OPPOSITE DIRECTION	N I	PASS CAR/VAN	NOT OBSERVED	NONE APPARENT	UK
088A	0.75 5/2/2001 0015 PDO		APPROACH TURN		HIT & RUN - UNKNOWN	NO IMPAIRMENT	NONE APPARENT	35
088A	0.75 5/8/2001 1615 PDO				PASS CAR/VAN	NO IMPAIRMENT	NONE APPARENT	UK
088A	0.75 5/8/2001 1900 INJ				PASS CAR/VAN	NO IMPAIRMENT	DRIVER INEXPERIENCE	UK
A880	0.75 5/10/2001 1740 PDO		APPROACH TURN		HIT & RUN - UNKNOWN	NOT OBSERVED	DRIVER INEXPERIENCE	35
088A	0.75 6/13/2001 1551 PDO		APPROACH TURN		HIT & RUN - UNKNOWN	NOT OBSERVED	UNKNOWN	UK
088A	0.75 8/24/2001 1820 INJ		APPROACH TURN		HIT & RUN - UNKNOWN	UNKNOWN	UNKNOWN	UK
A880	0.75 9/23/2001 1330 PDO		APPROACH TURN		HIT & RUN - UNKNOWN	ALCOHOL	NONE APPARENT	30
088A	0.75 10/9/2001 1607 INJ BROADSIDE		APPROACH TURN		PASS CAR/VAN	NO IMPAIRMENT	DRIVER INEXPERIENCE	UK
088A	0.75 1/1/2002 1640 PDO				PASS CAR/VAN	ALCOHOL	ILLNESS	UK
088A	0.75 2/13/2002 1245 PDO				PICKUP TRUCK/UTILITY VAN	NO IMPAIRMENT	NONE APPARENT	UK
088A	0.75 5/3/2002 1015 PDO				PASS CAR/VAN	NO IMPAIRMENT	NONE APPARENT	30
088A	0.75 7/17/2002 0435 PDO				PICKUP TRUCK/UTILITY VAN	NO IMPAIRMENT	DRIVER INEXPERIENCE	25
088A	0.75 9/21/2002 1505 INJ				PASS CAR/VAN	NO IMPAIRMENT	NONE APPARENT	05
A880	0.75 11/15/2002 1745 PDO				PICKUP TRUCK/UTILITY VAN	UNKNOWN NO IMPAIRMENT	UNKNOWN	30 25
088A 088A	0.75 2/19/2003 1320 INJ 0.75 5/4/2003 1535 PDO		APPROACH TURN APPROACH TURN		PASS CAR/VAN PASS CAR/VAN	UNKNOWN	NONE APPARENT UNKNOWN	UK
	0.75 3/4/2003 1333 FDO 0.75 11/15/2003 1625 INJ				PASS CAR/VAN	NO IMPAIRMENT	NONE APPARENT	
088A 088A	0.75 1/12/2003 1625 INJ 0.75 1/2/2001 1046 INJ				PASS CAR/VAN PICKUP TRUCK/UTILITY VAN	NO IMPAIRMENT		10 30
088A	0.75 11/20/2001 0755 PDO		OVERTAKING TURN		PASS CAR/VAN	NO IMPAIRMENT	NONE APPARENT	UK
088A	0.75   17/20/2001   0755   PDO   0.75   5/5/2003   2222   INJ				MOTORCYCLE	NO IMPAIRMENT		30
088A	0.75 6/22/2002 0745 INJ	1	BICYCLE		PASS CAR/VAN	UNKNOWN	NONE APPARENT	05
088A	0.75 3/13/2003 1928 PDO				PASS CAR/VAN	NO IMPAIRMENT	DRIVER PREOCCUPIED	35
088A	0.75	1			PASS CAR/VAN	NOT OBSERVED	NONE APPARENT	UK
088A	0.76 3/11/2001 1300 PDO	1			PASS CAR/VAN	NO IMPAIRMENT	UNKNOWN	UK
088A	0.76 4/4/2001 1550 PDO	1	REAR-END		HIT & RUN - UNKNOWN	UNKNOWN	NONE APPARENT	UK
088A	0.76 5/5/2001 2005 INJ		REAR-END		PASS CAR/VAN	ALCOHOL	NONE APPARENT	UK
088A	0.76 6/15/2001 2200 PDO		REAR-END		PASS CAR/VAN	NO IMPAIRMENT	DRIVER INEXPERIENCE	15
088A	0.76 8/23/2001 2335 PDO				HIT & RUN - UNKNOWN	NOT OBSERVED	UNKNOWN	20
088A	0.76 9/15/2001 0510 INJ				HIT & RUN - UNKNOWN	NOT OBSERVED	UNKNOWN	UK
088A	0.76 9/22/2001 2245 PDO		REAR-END	N I	HIT & RUN - UNKNOWN	NO IMPAIRMENT	NONE APPARENT	UK
088A	0.76 11/3/2001 2145 PDO				PASS CAR/VAN	NO IMPAIRMENT	NONE APPARENT	35
088A	0.76 11/17/2001 0130 PDO				PASS CAR/VAN	NOT OBSERVED	UNKNOWN	UK
088A	0.76 12/14/2001 1945 INJ		REAR-END	N I	PASS CAR/VAN	NOT OBSERVED	NONE APPARENT	UK
088A	0.76 8/19/2003 0955 PDO		SIDESWIPE SAME DIRECTION	N I	PICKUP TRUCK/UTILITY VAN	NOT OBSERVED	DRIVER PREOCCUPIED	30
088A	0.77 2/3/2001 1900 INJ		REAR-END	N I	PASS CAR/VAN	NO IMPAIRMENT	DRIVER PREOCCUPIED	UK
088A	0.77 3/2/2001 2315 PDO		REAR-END	N I	HIT & RUN - UNKNOWN	UNKNOWN	UNKNOWN	UK
088A	0.77 5/27/2001 2055 PDO		REAR-END	N I	PASS CAR/VAN	UNKNOWN	UNKNOWN	UK
088A	0.77 9/27/2002 0905 PDO		REAR-END	N I	PASS CAR/VAN	NO IMPAIRMENT	DRIVER PREOCCUPIED	30
088A	0.77 5/30/2003 1130 INJ				PASS CAR/VAN	NO IMPAIRMENT	NONE APPARENT	35
088A	0.77 8/13/2003 1355 INJ				PASS CAR/VAN	NO IMPAIRMENT	NONE APPARENT	35
088A	0.77   10/28/2001   1755   PDO				HIT & RUN - UNKNOWN	UNKNOWN	UNKNOWN	UK
A880	0.77   11/19/2001   1650   PDO				HIT & RUN - UNKNOWN	NOT OBSERVED	NONE APPARENT	UK
088A	0.77 5/19/2002 2000 INJ				PASS CAR/VAN	NOT OBSERVED	UNKNOWN	UK
088A	0.77 3/3/2003 1550 PDO				TRUCK GVW <= 10K LBS	UNKNOWN	NONE APPARENT	35
088A	0.78 5/23/2001 1415 PDO		REAR-END		PASS CAR/VAN	NO IMPAIRMENT	NONE APPARENT	30
088A	0.78 11/24/2001 2040 PDO		REAR-END		HIT & RUN - UNKNOWN	NOT OBSERVED	NONE APPARENT	UK
088A	0.79 12/14/2001 1655 PDO		REAR-END		PASS CAR/VAN	NO IMPAIRMENT	NONE APPARENT	15
088A	0.79 3/30/2001 1745 PDO		SIDESWIPE SAME DIRECTION		HIT & RUN - UNKNOWN	NOT OBSERVED	NONE APPARENT	UK
088A 088A	0.8 4/21/2003 0820 PDO 0.81 12/5/2002 1240 PDO				PASS CAR/VAN PASS CAR/VAN	NO IMPAIRMENT NO IMPAIRMENT	NONE APPARENT NONE APPARENT	35 UK
088A	0.81 11/15/2001 1900 PDO		REAR-END		HIT & RUN - UNKNOWN	NOT OBSERVED	DRIVER INEXPERIENCE	30
088A	0.81   11/15/2001   1900   PDO		REAR-END		PASS CAR/VAN	NO IMPAIRMENT	DRIVER INEXPERIENCE	20
088A	0.81 10/9/2002 1400 PDO 0.81 10/20/2002 1625 PDO				PICKUP TRUCK/UTILITY VAN	ALCOHOL	NONE APPARENT	30
088A	0.81 6/8/2003 1522 PDO	1			PASS CAR/VAN	NO IMPAIRMENT	NONE APPARENT	25
088A	0.81 10/26/2002 1350 PDO	1			PASS CAR/VAN	NO IMPAIRMENT		30
088A	0.81 3/24/2003 1040 PDO		CURB		PASS CAR/VAN	NO IMPAIRMENT		35
088A	0.82 5/14/2001 0945 INJ		REAR-END		PICKUP TRUCK/UTILITY VAN	NO IMPAIRMENT		UK
088A	0.82 2/22/2002 1705 PDO		REAR-END		PASS CAR/VAN	NO IMPAIRMENT		25
088A	0.82 8/10/2001 1730 PDO				HIT & RUN - UNKNOWN	NOT OBSERVED	NONE APPARENT	10
088A	0.83 10/14/2001 1840 PDO				PASS CAR/VAN		NONE APPARENT	10
088A	0.83 2/22/2002 1640 INJ				PASS CAR/VAN		NONE APPARENT	20
088A	0.83 5/23/2001 0100 PDO			N I	HIT & RUN - UNKNOWN	UNKNOWN	UNKNOWN	35
088A	0.84 8/21/2001 1815 PDO		REAR-END		PICKUP TRUCK/UTILITY VAN	NO IMPAIRMENT	NONE APPARENT	35
A880	0.84 9/16/2002 1444 PDO			N I	PASS CAR/VAN		NONE APPARENT	10
088A	0.84 11/22/2002 1307 PDO				PASS CAR/VAN	NO IMPAIRMENT		UK
088A	0.84 12/27/2002 1755 PDO				PASS CAR/VAN	UNKNOWN	UNKNOWN	15
088A	0.85 11/15/2001 2046 INJ				UNKNOWN	ALCOHOL	UNKNOWN	UK
088A	0.85 7/2/2001 1405 PDO		SIDESWIPE SAME DIRECTION		PASS CAR/VAN	NOT OBSERVED	UNKNOWN	UK
A880	0.85 3/21/2002 0835 PDO				PASS CAR/VAN	UNKNOWN	UNKNOWN	UK
088A	0.85 8/23/2003 1627 INJ				PASS CAR/VAN	NO IMPAIRMENT		37
A880	0.85 9/4/2003 0850 PDO				PICKUP TRUCK/UTILITY VAN	NO IMPAIRMENT		30
088A	0.85 2/22/2001 1600 PDO		APPROACH TURN		PASS CAR/VAN	NO IMPAIRMENT		15
088A	0.85 6/9/2003 1715 PDO				PASS CAR/VAN	NO IMPAIRMENT		UK
088A	0.86 3/21/2001 1340 INJ				PICKUP TRUCK/UTILITY VAN	NO IMPAIRMENT		05
088A	0.86 5/6/2001 1355 INJ				PASS CAR/VAN	NO IMPAIRMENT		25
A880	0.86 11/21/2001 1830 PDO		REAR-END	N I	PASS CAR/VAN	UNKNOWN	DRIVER INEXPERIENCE	UK

			La				T		
		date					vehicle_2	dır_3	vehicle_3
088A	0.75					N	PASS CAR/VAN		
A880	0.75	12/8/2003				N	PICKUP TRUCK/UTILITY VAN		PASS CAR/VAN
088A 088A	0.75 0.75					N	PASS CAR/VAN PASS CAR/VAN	N	PASS CAR/VAN
		12/12/2003			GOING STRAIGHT MAKING LEFT TURN	S			
088A	0.75					S	PASS CAR/VAN		
A880	0.75 0.75				MAKING LEFT TURN MAKING LEFT TURN	N	PASS CAR/VAN		
088A 088A	0.75					N	PASS CAR/VAN PASS CAR/VAN		
088A	0.75	6/13/2001			MAKING LEFT TURN	W	PICKUP TRUCK/UTILITY VAN	N	PASS CAR/VAN W/TRL
088A	0.75	8/24/2001	1820			N	HIT & RUN - UNKNOWN	IN	FASS CAR/VAIN W/TRL
088A	0.75	9/23/2001				S	PASS CAR/VAN		
088A	0.75	10/9/2001	1607			E	PASS CAR/VAN	E	PASS CAR/VAN
088A	0.75	1/1/2002				S	PASS CAR/VAN	-	I ASS CARVAIN
088A	0.75	2/13/2002			MAKING LEFT TURN	E	PICKUP TRUCK/UTILITY VAN		
088A	0.75	5/3/2002			MAKING LEFT TURN	E	PASS CAR/VAN		
088A	0.75	7/17/2002			MAKING LEFT TURN	S	PICKUP TRUCK/UTILITY VAN		
088A	0.75	9/21/2002				S	PASS CAR/VAN		
088A	0.75					N	PICKUP TRUCK/UTILITY VAN		
088A	0.75	2/19/2003				N	PICKUP TRUCK/UTILITY VAN		
088A	0.75	5/4/2003			GOING STRAIGHT	W	PASS CAR/VAN	E	PICKUP TRUCK/UTILITY VAN
088A	0.75	11/15/2003	1625		MAKING LEFT TURN	S	TRUCK GVW > 10K/BUSSES > 15 PEOPLE	f	
088A	0.75	1/2/2001	1046		MAKING LEFT TURN	S	TRUCK GVW <= 10K LBS	1	
088A	0.75					S	PICKUP TRUCK/UTILITY VAN	1	
088A	0.75	5/5/2003			MAKING RIGHT TURN	N	MOTORCYCLE	1	
088A	0.75	6/22/2002			MAKING RIGHT TURN	S	BICYCLE	1	
088A	0.75				GOING STRAIGHT			1	
088A	0.75				MAKING RIGHT TURN				
088A	0.76					N	HIT & RUN - UNKNOWN		
088A	0.76	4/4/2001			MAKING RIGHT TURN	S	PASS CAR/VAN		
088A	0.76	5/5/2001				S	PASS CAR/VAN		
088A	0.76	6/15/2001			SLOWING	N	PASS CAR/VAN	N	PASS CAR/VAN
A880	0.76	8/23/2001	2335	PDO	GOING STRAIGHT	N	PASS CAR/VAN		
A880	0.76	9/15/2001	0510	INJ	GOING STRAIGHT	N	PASS CAR/VAN	N	PASS CAR/VAN
088A	0.76				GOING STRAIGHT	N	PASS CAR/VAN		
088A	0.76					N	PASS CAR/VAN		
088A						N	PASS CAR/VAN		
088A						N	PASS CAR/VAN		
088A	0.76	8/19/2003				N	PASS CAR/VAN		
A880	0.77					N	PASS CAR/VAN		
A880	0.77	3/2/2001				N	PASS CAR/VAN		
A880	0.77	5/27/2001				N	PASS CAR/VAN		
A880	0.77	9/27/2002				N	PASS CAR/VAN		
088A	0.77	5/30/2003				N	PASS CAR/VAN	1	
088A	0.77	8/13/2003			GOING STRAIGHT	N	PICKUP TRUCK/UTILITY VAN	N	PASS CAR/VAN
088A	0.77	10/28/2001			CHANGING LANES	S	PASS CAR/VAN		
A880		11/19/2001				N	PASS CAR/VAN		
088A	0.77	5/19/2002				S	PASS CAR/VAN		
A880	0.77					N	PASS CAR/VAN		LINUALOWAL
A880	0.78	5/23/2001			GOING STRAIGHT	S	PASS CAR/VAN	-	UNKNOWN
088A		11/24/2001				N	PASS CAR/VAN	N	PASS CAR/VAN
088A	0.79					S	PICKUP TRUCK/UTILITY VAN	1	
088A	0.79	3/30/2001				S	PICKUP TRUCK/UTILITY VAN		
088A	0.8					N	PICKUP TRUCK/UTILITY VAN		
088A		12/5/2002 11/15/2001				N	PASS CAR/VAN	1	<u> </u>
088A 088A	0.81 0.81	10/9/2002				N N	PICKUP TRUCK/UTILITY VAN PASS CAR/VAN	UK	PASS CAR/VAN
088A		10/9/2002				N	PASS CAR/VAN		PASS CAR/VAN
088A	0.81	6/8/2003				W	PASS CAR/VAN	υn	I AGO GAIVAAN
088A	0.81	10/26/2002				N	PASS CAR/VAN	+	
088A	0.81	3/24/2003			GOING STRAIGHT			+	
088A	0.81	5/14/2001				N	PASS CAR/VAN	+	
088A	0.82				GOING STRAIGHT	S	PASS CAR/VAN	+	
088A	0.82					N	PASS CAR/VAN	+	
088A	0.83					N	PASS CAR/VAN	+	
088A	0.83					N	PASS CAR/VAN	UK	PASS CAR/VAN
088A	0.83					N	PICKUP TRUCK/UTILITY VAN	1-11	
088A	0.84					N	PASS CAR/VAN	+	
088A	0.84					N	PICKUP TRUCK/UTILITY VAN	1	
088A	0.84					N	PASS CAR/VAN	1	
088A						N	PASS CAR/VAN		
088A		11/15/2001				S	PICKUP TRUCK/UTILITY VAN	1	
088A	0.85				GOING STRAIGHT	S	PASS CAR/VAN	1	
088A	0.85					N	PASS CAR/VAN		
088A	0.85					N	PICKUP TRUCK/UTILITY VAN		
088A	0.85	9/4/2003	0850	PDO	GOING STRAIGHT	N	PICKUP TRUCK/UTILITY VAN		
088A	0.85					N	PASS CAR/VAN		
088A	0.85	6/9/2003	1715	PDO		N	PASS CAR/VAN		
A880	0.86	3/21/2001	1340	INJ	GOING STRAIGHT	N	PASS CAR/VAN		
088A	0.86					N	PASS CAR/VAN	UK	UNKNOWN
A880	0.86	11/21/2001	1830	PDO	GOING STRAIGHT	N	PASS CAR/VAN		
		_	_	_		_		_	

hwy	mp date	timo	001/	coriol	location	road desc	vohiolog	contour	condition	lighting	weather	limit	event 1
088A	mp date 0.86 2/20/200			serial		AT DRIVEWAY ACCESS			DRY	DARK-LIGHTED	NONE	35	REAR-END
088A	0.86 7/30/200					NON-INTERSECTION URBAN			DRY	DAYLIGHT ED	NONE	35	REAR-END
088A	0.86 6/15/200					NON-INTERSECTION URBAN			DRY	DARK-LIGHTED	NONE	35	SIDESWIPE SAME DIRECTION
088A	0.87 1/15/200					AT INTERSECTION		STRAIGHT ON-GRADE		DAYLIGHT	NONE	25	BROADSIDE
088A	0.87 2/28/200					AT DRIVEWAY ACCESS			DRY	DAYLIGHT			BROADSIDE
088A	0.87 9/29/200	1 1045	PDO	104253	ON	AT DRIVEWAY ACCESS	2	STRAIGHT ON-LEVEL	DRY	DAYLIGHT	NONE	01	BROADSIDE
088A	0.87 1/2/200	2 1350	INJ	000159	ON	AT INTERSECTION	2	STRAIGHT ON-LEVEL	DRY	DAYLIGHT	NONE	35	BROADSIDE
088A	0.87 5/20/200					AT INTERSECTION			DRY	DAWN OR DUSK	NONE	25	BROADSIDE
088A	0.87 6/27/200					AT INTERSECTION			DRY	DAYLIGHT	NONE	25	BROADSIDE
088A				070375		AT INTERSECTION			DRY	DAYLIGHT	NONE	35	BROADSIDE
088A	0.87 9/18/200					AT INTERSECTION			DRY	DAYLIGHT	NONE	35	BROADSIDE
088A 088A	0.87 9/24/200 0.87 7/10/200					AT INTERSECTION AT INTERSECTION		STRAIGHT ON-LEVEL STRAIGHT ON-GRADE	DRY	DAYLIGHT DAYLIGHT	NONE NONE	25	BROADSIDE BROADSIDE
088A	0.87 7/22/200					AT INTERSECTION AT INTERSECTION			DRY	DAYLIGHT	NONE	35	BROADSIDE
088A	0.87 9/22/200					AT INTERSECTION			DRY	DAYLIGHT	NONE	10	BROADSIDE
088A	0.87 3/30/200					AT INTERSECTION			DRY	DAYLIGHT	NONE	30	HEAD-ON
088A	0.87 1/20/200					AT INTERSECTION	2	STRAIGHT ON-GRADE		DAYLIGHT	NONE	35	REAR-END
088A	0.87 6/23/200	1 2306	PDO	065513	ON	AT INTERSECTION			DRY	DARK-LIGHTED	NONE	35	REAR-END
088A	0.87 6/25/200					AT INTERSECTION		STRAIGHT ON-LEVEL		DAYLIGHT	NONE	25	REAR-END
088A	0.87 7/12/200					AT INTERSECTION		STRAIGHT ON-LEVEL		DAYLIGHT		UK	
088A				080541		AT INTERSECTION		STRAIGHT ON-LEVEL		DAYLIGHT	RAIN	35	REAR-END
A880	0.87 8/10/200					NON-INTERSECTION URBAN			DRY	DARK-LIGHTED	NONE	35	REAR-END
088A 088A	0.87 8/14/200 0.87 1/2/200			087562		AT INTERSECTION AT INTERSECTION		STRAIGHT ON-LEVEL STRAIGHT ON-GRADE	DRY	DAYLIGHT DAYLIGHT	NONE NONE	35	REAR-END REAR-END
088A				070389		AT INTERSECTION  AT INTERSECTION			DRY	DAYLIGHT	NONE	35	REAR-END
088A	0.87 7/22/200					NON-INTERSECTION URBAN		STRAIGHT ON-GRADE		DAYLIGHT	NONE	UK	
088A	0.87 10/17/200					INTERSECTION RELATED		STRAIGHT ON-GRADE		DAYLIGHT	NONE	30	REAR-END
088A	0.87 11/29/200					AT INTERSECTION			DRY	DARK-LIGHTED	NONE	25	SIDESWIPE SAME DIRECTION
088A				020323		INTERSECTION RELATED			DRY	DAYLIGHT	NONE	35	SIDESWIPE SAME DIRECTION
088A	0.87 4/12/200	1 0715	INJ	039843	ON	AT INTERSECTION	3	STRAIGHT ON-LEVEL	DRY	DAYLIGHT	NONE	35	APPROACH TURN
088A				069087		AT INTERSECTION			DRY	DAYLIGHT	NONE	05	APPROACH TURN
088A	0.87 2/21/200					AT INTERSECTION			DRY	DAYLIGHT	NONE	35	APPROACH TURN
088A				072877		AT INTERSECTION			DRY	DAYLIGHT	NONE	UK	APPROACH TURN
A880	0.87 7/28/200					AT INTERSECTION			DRY	DAYLIGHT	NONE	05	OVERTAKING TURN
A880						AT INTERSECTION			SNOWY	DARK-LIGHTED		30	LIGHT/UTILITY POLE
088A 088A	0.88 4/28/200 0.88 9/10/200					INTERSECTION RELATED NON-INTERSECTION URBAN			DRY DRY	DARK-LIGHTED DAYLIGHT	NONE NONE	35 35	REAR-END REAR-END
088A	0.88 10/24/200					NON-INTERSECTION URBAN		HILLCREST	DRY	DAYLIGHT	NONE	35	REAR-END
088A	0.88 7/12/200					NON-INTERSECTION URBAN			DRY	DAYLIGHT	NONE	35	REAR-END
088A	0.88 10/16/200					INTERSECTION RELATED			DRY	DAYLIGHT	NONE	35	SIDESWIPE SAME DIRECTION
088A	0.88 7/19/200					NON-INTERSECTION URBAN			DRY	DARK-LIGHTED	NONE	35	BICYCLE
088A				033918		NON-INTERSECTION URBAN			DRY	DAYLIGHT	NONE	35	REAR-END
088A	0.89 4/21/200					NON-INTERSECTION URBAN			DRY	DAYLIGHT	NONE	35	REAR-END
088A	0.89 6/18/200					NON-INTERSECTION URBAN		STRAIGHT ON-GRADE		DAYLIGHT	NONE	35	REAR-END
088A	0.89 11/16/200					NON-INTERSECTION URBAN			DRY	DARK-LIGHTED	NONE	15	REAR-END
088A	0.89 4/13/200					NON-INTERSECTION URBAN			DRY	DAYLIGHT	NONE	30	OVERTAKING TURN
088A 088A	0.9 9/23/200 0.91 6/15/200					AT DRIVEWAY ACCESS INTERSECTION RELATED			DRY DRY	DAYLIGHT DARK-LIGHTED	NONE NONE	15 35	REAR-END REAR-END
088A	0.95 5/27/200					AT INTERSECTION RELATED			DRY	DARK-LIGHTED	NONE	35	REAR-END
088A	0.99 1/19/200					AT DRIVEWAY ACCESS			DRY	DARK-LIGHTED	NONE	35	BROADSIDE
088A				054464		NON-INTERSECTION URBAN			DRY	DAYLIGHT	NONE	05	REAR-END
088A	1.02 5/11/200					AT DRIVEWAY ACCESS			DRY	DARK-LIGHTED	NONE	UK	
088A	1.03 8/14/200	3 1500	PDO	077646	ON	INTERSECTION RELATED	2	STRAIGHT ON-LEVEL	DRY	DAYLIGHT	NONE	35	REAR-END
088A	1.03 10/1/200					NON-INTERSECTION URBAN			DRY	DAYLIGHT	NONE	35	SIDESWIPE SAME DIRECTION
088A				097722		NON-INTERSECTION URBAN			DRY	DARK-LIGHTED	NONE	35	REAR-END
088A	1.04 9/10/200					AT DRIVEWAY ACCESS			DRY	DAYLIGHT	NONE	30	REAR-END
A880	1.04 10/5/200					NON-INTERSECTION URBAN			DRY	DAYLIGHT	NONE	35	REAR-END
088A 088A	1.04 1/7/200 1.05 8/12/200			002434		INTERSECTION RELATED RAMP		STRAIGHT ON-GRADE STRAIGHT ON-GRADE		DAYLIGHT DAYLIGHT	NONE NONE	UK 35	SIDESWIPE SAME DIRECTION
088A				020266		RAMP		CURVE ON-LEVEL	DRY	DAYLIGHT	NONE	UK	PEDESTRIAN (ALL OTHER)
088A				003559		AT INTERSECTION			DRY	DAYLIGHT	NONE	15	BROADSIDE
088A				005556		AT INTERSECTION			WET	DAYLIGHT		35	BROADSIDE
088A	1.05 2/26/200					AT INTERSECTION			DRY	DARK-LIGHTED	NONE	35	BROADSIDE
088A	1.05 4/1/200	1 1633	PDO	028803	ON	AT INTERSECTION	2	STRAIGHT ON-LEVEL	DRY	DAYLIGHT	NONE	35	BROADSIDE
088A	1.05 7/26/200					AT INTERSECTION			DRY	DAYLIGHT	NONE	35	BROADSIDE
088A	1.05 8/25/200					AT INTERSECTION		STRAIGHT ON-LEVEL		DARK-LIGHTED	NONE	20	
088A	1.05 9/9/200					AT INTERSECTION		STRAIGHT ON-LEVEL		DAYLIGHT	NONE		BROADSIDE
A880	1.05 10/16/200	1 1900	INJ	111782		AT INTERSECTION		STRAIGHT ON-GRADE		DARK-LIGHTED			BROADSIDE BROADSIDE
A880	1.05 10/31/200 1.05 3/31/200	2 0000	INJ	010512	ON	AT INTERSECTION AT INTERSECTION	2	STRAIGHT ON-LEVEL STRAIGHT ON-LEVEL	DDV	DAYLIGHT DARK-LIGHTED	NONE		BROADSIDE BROADSIDE
088A 088A	1.05 3/31/200					AT INTERSECTION AT INTERSECTION		STRAIGHT ON-LEVEL		DAYLIGHTED DAYLIGHT			BROADSIDE BROADSIDE
088A	1.05 11/30/200	2 0540	PDO.	128090	ON	AT INTERSECTION  AT INTERSECTION		STRAIGHT ON-LEVEL		DARK-LIGHTED	NONE		BROADSIDE
088A	1.05 1/12/200					AT INTERSECTION		STRAIGHT ON-LEVEL		DARK-LIGHTED	NONE		BROADSIDE
088A	1.05 1/12/200					AT INTERSECTION	2	STRAIGHT ON-LEVEL	DRY	DAYLIGHT	NONE		BROADSIDE
088A	1.05 4/19/200	3 1028	INJ	033547	ON	AT INTERSECTION	2	STRAIGHT ON-LEVEL	DRY	DAYLIGHT			BROADSIDE
088A	1.05 5/23/200	3 0830	PDO	050256	ON	AT INTERSECTION	2	STRAIGHT ON-LEVEL	DRY	DAYLIGHT	NONE	UK	BROADSIDE
088A	1.05 6/20/200	3 1221	PDO	055343	ON	AT INTERSECTION		STRAIGHT ON-LEVEL		DAYLIGHT			BROADSIDE
088A	1.05 6/26/200					AT INTERSECTION		STRAIGHT ON-LEVEL		DAYLIGHT	NONE		BROADSIDE
	1.05 12/31/200	3 1518	IINJ	129742	ON	AT INTERSECTION	3	STRAIGHT ON-LEVEL	DRY	DAYLIGHT	NONE		BROADSIDE
088A 088A	1.05 1/26/200					RAMP		STRAIGHT ON-LEVEL		DARK-LIGHTED	NONE		HEAD-ON

hwy	mp date time sev event_2	event_3	mhe	dir 1	vehicle_1	driver 1	factor 1	speed_1
088A	0.86 2/20/2003 2235 PDO		REAR-END		PASS CAR/VAN	NO IMPAIRMENT	NONE APPARENT	55
088A	0.86 7/30/2003 1910 INJ		REAR-END		PASS CAR/VAN	NO IMPAIRMENT	DRIVER PREOCCUPIED	35
088A	0.86 6/15/2003 0320 PDO		SIDESWIPE SAME DIRECTION		HIT & RUN - UNKNOWN	NOT OBSERVED	NONE APPARENT	UK
088A	0.87 1/15/2001 1555 INJ		BROADSIDE		PASS CAR/VAN	NO IMPAIRMENT	DRIVER INEXPERIENCE	UK
088A	0.87 2/28/2001 0845 PDO		BROADSIDE		UNKNOWN	UNKNOWN	UNKNOWN	UK
088A	0.87 9/29/2001 1045 PDO		BROADSIDE		PASS CAR/VAN	NO IMPAIRMENT	NONE APPARENT	35
088A	0.87 9/29/2001 1043 PDO		BROADSIDE		PASS CAR/VAN	NO IMPAIRMENT	NONE APPARENT	UK
			BROADSIDE					
088A					PICKUP TRUCK/UTILITY VAN	NOT OBSERVED	NONE APPARENT	05
088A			BROADSIDE		PASS CAR/VAN	NO IMPAIRMENT	NONE APPARENT	10
088A	0.87 7/3/2002 1535 PDO		BROADSIDE		PASS CAR/VAN	NO IMPAIRMENT	DRIVER PREOCCUPIED	05
088A	0.87 9/18/2002 1654 PDO		BROADSIDE		PASS CAR/VAN	NO IMPAIRMENT	NONE APPARENT	04
088A	0.87 9/24/2002 1215 INJ		BROADSIDE		PICKUP TRUCK/UTILITY VAN	UNKNOWN	NONE APPARENT	UK
A880	0.87 7/10/2003 1100 PDO BROADSIDE		BROADSIDE		PASS CAR/VAN	NO IMPAIRMENT	DRIVER PREOCCUPIED	10
088A	0.87 7/22/2003 1704 INJ		BROADSIDE		PASS CAR/VAN		NONE APPARENT	05
088A	0.87 9/22/2003 0910 PDO		BROADSIDE	W	PASS CAR/VAN	NO IMPAIRMENT	NONE APPARENT	UK
088A	0.87 3/30/2001 1750 PDO		HEAD-ON	W	PICKUP TRUCK/UTILITY VAN	UNKNOWN	UNKNOWN	50
088A	0.87 1/20/2001 1335 PDO		REAR-END	N	PASS CAR/VAN	NO IMPAIRMENT	DRIVER INEXPERIENCE	UK
088A	0.87 6/23/2001 2306 PDO		REAR-END	N	PASS CAR/VAN	ALCOHOL/DRUGS	NONE APPARENT	20
088A	0.87 6/25/2001 1635 PDO		REAR-END	N	PASS CAR/VAN	NO IMPAIRMENT	DISTRACTED BY PASSENGER	35
088A	0.87 7/12/2001 1640 PDO		REAR-END	S	PICKUP TRUCK/UTILITY VAN	NO IMPAIRMENT	NONE APPARENT	35
088A	0.87 8/1/2001 1805 PDO		REAR-END	N	PICKUP TRUCK/UTILITY VAN	NO IMPAIRMENT	DRIVER INEXPERIENCE	25
088A	0.87 8/10/2001 2215 PDO		REAR-END		PASS CAR/VAN	NO IMPAIRMENT		35
088A	0.87 8/14/2001 1530 PDO		REAR-END		PASS CAR/VAN	NO IMPAIRMENT	DRIVER INEXPERIENCE	35
088A	0.87 1/2/2002 1510 PDO	1	REAR-END	S	PASS CAR/VAN	NO IMPAIRMENT		30
088A	0.87 7/3/2002 1545 INJ	1	REAR-END	N	PASS CAR/VAN	NO IMPAIRMENT	NONE APPARENT	UK
088A	0.87 7/22/2002 1300 PDO		REAR-END		PASS CAR/VAN	NO IMPAIRMENT	NONE APPARENT	UK
088A	0.87 1/22/2002 1300 PDO		REAR-END		PASS CAR/VAN	NO IMPAIRMENT	NONE APPARENT	UK
088A	0.87 10/17/2002 1300 PDO 0.87 11/29/2001 2227 PDO		SIDESWIPE SAME DIRECTION		PASS CAR/VAN	NO IMPAIRMENT	NONE APPARENT	15
088A	0.87 11/29/2001 2227 PDO 0.87 4/8/2002 1450 PDO		SIDESWIPE SAME DIRECTION SIDESWIPE SAME DIRECTION	V V	PASS CAR/VAN	NOT OBSERVED	NONE APPARENT	UK
088A	0.87 4/8/2002 1450 PDO 0.87 4/12/2001 0715 INJ BROADSIDE		APPROACH TURN	0	PASS CAR/VAN	NO IMPAIRMENT	NONE APPARENT	15
			APPROACH TURN	0	PASS CAR/VAN			
088A	0.87 7/1/2001 1220 PDO			8		NO IMPAIRMENT	NONE APPARENT	30
088A	0.87 2/21/2002 1245 PDO		APPROACH TURN	8	PICKUP TRUCK/UTILITY VAN	NO IMPAIRMENT	NONE APPARENT	UK
088A	0.87 8/8/2003 1700 INJ		APPROACH TURN		PASS CAR/VAN	NO IMPAIRMENT		UK
088A	0.87 7/28/2003 0605 PDO		OVERTAKING TURN	N	TRUCK GVW <= 10K LBS		NONE APPARENT	30
088A	0.87 1/29/2001 0555 PDO		LIGHT/UTILITY POLE	N	PASS CAR/VAN	NO IMPAIRMENT	NONE APPARENT	25
088A	0.88 4/28/2001 2035 PDO		REAR-END	N	PASS CAR/VAN	NO IMPAIRMENT	NONE APPARENT	15
088A	0.88 9/10/2001 1650 INJ		REAR-END	S	PASS CAR/VAN	NO IMPAIRMENT	NONE APPARENT	UK
A880	0.88 10/24/2001 1705 PDO		REAR-END	S	HIT & RUN - UNKNOWN	NOT OBSERVED	NONE APPARENT	00
A880	0.88 7/12/2002 1625 PDO		REAR-END	N	PASS CAR/VAN	NO IMPAIRMENT		35
088A	0.88 10/16/2002 1240 PDO		SIDESWIPE SAME DIRECTION		PASS CAR/VAN	NOT OBSERVED	DRIVER PREOCCUPIED	30
088A	0.88 7/19/2002 2340 INJ		BICYCLE	N	PASS CAR/VAN	UNKNOWN	UNKNOWN	UK
088A	0.89 4/8/2001 1725 INJ		REAR-END	S	PASS CAR/VAN	NO IMPAIRMENT	NONE APPARENT	UK
088A	0.89 4/21/2002 1715 PDO		REAR-END	N	PICKUP TRUCK/UTILITY VAN	NOT OBSERVED	NONE APPARENT	UK
088A	0.89 6/18/2002 1725 PDO		REAR-END	N	PASS CAR/VAN	NO IMPAIRMENT	DRIVER INEXPERIENCE	UK
088A	0.89 11/16/2003 1230 PDO		REAR-END	S	PASS CAR/VAN	NO IMPAIRMENT	NONE APPARENT	35
088A	0.89 4/13/2001 1730 PDO		OVERTAKING TURN	S	HIT & RUN - UNKNOWN	UNKNOWN	DRIVER EMOTIONALLY UPSET	15
088A	0.9 9/23/2003 1350 PDO		REAR-END		PICKUP TRUCK/UTILITY VAN	NO IMPAIRMENT	NONE APPARENT	35
088A	0.91 6/15/2001 2315 INJ		REAR-END		HIT & RUN - UNKNOWN	UNKNOWN	UNKNOWN	25
088A	0.95 5/27/2002 2332 PDO PARKED MOTOR VEHICLE		REAR-END	N	PASS CAR/VAN	ALCOHOL	UNKNOWN	UK
088A	0.99 1/19/2003 2029 FAT		BROADSIDE	W	PICKUP TRUCK/UTILITY VAN	NOT OBSERVED	UNKNOWN	UK
088A	1 5/5/2002 1220 INJ		REAR-END	0	PASS CAR/VAN	NO IMPAIRMENT	NONE APPARENT	35
088A	1.02 5/11/2001 2213 INJ		APPROACH TURN	N	HIT & RUN - UNKNOWN	NO IMPAIRMENT	NONE APPARENT	UK
088A	1.03 8/14/2003 1500 PDO	1	REAR-END	9	PASS CAR/VAN	NO IMPAIRMENT	NONE APPARENT	10
088A	1.03 8/14/2003 1500 PDO 1.03 10/1/2001 1745 PDO		SIDESWIPE SAME DIRECTION	9	HIT & RUN - UNKNOWN	NOT OBSERVED	NONE APPARENT	UK
			REAR-END	0				
088A	1.04 9/9/2001 2253 INJ	<del> </del>		O NI	PASS CARAVAN	ALCOHOL	DRIVER INEXPERIENCE	UK
088A	1.04 9/10/2001 1830 PDO		REAR-END		PASS CAR/VAN	UNKNOWN	UNKNOWN	01
088A	1.04 10/5/2002 1335 PDO		REAR-END	S	PICKUP TRUCK/UTILITY VAN	NO IMPAIRMENT	DRIVER PREOCCUPIED	25
088A	1.04 1/7/2003 0720 PDO		SIDESWIPE SAME DIRECTION		UNKNOWN	UNKNOWN	UNKNOWN	UK
088A	1.05 8/12/2001 1820 INJ		DEDECTRIAL (ALL CHITE)		HIT & RUN - UNKNOWN	NOT OBSERVED	NONE APPARENT	UK
088A	1.05 4/8/2002 1444 INJ		PEDESTRIAN (ALL OTHER)	W	PASS CAR/VAN	NO IMPAIRMENT	DRIVER PREOCCUPIED	UK
088A	1.05 1/3/2001 1120 PDO		BROADSIDE	W	PICKUP TRUCK/UTILITY VAN		NONE APPARENT	30
A880	1.05 1/27/2001 1555 PDO		BROADSIDE		PASS CAR/VAN	UNKNOWN	UNKNOWN	15
A880	1.05 2/26/2001 0015 PDO		BROADSIDE	N	HIT & RUN - UNKNOWN	UNKNOWN	UNKNOWN	UK
A880	1.05 4/1/2001 1633 PDO		BROADSIDE	S	PASS CAR/VAN			UK
A880	1.05 7/26/2001 1420 PDO		BROADSIDE	S	PASS CAR/VAN		NONE APPARENT	05
088A	1.05 8/25/2001 2115 INJ		BROADSIDE		PICKUP TRUCK/UTILITY VAN	ALCOHOL	NONE APPARENT	35
088A	1.05 9/9/2001 1630 PDO		BROADSIDE	N	PASS CAR/VAN		ASLEEP AT WHEEL	35
A880	1.05 10/16/2001 1900 INJ		BROADSIDE	W	PASS CAR/VAN	NO IMPAIRMENT	NONE APPARENT	UK
088A	1.05   10/31/2001   0720   INJ   TRAFFIC SIGNAL POLE		BROADSIDE		PASS CAR/VAN		NONE APPARENT	UK
088A	1.05 3/31/2002 0020 INJ		BROADSIDE		PASS CAR/VAN	NOT OBSERVED	NONE APPARENT	UK
088A	1.05 6/4/2002 1905 INJ		BROADSIDE		PASS CAR/VAN	NO IMPAIRMENT		25
088A	1.05   11/30/2002   0540   PDO		BROADSIDE		PICKUP TRUCK/UTILITY VAN	ALCOHOL	NONE APPARENT	UK
088A	1.05 1/12/2003 0141 PDO LIGHT/UTILITY POLE		BROADSIDE		PICKUP TRUCK/UTILITY VAN	NOT OBSERVED	NONE APPARENT	70
088A	1.05 3/11/2003 0655 PDO		BROADSIDE		PASS CAR/VAN	NO IMPAIRMENT	DRIVER INEXPERIENCE	20
088A	1.05 4/19/2003 1028 INJ OVERTURNING	1	OVERTURNING		UNKNOWN	UNKNOWN	EVADING LAW ENFORCEMENT OFFICER	UK
088A	1.05 5/23/2003 0830 PDO		BROADSIDE		PASS CAR/VAN	UNKNOWN	UNKNOWN	UK
088A	1.05 6/20/2003 1221 PDO		BROADSIDE		PICKUP TRUCK/UTILITY VAN	NO IMPAIRMENT	NONE APPARENT	35
088A	1.05 6/26/2003 1615 PDO		BROADSIDE		PASS CAR/VAN	NO IMPAIRMENT	NONE APPARENT	UK
	1.05 6/26/2003 1615 PDO 1.05 12/31/2003 1518 INJ SIDESWIPE SAME DIRECTION				PASS CAR/VAN		NONE APPARENT	
A880	1.05 1/26/2001 1740 PDO		BROADSIDE					40
A880	1.00 1/20/2001 1740 PDO	1	HEAD-ON	S	PASS CAR/VAN	INO IIVIPAIKIVIENT	NONE APPARENT	30

988   9.07   17-10001   150   100   MARCH ETF TURN   PASS CARVAN				Ter.			I	T. I. I. O	1: 0	Tirrio
SAMA			date						dır_3	vehicle_3
2006   0.000										
1.0000   1.00000   1.00000   1.00000   1.00000   1.0000									-	
SEMANDER  1987   1987										
2007   1909-001   100-PDO   STARTING NO TRAFFIC   N. PASS CARVAN   PROCEDURE YARD   PASS CARVAN   PROCEDURE YARD   PASS CARVAN   PASS CARVAN									-	
1.0806.00   1.092002   1350   INJ.   MAKING LEFT LURN   9   PROFES CERCENTULTY VAN   PASS CARVAN   1.092002   1350   POL   1050   105										
1.000   1.00										
1.0806    1.087   1.072   1.										
SIRADA   0.87   7/30002   1565   POD   MANGA LEFT TURN   N	A880									
0.87   91-90200   1504   PDD   MANNOL CEFT TURN   N   PRSS CARVAN   N   PRCRIP TRUCKUTUTY VAN	A880								UK	PASS CAR/VAN
DECKUP TRUCKUTLITY VAN	088A	0.87	7/3/2002	1535	PDO	MAKING LEFT TURN	N	PASS CAR/VAN		
1988   1987   1998   1909	A880	0.87								
1.082   7.722002   1704   N.J.   MANNES (EFT TURN   N.   MOTORCYCLE   N.   MOTORCY	088A	0.87	9/24/2002	1215	INJ	MAKING LEFT TURN	N	PICKUP TRUCK/UTILITY VAN		
1886   0.87   9222000 1910 PO   MANNER RIGHT TURN	A880	0.87					S	PASS CAR/VAN		
1.085   3.99200   1750   PDO   MAKING RIGHT TURN   W   PASS CARVAN   P	088A	0.87					N			
1986   987   1202001   1308   POC   GONG STRAGHT   N   PASS CARVAN   N   PASS CARV	A880	0.87	9/22/2003	0910	PDO	MAKING RIGHT TURN	N	TRUCK GVW > 10K/BUSSES > 15 PEOPLE		
1.086    0.87   0.222001   2008   2002   2008   2002   2008   2002   2008   2009   2	088A	0.87					W	PASS CAR/VAN		
1.0866    1.087   1722001   1605   POC   GOING STRAGHT   N	A880	0.87	1/20/2001	1335	PDO	GOING STRAIGHT	N	PASS CAR/VAN		
1.086   1.087   71/22001   1600   PDC   DONG STRAIGHT   S   PICKUP TRUCKUTILITY VAN   S   PASS CARVAN   N   PICKUP TRUCKUTILITY VAN   PICKUP TRUCKUTILITY	088A	0.87	6/23/2001	2306	PDO	GOING STRAIGHT	N	PICKUP TRUCK/UTILITY VAN		
1.086   1.087   71/22001   1600   PDC   DONG STRAIGHT   S   PICKUP TRUCKUTILITY VAN   S   PASS CARVAN   N   PICKUP TRUCKUTILITY VAN   PICKUP TRUCKUTILITY	088A	0.87	6/25/2001	1635	PDO	GOING STRAIGHT	N	PASS CAR/VAN	+	
1.086    1.086    1.080    1	088A	0.87	7/12/2001	1640	PDO	GOING STRAIGHT	S	PICKUP TRUCK/UTILITY VAN	S	PASS CAR/VAN
1888   0.87   8102001   2216   PPO   GONG STRAIGHT   N.   PASS CARVAN   N.   PROCUPT RUCKUTILITY VAN										
	088A								N	PICKUP TRUCK/UTILITY VAN
1,000   1,00	088A								S	
1988   0.97   73/29/200   1546   NJ   GOING STRAIGHT   N   PASS CAR/VAN   N   PROBLEM   1977   72/29/200   109   DOI   GOING STRAIGHT   N   PASS CAR/VAN   U   PROBLEM   1978	088A								+	
1888	088A						-		+	
1,088A									+	
1988									UK	PICKUP TRUCK/UTILITY VAN
1886   0.87										. ISS. INCORPORATION
1988   0.87   41/22001 [715]   N.   MAKING LEFT TURN   N.   PASS CARVAN   W.   TRUCK GW > 10K/BUSSES > 15 PEOPLE									+	
1886   0.87   71/2001   12:00   PDO   MAKING LEFT TURN   N   PASS CARVAN   N   PASS CARVAN   N   PASS CARVAN   N   PASS CARVAN   PASS CARVAN									۱۸/	TRUCK GV/W > 10K/BUSSES > 15 DEODUS
1888										TROCK GVW > TOR/BUSSES > TS FEOFLE
									+	
1888A									10/	DICKLID TOLICK/LITH ITV VAN
									vv	FIGNOP INDOMOTILITY VAN
							IN	FIGNOP INDON/UTILITY VAN	+	<del> </del>
								DAGG GARA/AN	-	DIOM ID TOUGHTH IT ( ) (A)
									N	PICKUP TRUCK/UTILITY VAN
1888									-	D. 00 04 D. 444
1988   0.88   1016/2002   1240   PD O CHANGING LANES   S   PASS CARVAN   S   PICKUP TRUCKUTILITY VAN									S	PASS CAR/VAN
1988A   0.88   7/19/2002   2440   IN.   GOING STRAIGHT   N   BICYCLE									1	
1888   0.89   4/2/2001   1725   1N.   GOING STRAIGHT   S   PASS CAR/VAN   S   PICKUP TRUCKUTILITY VAN									1	
1988   0.89   421/2002   1715   POO   GOING STRAIGHT   N   PASS CARVAN   UK   PASS CARVAN	088A									
1888   0.89   11/16/2002   1725   PDC   GOING STRAIGHT   N	088A									
1888   0.89   11/16/2003   1230   PDO   SLOWING   S   PICKUP TRUCKUTILITY VAN   S   PASS CARVAN	088A								UK	PASS CAR/VAN
1888   0.89   4/13/2001   1730   POD   MAKING LEFT TURN   S   PICKU TRUCKUTILITY VAN	088A									
1988   0.9   9/23/2003   1350   PDO   GOING STRAIGHT   N   PASS CARRVAN	088A								S	PASS CAR/VAN
1888	A880									
1888   0.95   6/27/2002   2332   PDO   GOING STRAIGHT   N   PASS CARVAN   S   UNKNOWN	088A									
1989   1992/2003   1202   FAT   MAKING LEFT TURN   N   PASS CARVAN	088A									
1	088A								S	UNKNOWN
1.02   5/11/2001   2213   IN.   GOING STRAIGHT   S   PASS CAR/VAN	088A	0.99								
1.03   8/14/2003   1500   PDC   GOING STRAIGHT   S   PASS CAR/VAN	A880	1								
1.03   8/14/2003   1500   PDC   GOING STRAIGHT   S   PASS CAR/VAN	088A	1.02	5/11/2001	2213	INJ	GOING STRAIGHT	S	PASS CAR/VAN	1	
1.08	088A	1.03					S		1	
1.04   99/9/2001   2253   INJ   GOING STRAIGHT   S   PICKUP TRUCK/UTILITY VAN	088A									
1.04   9/10/2001   1830   PDO   GOING STRAIGHT   N   PASS CAR/VAN     1.04   10/5/2002   1335   PDO   GOING STRAIGHT   S   PASS CAR/VAN     1.088A   1.04   17/7/2003   0720   PDO   CHANGING LANES   S   PASS CAR/VAN     1.088A   1.05   8/12/2001   1820   INJ   MAKING LEFT TURN   S   PASS CAR/VAN     1.088A   1.05   1/3/2001   1120   PDO   MAKING RIGHT TURN   S     1.088A   1.05   1/3/2001   1120   PDO   MAKING RIGHT TURN   S     1.088A   1.05   1/3/2001   1120   PDO   GOING STRAIGHT   W   PASS CAR/VAN     1.088A   1.05   1/3/2001   1555   PDO   GOING STRAIGHT   W   PASS CAR/VAN     1.088A   1.05   1/3/2001   1633   PDO   GOING STRAIGHT   W   PASS CAR/VAN     1.088A   1.05   4/1/2001   1633   PDO   GOING STRAIGHT   W   PASS CAR/VAN     1.088A   1.05   7/26/2001   015   PDO   GOING STRAIGHT   W   PASS CAR/VAN     1.088A   1.05   9/9/2001   1630   PDO   GOING STRAIGHT   W   PASS CAR/VAN     1.088A   1.05   9/9/2001   1630   PDO   GOING STRAIGHT   W   PASS CAR/VAN     1.088A   1.05   1/3/2001   1630   PDO   GOING STRAIGHT   W   PASS CAR/VAN     1.088A   1.05   1/3/2001   1630   PDO   GOING STRAIGHT   W   PASS CAR/VAN     1.088A   1.05   1/3/2001   1630   PDO   GOING STRAIGHT   W   PASS CAR/VAN     1.088A   1.05   1/3/2001   0720   INJ   GOING STRAIGHT   S   PASS CAR/VAN     1.088A   1.05   1/3/2001   0720   INJ   GOING STRAIGHT   S   PASS CAR/VAN     1.088A   1.05   1/3/2002   0020   INJ   GOING STRAIGHT   S   PASS CAR/VAN   W   PASS CAR/VAN     1.088A   1.05   1/3/2002   0540   PDO   GOING STRAIGHT   W   PASS CAR/VAN   W   PASS CAR/VAN   W   PASS CAR/VAN     1.088A   1.05   1/3/2003   0565   PDO   GOING STRAIGHT   W   PASS CAR/VAN   W   PAS	088A	1.04					S			
1.04   10/5/2002   1335   PDO   GOING STRAIGHT   S   PASS CAR/VAN	088A								1	
1.05	088A								1	
1.05	088A								1	
1.05	088A								1	
1.05	088A							2	1	
1.05   1/27/2001   1555   PDC   GOING STRAIGHT   W   PICKUP TRUCK/UTILITY VAN	088A							PASS CAR/VAN	+	
1.05   2/26/2001   0015   PDO   GOING STRAIGHT   W   PASS CAR/VAN     PASS CAR/VAN     PASS CAR/VAN     PASS CAR/VAN     PASS CAR/VAN   PAS									+	
1.05									+	
1.05   7/28/2001   1420   PDO   GOING STRAIGHT   W   PASS CAR/VAN   S   PICKUP TRUCK/UTILITY VAN									+	
1.05   8/25/2001   2115   INJ									+	
1.05   9/9/2001   1630   PDO   GOING STRAIGHT   W PASS CAR/VAN   PASS CAR/VAN     1.05   10/16/2001   1900   INJ   GOING STRAIGHT   S PASS CAR/VAN     1.05   10/31/2001   1720   INJ   GOING STRAIGHT   S PASS CAR/VAN     1.05   3/31/2002   020   INJ   GOING STRAIGHT   S PICKUP TRUCK/UTILITY VAN     1.06   6/4/2002   1905   INJ   GOING STRAIGHT   W PASS CAR/VAN   UK PASS CAR/VAN     1.05   6/4/2002   1905   INJ   GOING STRAIGHT   W PASS CAR/VAN     1.05   1/30/2002   0540   PDO   GOING STRAIGHT   W PICKUP TRUCK/UTILITY VAN     1.06   1/30/2003   0540   PDO   GOING STRAIGHT   W PICKUP TRUCK/UTILITY VAN     1.06   3/11/2003   0555   PDO   GOING STRAIGHT   W PASS CAR/VAN     1.06   3/11/2003   0555   PDO   GOING STRAIGHT   W PASS CAR/VAN     1.06   3/11/2003   0505   PDO   GOING STRAIGHT   W PASS CAR/VAN     1.06   3/11/2003   0505   PDO   GOING STRAIGHT   W PASS CAR/VAN     1.06   3/11/2003   1228   INJ   MAKING RIGHT TURN   S PASS CAR/VAN     1.06   3/11/2003   1228   INJ   MAKING RIGHT TURN   S PASS CAR/VAN     1.06   6/20/2003   1221   PDO   GOING STRAIGHT   W PASS CAR/VAN   W PICKUP TRUCK/UTILITY VAN     1.08A   1.05   6/20/2003   1221   PDO   GOING STRAIGHT   W PASS CAR/VAN   W PICKUP TRUCK/UTILITY VAN     1.08BA   1.05   6/20/2003   1221   PDO   GOING STRAIGHT   W PASS CAR/VAN   W PICKUP TRUCK/UTILITY VAN     1.08BA   1.05   6/20/2003   1215   PDO   GOING STRAIGHT   W PASS CAR/VAN   W PICKUP TRUCK/UTILITY VAN     1.08BA   1.05   1/2/31/2003   1615   PDO   GOING STRAIGHT   W PASS CAR/VAN   W PICKUP TRUCK/UTILITY VAN     1.08BA   1.05   1/2/31/2003   1615   PDO   GOING STRAIGHT   W PASS CAR/VAN   W PICKUP TRUCK/UTILITY VAN     1.08BA   1.09   1/2/31/2003   1615   PDO   GOING STRAIGHT   W PASS CAR/VAN   W PICKUP TRUCK/UTILITY VAN     1.08BA   1.09   1/2/31/2003   1615   PDO   GOING STRAIGHT   W PASS CAR/VAN   W PICKUP TRUCK/UTILITY VAN									+	
1.05   10/16/2001   1900   INJ   GOING STRAIGHT   S   PASS CAR/VAN									+	
1.05   10/31/2001   0720   INJ   GOING STRAIGHT   S   PICKUP TRUCK/UTILITY VAN   DASS CAR/VAN   UK   PASS CAR/VAN   UK   PASS CAR/VAN   DASS CAR/VAN   DAS									+	
1.05   3/31/2002   0020   INJ   GOING STRAIGHT   N   PASS CAR/VAN   UK   PASS CAR/VAN     1.05   6/4/2002   1905   INJ   GOING STRAIGHT   W   PASS CAR/VAN   W   PASS CAR/VAN     1.05   6/4/2002   1905   INJ   GOING STRAIGHT   W   PASS CAR/VAN   W   PASS CAR/VAN     1.08   1.05   1/12/2003   0141   PDO   GOING STRAIGHT   W   PICKUP TRUCK/UTILITY VAN   UK   UNKNOWN     1.05   3/11/2003   055   PDO   GOING STRAIGHT   W   PASS CAR/VAN     1.05   3/11/2003   055   PDO   GOING STRAIGHT   W   PASS CAR/VAN     1.05   3/11/2003   055   PDO   GOING STRAIGHT   W   PASS CAR/VAN     1.05   3/12/2003   055   PDO   GOING STRAIGHT   W   PASS CAR/VAN     1.05   3/12/2003   055   PDO   GOING STRAIGHT   W   PASS CAR/VAN   W   PICKUP TRUCK/UTILITY VAN     1.05   6/26/2003   121   PDO   GOING STRAIGHT   W   PASS CAR/VAN   W   PICKUP TRUCK/UTILITY VAN     1.05   6/26/2003   1615   PDO   GOING STRAIGHT   W   PASS CAR/VAN   W   PICKUP TRUCK/UTILITY VAN     1.05   1/2/31/2003   1615   INJ   GOING STRAIGHT   W   PASS CAR/VAN   W   PICKUP TRUCK/UTILITY VAN     1.05   1/2/31/2003   1615   INJ   GOING STRAIGHT   W   PASS CAR/VAN   W   PICKUP TRUCK/UTILITY VAN     1.05   1/2/31/2003   1615   INJ   GOING STRAIGHT   W   PASS CAR/VAN   W   PICKUP TRUCK/UTILITY VAN     1.05   1/2/31/2003   1615   INJ   GOING STRAIGHT   W   PASS CAR/VAN   W   PICKUP TRUCK/UTILITY VAN									+	<del> </del>
1.05									LUZ	DASS CARAJAN
1.05   11/30/2002   0540   PDO   GOING STRAIGHT   W   PICKUP TRUCK/UTILITY VAN									UK	PASS CAR/VAN
1.05									1	
1.05   3/11/2003   0555   PDO   GOING STRAIGHT   W   PASS CAR/VAN									1.00	LINUGUOVAL
1.05   4/19/2003   1028   INJ   MAKING RIGHT TURN   S   PASS CAR/VAN	A880								UK	UNKNOWN
1.05   5/23/2003   0830   DD   GOING STRAIGHT   N   PASS CAR/VAN									4	
1.05   6/20/2003   1221   PDO   GOING STRAIGHT   W PASS CAR/VAN   W PICKUP TRUCK/UTILITY VAN     1.05   6/26/2003   1615   PDO   GOING STRAIGHT   W PASS CAR/VAN   W PICKUP TRUCK/UTILITY VAN     1.05   12/31/2003   1518   INJ   GOING STRAIGHT   W PASS CAR/VAN   W PICKUP TRUCK/UTILITY VAN	088A									
1.05   6/26/2003   1615   PDO   GOING STRAIGHT   W   PASS CAR/VAN	088A								1	
088A 1.05   12/31/2003   1518   INJ   GOING STRAIGHT   W   PASS CAR/VAN   W   PICKUP TRUCK/UTILITY VAN	088A								W	PICKUP TRUCK/UTILITY VAN
	V00V									
088A 1.05 1/26/2001 1740 PDO OTHER N PASS CAR/VAN						COING STRAIGHT	11/1/	DAGC CADA/ANI		
	088A								W	PICKUP TRUCK/UTILITY VAN

hwy	mn	date	time sev	coriol	location	road desc vehicle	s contour	condition	lighting	weather	limit event 1
088A	mp 1.05		3 0300 INJ						DARK-LIGHTED	NONE	40 HEAD-ON
088A	1.05		1 1705 PDC						DARK-LIGHTED	NONE	UK REAR-END
088A	1.05		1 1107 PDC						DAYLIGHT		35 REAR-END
088A	1.05		1 1515 PDC						DAYLIGHT	NONE	30 REAR-END
088A	1.05	10/31/200	1 1132 PDC	118027	ON				DAYLIGHT	NONE	UK REAR-END
088A	1.05		1 0930 INJ				2 STRAIGHT ON-GRADE		DAYLIGHT	NONE	UK REAR-END
088A	1.05		2 1750 PDC						DAWN OR DUSK	NONE	35 REAR-END
088A	1.05		2 0015 PDC						DARK-LIGHTED	NONE	40 REAR-END
088A	1.05		2 1255 PDC				2 STRAIGHT ON-GRADE		DAYLIGHT	NONE	35 REAR-END
088A	1.05		2 1550 INJ				5 STRAIGHT ON-LEVEL		DAYLIGHT	NONE	35 REAR-END
088A 088A	1.05 1.05		2 1210 PDC 2 0755 PDC						DAYLIGHT DAYLIGHT	NONE NONE	40 REAR-END 35 REAR-END
088A	1.05		2 1330 INJ						DAYLIGHT	NONE	35 REAR-END
088A	1.05		2 1730 INJ						DAYLIGHT	NONE	35 REAR-END
088A	1.05		2 1040 INJ						DAYLIGHT	NONE	35 REAR-END
088A	1.05		2 1750 INJ						DAYLIGHT	NONE	30 REAR-END
088A	1.05		3 0927 PDC			RAMP	2 STRAIGHT ON-GRADE	WET W/VIS ICY ROAD TREATMENT	DAYLIGHT	NONE	UK REAR-END
088A	1.05		3 1050 PDC						DAYLIGHT	NONE	35 REAR-END
088A			3 0632 PDC				2 STRAIGHT ON-GRADE		DARK-LIGHTED	NONE	25 REAR-END
088A	1.05		1 1430 PDC				2 STRAIGHT ON-LEVEL		DAYLIGHT	NONE	45 SIDESWIPE SAME DIRECTION
A880	1.05		1 1315 PDC				2 STRAIGHT ON-GRADE		DAYLIGHT	NONE	30 SIDESWIPE SAME DIRECTION
088A	1.05		1 2050 INJ				2 STRAIGHT ON-LEVEL		DARK-LIGHTED	NONE	45 SIDESWIPE SAME DIRECTION
088A 088A	1.05		1 1742 PDC 2 1130 PDC				2 STRAIGHT ON-LEVEL 2 STRAIGHT ON-GRADE		DARK-LIGHTED DAYLIGHT	NONE NONE	35 SIDESWIPE SAME DIRECTION 30 SIDESWIPE SAME DIRECTION
088A	1.05		2 2104 PDC						DAYLIGHT	NONE	15 SIDESWIPE SAME DIRECTION
088A	1.05		2 2130 PDC						DARK-LIGHTED	NONE	35 SIDESWIPE SAME DIRECTION
088A	1.05		2 1250 PDC						DAYLIGHT	NONE	25 SIDESWIPE SAME DIRECTION
088A	1.05		3 0930 PDC				2 STRAIGHT ON-GRADE		DAYLIGHT	NONE	35 SIDESWIPE SAME DIRECTION
088A	1.05		1 1802 INJ				2 STRAIGHT ON-LEVEL		DARK-LIGHTED	NONE	40 APPROACH TURN
088A	1.05		1 1805 PDC						DARK-LIGHTED	NONE	35 APPROACH TURN
088A	1.05		1 1755 INJ						DAYLIGHT	NONE	35 APPROACH TURN
A880	1.05		1 2014 INJ						DARK-LIGHTED	NONE	35 APPROACH TURN
088A	1.05		1 1420 PDC						DAYLIGHT	NONE	35 APPROACH TURN
088A	1.05 1.05		1 1310 INJ						DAYLIGHT DARK-LIGHTED	NONE	35 APPROACH TURN 35 APPROACH TURN
088A 088A	1.05		2 1810 PDC 2 1741 INJ						DARK-LIGHTED DARK-LIGHTED	NONE NONE	05 APPROACH TURN
088A	1.05		2 1250 PDC						DAYLIGHT DAYLIGHT	NONE	35 APPROACH TURN
088A	1.05		2 2035 INJ						DARK-LIGHTED	NONE	35 APPROACH TURN
088A	1.05		2 0350 PDC						DARK-LIGHTED	NONE	35 APPROACH TURN
088A	1.05		2 0000 PDC			AT INTERSECTION	2 STRAIGHT ON-LEVEL		DAYLIGHT	NONE	UK APPROACH TURN
088A	1.05	9/19/2002	2 1145 PDC	104116	ON	AT INTERSECTION	2 STRAIGHT ON-LEVEL	DRY	DAYLIGHT	NONE	35 APPROACH TURN
088A	1.05		2 2155 PDC						DARK-LIGHTED	NONE	35 APPROACH TURN
088A	1.05		2 0000 PDC						DARK-LIGHTED	NONE	35 APPROACH TURN
088A	1.05		2 1716 INJ						DARK-LIGHTED	NONE	35 APPROACH TURN
088A	1.05		3 2143 PDC						DARK-LIGHTED	NONE	35 APPROACH TURN
088A 088A	1.05 1.05		3 0810 PDC 3 0950 PDC						DAYLIGHT DAYLIGHT	NONE NONE	30 APPROACH TURN 40 APPROACH TURN
088A	1.05		3 2235 PDC						DARK-LIGHTED	NONE	35 APPROACH TURN
088A	1.05		3 2109 PDC						DARK-LIGHTED	NONE	30 APPROACH TURN
088A	1.05		3 2010 INJ						DARK-LIGHTED	NONE	35 APPROACH TURN
088A			3 0935 PDC						DAYLIGHT	NONE	UK APPROACH TURN
088A	1.05	11/9/2003	3 1812 PDC	119471	ON	AT INTERSECTION	2 STRAIGHT ON-LEVEL	DRY	DAWN OR DUSK	NONE	35 APPROACH TURN
088A			3 1647 PDC						DARK-LIGHTED	NONE	30 APPROACH TURN
088A			1 1720 PDC						DAYLIGHT	NONE	35 REAR-END
A880	1.06		3 1735 INJ						DAYLIGHT	NONE	35 REAR-END
088A 088A	1.06 1.07		1 0810 PDC 3 0435 INJ				2 STRAIGHT ON-GRADE 2 STRAIGHT ON-LEVEL		DAYLIGHT DARK-LIGHTED	SNOW/SLEET/HAIL NONE	30 SIDESWIPE SAME DIRECTION 35 HEAD-ON
088A	1.07		1 0645 PDC				2 STRAIGHT ON-LEVEL 2 STRAIGHT ON-GRADE		DAYLIGHTED DAYLIGHT	NONE	35 HEAD-ON 35 REAR-END
088A	1.07		1 1800 INJ				3 STRAIGHT ON-LEVEL		DARK-LIGHTED	NONE	35 REAR-END
088A	1.07		3 2110 INJ						DARK-LIGHTED	NONE	35 REAR-END
088A	1.07		3 1730 PDC						DAYLIGHT	NONE	UK REAR-END
088A	1.07	8/22/2003	3 2110 PDC	078212	ON				DAYLIGHT	NONE	UK SIDESWIPE SAME DIRECTION
088A	1.08	1/10/200	1 1610 PDC	004052	ON	NON-INTERSECTION URBAN	3 STRAIGHT ON-LEVEL		DAYLIGHT	NONE	35 REAR-END
088A	1.09		1 0230 INJ						DARK-LIGHTED	NONE	40 BROADSIDE
088A	1.09		1 1530 PDC						DAYLIGHT	NONE	35 REAR-END
A880	1.09		1 0930 PDC	_					DAYLIGHT	NONE	35 REAR-END
088A			1 0730 PDC				2 STRAIGHT ON-LEVEL		DAYLIGHT	NONE	35 REAR-END
088A 088A			1 1500 PDC 2 1840 PDC			AT INTERSECTION RAMP	2 STRAIGHT ON-LEVEL 2 STRAIGHT ON-LEVEL	DRY	DAYLIGHT DAYLIGHT	NONE NONE	UK REAR-END 05 REAR-END
088A	1.09	10/14/200	2 0600 PDC	108827	ON	AT INTERSECTION	2 STRAIGHT ON-LEVEL	DRY	DARK-LIGHTED		48 REAR-END
088A			2 2230 PDC				2 STRAIGHT ON-LEVEL		DARK-LIGHTED	NONE	35 REAR-END
088A	1.09		3 1055 INJ		ON		3 STRAIGHT ON-GRADE		DAYLIGHT	NONE	35 REAR-END
088A	1.09		3 1205 PDC				2 STRAIGHT ON-LEVEL		DAYLIGHT	NONE	30 SIDESWIPE SAME DIRECTION
088A	1.09	6/11/2003	3 1645 PDC	054699	ON	RAMP	2 STRAIGHT ON-LEVEL	DRY	DAYLIGHT	NONE	35 SIDESWIPE SAME DIRECTION
088A	1.09	9/28/200	1 1920 PDC	104129	ON	RAMP	2 STRAIGHT ON-LEVEL	DRY	DARK-LIGHTED	NONE	35 SIDESWIPE OPPOSITE DIRECTION
088A	1.09	7/29/2002	2 1513 PDC	081581	ON		2 STRAIGHT ON-LEVEL		DAYLIGHT	NONE	35 SIDESWIPE OPPOSITE DIRECTION
088A									DARK-LIGHTED	NONE	UK LIGHT/UTILITY POLE
088A					OFF AT TEE		1 STRAIGHT ON-GRADE		DARK-LIGHTED	NONE	30 CURB
088A	1.1	4/7/200	2 1645 PDC	020220	ON		2 STRAIGHT ON-LEVEL		DAYLIGHT		20 BROADSIDE
088A	1.1	8/16/2002	2 0710 PDC	9899טן כ	UN	AT INTERSECTION	2 STRAIGHT ON-LEVEL	טאין	DAYLIGHT	NONE	UK BROADSIDE

hwy	mp date time sev event_2	event_3	mhe d	lir_1 vehicle_1	driver 1	factor 1	speed_1
088A	1.05 3/22/2003 0300 INJ		HEAD-ON N		ALCOHOL	NONE APPARENT	UK
088A	1.05 1/11/2001 1705 PDO		REAR-END S		NO IMPAIRMENT	NONE APPARENT	UK
088A	1.05 2/14/2001 1107 PDO		REAR-END N		NO IMPAIRMENT	NONE APPARENT	25
088A	1.05 5/29/2001 1515 PDO		REAR-END N		NOT OBSERVED	DRIVER INEXPERIENCE	30
088A	1.05 10/31/2001 1132 PDO		REAR-END S		NO IMPAIRMENT	NONE APPARENT	UK
088A	1.05 10/31/2001 1132 I DO			V PASS CAR/VAN	NO IMPAIRMENT	NONE APPARENT	UK
088A	1.05 3/6/2002 1750 PDO		REAR-END N		UNKNOWN	UNKNOWN	10
						NONE APPARENT	
088A				· · · · · · · · · · · · · · · · · · ·	NO IMPAIRMENT		UK
088A	1.05 4/3/2002 1255 PDO					DRIVER PREOCCUPIED	25
088A	1.05 4/15/2002 1550 INJ		REAR-END N		NO IMPAIRMENT		20
088A	1.05 8/23/2002 1210 PDO			V PICKUP TRUCK/UTILITY VAN	NO IMPAIRMENT		05
088A	1.05 8/28/2002 0755 PDO		REAR-END S	B PASS CAR/VAN	NO IMPAIRMENT	NONE APPARENT	UK
A880	1.05 8/28/2002 1330 INJ		REAR-END S	PICKUP TRUCK/UTILITY VAN	NO IMPAIRMENT		UK
088A	1.05 9/20/2002 1730 INJ		REAR-END S	UNKNOWN	UNKNOWN	UNKNOWN	UK
088A	1.05 9/25/2002 1040 INJ		REAR-END N		NO IMPAIRMENT	NONE APPARENT	UK
088A	1.05 9/26/2002 1750 INJ		REAR-END S		NO IMPAIRMENT	NONE APPARENT	25
088A	1.05 2/3/2003 0927 PDO		REAR-END V	V PICKUP TRUCK/UTILITY VAN	NO IMPAIRMENT	NONE APPARENT	UK
088A	1.05 8/30/2003 1050 PDO		REAR-END N	N PASS CAR/VAN	UNKNOWN	DRIVER INEXPERIENCE	UK
088A	1.05 11/28/2003 0632 PDO		REAR-END V	V PASS CAR/VAN	NO IMPAIRMENT	NONE APPARENT	05
088A	1.05 1/22/2001 1430 PDO		SIDESWIPE SAME DIRECTION V	V PICKUP TRUCK/UTILITY VAN W/TRL	NO IMPAIRMENT	NONE APPARENT	05
088A	1.05 4/17/2001 1315 PDO			V TRUCK GVW > 10K/BUSSES > 15 PEOPLE	NO IMPAIRMENT	DRIVER PREOCCUPIED	UK
088A	1.05 8/11/2001 2050 INJ		SIDESWIPE SAME DIRECTION S		UNKNOWN	UNKNOWN	UK
088A	1.05 12/27/2001 1742 PDO		SIDESWIPE SAME DIRECTION N		NO IMPAIRMENT	DRIVER UNFAMILIAR W/AREA	35
088A	1.05 1/2/2002 1130 PDO			V TRUCK GVW > 10K/BUSSES > 15 PEOPLE	NO IMPAIRMENT		05
088A	1.05 3/3/2002 2104 PDO			V PASS CAR/VAN	NOT OBSERVED	NONE APPARENT	35
088A	1.05 9/14/2002 2130 PDO			N HIT & RUN - UNKNOWN	NOT OBSERVED	UNKNOWN	UK
088A	1.05 9/19/2002 1250 PDO			V TRUCK GVW <= 10K LBS	NOT OBSERVED	NONE APPARENT	UK
088A	1.05 9/5/2003 0930 PDO			V PICKUP TRUCK/UTILITY VAN	NO IMPAIRMENT	NONE APPARENT	UK
088A	1.05 9/5/2003 0930 PDO 1.05 1/24/2001 1802 INJ		APPROACH TURN		NO IMPAIRMENT	NONE APPARENT	15
			APPROACH TURN N		NO IMPAIRMENT	DRIVER PREOCCUPIED	
088A					NO IMPAIRMENT		UK
088A	1.05 4/6/2001 1755 INJ		APPROACH TURN			UNKNOWN	UK
088A	1.05 8/6/2001 2014 INJ		APPROACH TURN N		NO IMPAIRMENT	NONE APPARENT	05
088A	1.05   11/9/2001   1420   PDO		APPROACH TURN N		NO IMPAIRMENT		20
088A	1.05   12/25/2001   1310   INJ		APPROACH TURN N		NO IMPAIRMENT		45
088A	1.05 1/12/2002 1810 PDO		APPROACH TURN N		NOT OBSERVED	UNKNOWN	UK
088A	1.05 1/17/2002 1741 INJ			N PASS CAR/VAN	NO IMPAIRMENT	NONE APPARENT	40
088A	1.05 1/20/2002 1250 PDO		APPROACH TURN N		NO IMPAIRMENT	NONE APPARENT	10
A880	1.05   2/10/2002   2035   INJ		APPROACH TURN N		NOT OBSERVED	UNKNOWN	UK
A880	1.05 6/25/2002 0350 PDO		APPROACH TURN N		NO IMPAIRMENT		35
088A	1.05 9/6/2002 0000 PDO		APPROACH TURN N		NO IMPAIRMENT	NONE APPARENT	35
088A	1.05 9/19/2002 1145 PDO		APPROACH TURN N	N PASS CAR/VAN	UNKNOWN	UNKNOWN	UK
088A	1.05 10/9/2002 2155 PDO		APPROACH TURN S	PASS CAR/VAN	NOT OBSERVED	UNKNOWN	UK
088A	1.05 12/8/2002 0000 PDO		APPROACH TURN N	N PICKUP TRUCK/UTILITY VAN	ALCOHOL	DRIVER INEXPERIENCE	UK
088A	1.05 12/24/2002 1716 INJ		APPROACH TURN N	N PICKUP TRUCK/UTILITY VAN	NO IMPAIRMENT	DRIVER INEXPERIENCE	10
088A	1.05 1/10/2003 2143 PDO		APPROACH TURN N	N PASS CAR/VAN	UNKNOWN	UNKNOWN	UK
088A	1.05 4/9/2003 0810 PDO		APPROACH TURN S	PASS CAR/VAN	NO IMPAIRMENT	NONE APPARENT	30
088A	1.05 7/11/2003 0950 PDO		APPROACH TURN N		NO IMPAIRMENT		35
088A	1.05 7/15/2003 2235 PDO		APPROACH TURN N		NO IMPAIRMENT	DRIVER INEXPERIENCE	10
088A	1.05 9/6/2003 2109 PDO		APPROACH TURN N		NO IMPAIRMENT	NONE APPARENT	UK
088A	1.05 9/7/2003 2010 INJ		APPROACH TURN N		NO IMPAIRMENT	NONE APPARENT	20
088A	1.05 10/20/2003 0935 PDO		APPROACH TURN		NO IMPAIRMENT	NONE APPARENT	35
088A	1.05   11/9/2003   1812   PDO		APPROACH TURN		NO IMPAIRMENT	DRIVER PREOCCUPIED	05
088A	1.05 12/19/2003 1647 PDO		APPROACH TURN		NO IMPAIRMENT	DRIVER PREOCCUPIED	05
088A	1.06 10/23/2001 1720 PDO		REAR-END N		NOT OBSERVED	NONE APPARENT	UK
			REAR-END N				00
088A	1.06 5/22/2003 1735 INJ				NO IMPAIRMENT	DRIVER PREOCCUPIED	
088A	1.06 1/16/2001 0810 PDO			V PASS CAR/VAN	NO IMPAIRMENT	NONE APPARENT	05
088A	1.07 1/31/2003 0435 INJ			N PASS CAR/VAN	NO IMPAIRMENT	NONE APPARENT	20
088A	1.07 1/8/2001 0645 PDO		REAR-END S		NO IMPAIRMENT	DRIVER PREOCCUPIED	05
088A	1.07   12/15/2001   1800   INJ		REAR-END N	PASS CAR/VAN	ALCOHOL	ILLNESS	UK
088A	1.07 5/2/2003 2110 INJ		REAR-END S	PASS CAR/VAN	NO IMPAIRMENT		20
088A	1.07 8/19/2003 1730 PDO		REAR-END N		UNKNOWN	NONE APPARENT	UK
088A	1.07 8/22/2003 2110 PDO		SIDESWIPE SAME DIRECTION S	PASS CAR/VAN	UNKNOWN	UNKNOWN	UK
088A	1.08 1/10/2001 1610 PDO		REAR-END N		NO IMPAIRMENT	NONE APPARENT	30
088A	1.09 2/25/2001 0230 INJ		BROADSIDE	HIT & RUN - UNKNOWN	NOT OBSERVED		UK
088A	1.09 1/14/2001 1530 PDO		REAR-END N			DRIVER INEXPERIENCE	UK
088A	1.09 6/27/2001 0930 PDO		REAR-END S		UNKNOWN	UNKNOWN	05
088A	1.09 9/5/2001 0730 PDO		REAR-END N	PASS CAR/VAN	NO IMPAIRMENT	NONE APPARENT	30
A880	1.09 9/16/2001 1500 PDO		REAR-END N	HIT & RUN - UNKNOWN	NO IMPAIRMENT	NONE APPARENT	40
088A	1.09 4/12/2002 1840 PDO		REAR-END S	B PICKUP TRUCK/UTILITY VAN	NO IMPAIRMENT		35
088A	1.09 10/14/2002 0600 PDO		REAR-END N		NO IMPAIRMENT		35
088A	1.09 11/22/2002 2230 PDO		REAR-END N		NOT OBSERVED		UK
088A	1.09 7/8/2003 1055 INJ		REAR-END S	B PASS CAR/VAN	NOT OBSERVED	DRIVER PREOCCUPIED	45
088A	1.09 3/10/2003 1205 PDO		SIDESWIPE SAME DIRECTION S	B PASS CAR/VAN	NO IMPAIRMENT		30
088A	1.09 6/11/2003 1645 PDO		SIDESWIPE SAME DIRECTION S	HIT & RUN - UNKNOWN	NOT OBSERVED		UK
088A	1.09 9/28/2001 1920 PDO		SIDESWIPE OPPOSITE DIRECTION N		NOT OBSERVED	UNKNOWN	UK
088A	1.09 9/28/2001 1920 PDO 1.09 7/29/2002 1513 PDO		SIDESWIPE OPPOSITE DIRECTION S		NO IMPAIRMENT		30
088A	1.09 6/16/2001 0030 PDO		LIGHT/UTILITY POLE		NOT OBSERVED	NONE APPARENT	25
			CURB E	PASS CAR/VAN		UNKNOWN	80
088A 088A	1.09 10/27/2002 2052 PDO		BROADSIDE S	PASS CAR/VAN PASS CAR/VAN	NOT OBSERVED		35
	1.1 4/7/2002 1645 PDO					NONE APPARENT NONE APPARENT	
A880	1.1 8/16/2002 0710 PDO		BROADSIDE S	PASS CAR/VAN	INO IMPAIRMENT	INONE APPARENT	UK

								1
		date	time sev			vehicle_2	dir_3	vehicle_3
088A	1.05				S	PICKUP TRUCK/UTILITY VAN		
088A	1.05			O MAKING RIGHT TURN	S	PASS CAR/VAN		
088A	1.05			O GOING STRAIGHT	N	PICKUP TRUCK/UTILITY VAN		
088A	1.05			O BACKING	N	PICKUP TRUCK/UTILITY VAN		
088A				O MAKING RIGHT TURN	S	PASS CAR/VAN		
088A	1.05				W	PICKUP TRUCK/UTILITY VAN		
088A	1.05			O GOING STRAIGHT	N	PASS CAR/VAN		
A880	1.05			O GOING STRAIGHT	N	PICKUP TRUCK/UTILITY VAN		
088A	1.05			O GOING STRAIGHT	N	PASS CAR/VAN		
088A	1.05				N	PASS CAR/VAN	UK	PICKUP TRUCK/UTILITY VAN
088A	1.05			O GOING STRAIGHT	W	PASS CAR/VAN		
088A	1.05			O GOING STRAIGHT	S	PICKUP TRUCK/UTILITY VAN		
088A	1.05	8/28/2002			S	PASS CAR/VAN	UK	PASS CAR/VAN
088A	1.05		1730 IN		S	UNKNOWN	UK	PASS CAR/VAN
088A	1.05	9/25/2002			N	PASS CAR/VAN	UK	UNKNOWN
088A	1.05				S	PASS CAR/VAN W/TRL	UK	PASS CAR/VAN
088A	1.05	2/3/2003			W	PASS CAR/VAN		
088A	1.05			O GOING STRAIGHT	N	PASS CAR/VAN		
088A	1.05			O MAKING LEFT TURN	W	PASS CAR/VAN		
088A	1.05			O MAKING LEFT TURN	W	TRUCK GVW <= 10K LBS		
088A	1.05			O MAKING LEFT TURN	W	PICKUP TRUCK/UTILITY VAN	_	
088A	1.05		2050 IN		S	PICKUP TRUCK/UTILITY VAN	-	
088A	1.05		1/42 PD	O CHANGING LANES	N	PASS CAR/VAN	-	
088A	1.05	1/2/2002		O MAKING LEFT TURN	W	PASS CAR/VAN	_	
088A	1.05			O MAKING LEFT TURN	W	PASS CAR/VAN	-	
088A	1.05			O GOING STRAIGHT	N	PASS CAR/VAN	-	
A880	1.05			O MAKING LEFT TURN	W	PASS CAR/VAN	-	
088A	1.05			O GOING STRAIGHT	W	PICKUP TRUCK/UTILITY VAN	-	
088A	1.05	1/24/2001			S	PASS CAR/VAN	-	
088A	1.05			O MAKING LEFT TURN	S	PICKUP TRUCK/UTILITY VAN	-	
088A	1.05		1755 IN.		S	PICKUP TRUCK/UTILITY VAN	-	
088A	1.05		2014 IN		S	PASS CAR/VAN		
A880	1.05			O MAKING LEFT TURN	S	PASS CAR/VAN		
A880	1.05				S	PASS CAR/VAN		
A880	1.05			O MAKING LEFT TURN	S	PASS CAR/VAN		
A880	1.05				S	PICKUP TRUCK/UTILITY VAN		
088A	1.05			O MAKING LEFT TURN	S	PICKUP TRUCK/UTILITY VAN		
A880	1.05				S	PASS CAR/VAN		
A880	1.05			O MAKING LEFT TURN	S	PASS CAR/VAN		
088A	1.05			O MAKING LEFT TURN O MAKING LEFT TURN	S	PASS CAR/VAN	-	
088A	1.05				S N	PASS CAR/VAN	-	
088A	1.05			O MAKING LEFT TURN		PASS CAR/VAN	-	
088A	1.05			O MAKING LEFT TURN	S	PASS CAR/VAN	-	
088A	1.05				S	PASS CAR/VAN	-	
088A	1.05			O MAKING LEFT TURN	S N	PASS CAR/VAN	-	
088A	1.05			O GOING STRAIGHT		PICKUP TRUCK/UTILITY VAN	-	
A880	1.05			O MAKING LEFT TURN	S	PASS CAR/VAN		
088A 088A	1.05 1.05			O MAKING LEFT TURN O MAKING LEFT TURN	S	PASS CAR/VAN	-	
	1.05					PASS CAR/VAN	-	
088A		9/7/2003			S	PASS CAR/VAN	-	
088A	1.05			O MAKING LEFT TURN	S	PICKUP TRUCK/UTILITY VAN	-	
088A	1.05			O MAKING LEFT TURN O MAKING LEFT TURN	S	PASS CAR/VAN	+	
088A 088A	1.05 1.06			O GOING STRAIGHT	N	PICKUP TRUCK/UTILITY VAN PASS CAR/VAN	+	
088A	1.06				N	PASS CAR/VAN	+	
088A	1.06			O GOING STRAIGHT	W	PASS CAR/VAN	+	
088A	1.06	1/31/2003			S	PASS CAR/VAN	+	
088A	1.07			O GOING STRAIGHT	S	PASS CAR/VAN		
088A	1.07				N	PASS CAR/VAN	N	PASS CAR/VAN
088A	1.07	5/2/2003			S	PASS CAR/VAN	S	PASS CAR/VAN
088A	1.07			O GOING STRAIGHT	N	PASS CAR/VAN	Ť	
088A	1.07			O CHANGING LANES	S	PASS CAR/VAN	+	
088A	1.07			O GOING STRAIGHT	N	PASS CAR/VAN	N	PASS CAR/VAN
088A	1.00			GOING STRAIGHT	S	PASS CAR/VAN	-	
088A	1.09			O GOING STRAIGHT	N	PASS CAR/VAN	+	
088A	1.09			O BACKING	N	PASS CAR/VAN	+	
088A	1.09				N	PICKUP TRUCK/UTILITY VAN	+	
088A	1.09			O GOING STRAIGHT	N	PASS CAR/VAN	1	+
088A	1.09			O GOING STRAIGHT	S	PASS CAR/VAN	+	
088A				O MAKING LEFT TURN	N	PICKUP TRUCK/UTILITY VAN	1	<del> </del>
088A				O GOING STRAIGHT	N	PASS CAR/VAN	1	
088A	1.09			GOING STRAIGHT	S	TRUCK GVW <= 10K LBS	S	PASS CAR/VAN
088A	1.09			O GOING STRAIGHT	S	TRUCK GVW > 10K/BUSSES > 15 PEOPLE	Ť	
088A	1.09			O GOING STRAIGHT	S	PASS CAR/VAN	+	
088A	1.09			O WEAVING	S	PICKUP TRUCK/UTILITY VAN	1	+
088A	1.09			O GOING STRAIGHT	N	PICKUP TRUCK/UTILITY VAN	+	
088A	1.09			O STARTING IN TRAFFIC	-	. IO.OF TROOPS TELL VAIN		
088A				O GOING STRAIGHT			+	
088A	1.09	4/7/2002	1645 PD	O GOING STRAIGHT	Е	PICKUP TRUCK/UTILITY VAN	+	
088A	1.1		0710 PD	O GOING STRAIGHT	E	PASS CAR/VAN	+	
	1.1	3/10/2002	0110 100	O JOURNO OTRAIOITI	-	I TIOO OTTIVITATI		1

hwy	mp	date	time	sev	serial	location	road_desc	vehicles	contour	condition	lighting	weather	limit event_1
088A	1.1	5/3/2003	0655	PDO	050041	ON	AT INTERSECTION	2		DRY	DAYLIGHT	NONE	30 BROADSIDE
A880	1.1	9/29/2003	1415	PDO	094573	ON	AT INTERSECTION	2	STRAIGHT ON-LEVEL	DRY	DAYLIGHT	NONE	15 HEAD-ON
088A	1.1	2/26/2001	1825	PDO	018623	ON	RAMP	2	STRAIGHT ON-LEVEL	DRY	DARK-LIGHTED	NONE	35 REAR-END
088A	1.1	3/21/2001	1920	INJ	023101	ON	RAMP	2	STRAIGHT ON-GRADE	DRY	DARK-LIGHTED	NONE	UK REAR-END
088A	1.1	9/9/2001	1650	PDO	097799	ON	RAMP	2	STRAIGHT ON-LEVEL	DRY	DAYLIGHT	NONE	35 REAR-END
088A	1.1				103927	ON	RAMP	2	STRAIGHT ON-LEVEL	DRY	DAYLIGHT	NONE	35 REAR-END
088A	1.1	10/24/2001			114599	ON	RAMP	2	STRAIGHT ON-LEVEL	DRY	DAYLIGHT	NONE	35 REAR-END
A880	1.1	2/5/2002	1011	INJ	002834	ON	AT INTERSECTION	2	STRAIGHT ON-GRADE	DRY	DAYLIGHT	NONE	35 REAR-END
088A	1.1	4/19/2002	1745	PDO	021101	ON	NON-INTERSECTION URBAN	3	STRAIGHT ON-LEVEL	DRY	DAYLIGHT	NONE	35 REAR-END
088A		5/12/2002					AT INTERSECTION	2	STRAIGHT ON-LEVEL	DRY	DAYLIGHT	NONE	UK REAR-END
088A	1.1	5/24/2002					AT INTERSECTION			DRY	DAYLIGHT	NONE	UK REAR-END
088A	1.1						RAMP			DRY	DAYLIGHT	NONE	25 REAR-END
A880	1.1						RAMP			DRY	DAYLIGHT	NONE	35 REAR-END
088A		10/20/2002					RAMP			DRY	DAYLIGHT	NONE	25 REAR-END
A880	1.1	11/4/2002					NON-INTERSECTION URBAN			DRY	DARK-LIGHTED	NONE	35 REAR-END
088A	1.1						RAMP			WET	DAYLIGHT	NONE	35 REAR-END
088A	1.1						RAMP			DRY	DAYLIGHT	NONE	30 REAR-END
088A		7/12/2003					AT DRIVEWAY ACCESS			DRY	DAYLIGHT	NONE	35 REAR-END
088A	1.1						RAMP			DRY	DAYLIGHT	NONE	35 REAR-END
088A	1.1						RAMP			DRY	DAYLIGHT	NONE	35 REAR-END
088A		10/15/2003					RAMP			DRY	DAYLIGHT	NONE	35 REAR-END
088A		10/17/2003					RAMP			DRY	DAYLIGHT	NONE	05 BICYCLE
088A	1.1						RAMP			WET	DARK-LIGHTED	SNOW/SLEET/HAIL	35 CURB
088A		7/12/2003					RAMP			DRY	DARK-LIGHTED	NONE	35 FENCE
088A	1.11						NON-INTERSECTION URBAN			DRY	DARK-LIGHTED	NONE	UK HEAD-ON
088A	1.11						AT INTERSECTION			DRY	DARK-LIGHTED	NONE	UK REAR-END
088A		10/31/2001					AT INTERSECTION			DRY	DARK-LIGHTED	NONE	UK REAR-END
088A	1.11						RAMP			DRY	DAYLIGHT	NONE	35 REAR-END
088A	1.11						NON-INTERSECTION URBAN			DRY	DAYLIGHT	NONE	UK REAR-END
088A	1.12						AT INTERSECTION			DRY	DARK-LIGHTED	NONE	25 BROADSIDE
088A	1.12						NON-INTERSECTION URBAN			DRY	DAYLIGHT	NONE	35 REAR-END
088A		4/29/2001					AT INTERSECTION			DRY	DAYLIGHT	NONE	30 REAR-END
A880	1.12						AT INTERSECTION		STRAIGHT ON-GRADE		DAYLIGHT	NONE	35 REAR-END
088A	1.12						AT INTERSECTION			DRY	DAYLIGHT	NONE	35 REAR-END
088A 088A	1.12						AT INTERSECTION AT INTERSECTION		STRAIGHT ON-GRADE STRAIGHT ON-LEVEL		DAYLIGHT DAYLIGHT	NONE RAIN	30 REAR-END 35 REAR-END
088A	1.12	7/20/2003					RAMP			DRY DRY	DAYLIGHT DARK-LIGHTED	NONE	35 REAR-END
							NON-INTERSECTION URBAN			DRY	DAYLIGHTED DAYLIGHT	NONE	35 SIDESWIPE SAME DIRECTION
088A 088A	1.12						AT INTERSECTION ORBAN			DRY	DAYLIGHT DARK-LIGHTED	NONE	40 SIDESWIPE SAME DIRECTION
088A		10/16/2001					INTERSECTION RELATED		STRAIGHT ON-LEVEL		DAYLIGHTED DAYLIGHT	NONE	35 SIDESWIPE OPPOSITE DIRECTION
088A	1.12						AT INTERSECTION			DRY	DATLIGHT DARK-LIGHTED	NONE	35 APPROACH TURN
088A	1.12						AT INTERSECTION  AT INTERSECTION			DRY	DARK-LIGHTED	NONE	35 APPROACH TURN
088A	1.12						AT INTERSECTION			DRY	DAYLIGHT DAYLIGHT	NONE	35 APPROACH TURN
088A	1.12						AT INTERSECTION  AT INTERSECTION			DRY	DARK-LIGHTED	NONE	40 APPROACH TURN
088A	1.12						AT INTERSECTION			DRY	DAYLIGHTED DAYLIGHT	NONE	35 APPROACH TURN
088A	1.12	0.0.00					AT INTERSECTION			DRY	DARK-LIGHTED	NONE	35 APPROACH TURN
088A	1.12						AT INTERSECTION			DRY	DAYLIGHTED	NONE	35 APPROACH TURN
088A		10/23/2002					AT INTERSECTION			DRY	DAWN OR DUSK	NONE	30 APPROACH TURN
088A		8/10/2003					AT INTERSECTION  AT INTERSECTION			DRY	DARK-LIGHTED	NONE	25 APPROACH TURN
088A		9/12/2003					AT INTERSECTION  AT INTERSECTION			DRY	DAYLIGHTED DAYLIGHT	NONE	35 APPROACH TURN
088A		9/24/2003					AT INTERSECTION  AT INTERSECTION			DRY	DARK-LIGHTED	NONE	35 BICYCLE
UOOA	1.12	3/24/2003	טטפוןי	FDO	U34211	ON	AT INTERSECTION		DINAIGHT ON-LEVEL	DICI	PARKIGHTED	INOINE	JJ DICTOLE

hwy	mp	date time sev event_2	event 3	mhe	dir 1	vehicle 1	driver 1	factor 1	speed 1
088A	1.1			BROADSIDE	S	PASS CAR/VAN	NO IMPAIRMENT	NONE APPARENT	35
088A		9/29/2003 1415 PDO		HEAD-ON	W	PASS CAR/VAN	NOT OBSERVED	DRIVER UNFAMILIAR W/AREA	UK
088A	1.1			REAR-END	N	HIT & RUN - UNKNOWN	NOT OBSERVED	UNKNOWN	UK
088A	1.1	3/21/2001 1920 INJ		REAR-END	Е	PASS CAR/VAN	NO IMPAIRMENT	NONE APPARENT	UK
088A	1.1	9/9/2001 1650 PDO		REAR-END	N	PASS CAR/VAN	NO IMPAIRMENT	NONE APPARENT	UK
088A	1.1			REAR-END	N	PASS CAR/VAN	NO IMPAIRMENT	UNKNOWN	35
088A		10/24/2001 1440 INJ		REAR-END	N	PICKUP TRUCK/UTILITY VAN	NO IMPAIRMENT	UNKNOWN	UK
088A	1.1			REAR-END	Е	PASS CAR/VAN	NO IMPAIRMENT	NONE APPARENT	UK
088A	1.1	4/19/2002 1745 PDO		REAR-END	N	PICKUP TRUCK/UTILITY VAN	NO IMPAIRMENT	DRIVER PREOCCUPIED	30
088A	1.1			REAR-END	S	PASS CAR/VAN	NO IMPAIRMENT	NONE APPARENT	35
088A	1.1	5/24/2002 0845 INJ		REAR-END	S	PASS CAR/VAN	NO IMPAIRMENT	NONE APPARENT	UK
088A	1.1			REAR-END	Ē	PASS CAR/VAN	NO IMPAIRMENT	NONE APPARENT	05
088A	1.1	6/16/2002 1030 PDO		REAR-END	N	PASS CAR/VAN	NO IMPAIRMENT	DRIVER PREOCCUPIED	35
088A		10/20/2002 1411 PDO		REAR-END	Е	PASS CAR/VAN	NO IMPAIRMENT	NONE APPARENT	UK
088A	1.1	11/4/2002 1832 PDO		REAR-END	N	PICKUP TRUCK/UTILITY VAN	NOT OBSERVED	NONE APPARENT	UK
088A	1.1			REAR-END	Е	PASS CAR/VAN	NO IMPAIRMENT	NONE APPARENT	02
088A	1.1			REAR-END	E	PASS CAR/VAN	NO IMPAIRMENT	NONE APPARENT	05
088A		7/12/2003 1430 PDO		REAR-END	N	PASS CAR/VAN	NOT OBSERVED	NONE APPARENT	UK
088A		8/17/2003 1417 PDO		REAR-END	Е	PICKUP TRUCK/UTILITY VAN	UNKNOWN	DRIVER PREOCCUPIED	05
088A	1.1			REAR-END	S	UNKNOWN	NO IMPAIRMENT	DRIVER PREOCCUPIED	03
088A		10/15/2003 0835 INJ		REAR-END	Ē	TRUCK GVW <= 10K LBS	NO IMPAIRMENT	NONE APPARENT	UK
088A		10/17/2003 1425 INJ		BICYCLE	Ē	PASS CAR/VAN	NO IMPAIRMENT	NONE APPARENT	30
088A	1.1			CURB	S	PICKUP TRUCK/UTILITY VAN	NO IMPAIRMENT	NONE APPARENT	UK
088A	1.1			FENCE	Ē	PASS CAR/VAN	NOT OBSERVED	NONE APPARENT	UK
088A	1.11			HEAD-ON	S	PASS CAR/VAN	ALCOHOL	NONE APPARENT	UK
088A	1.11			REAR-END	N	PASS CAR/VAN	NOT OBSERVED	NONE APPARENT	35
088A		10/31/2001 1725 PDO		REAR-END	N	PASS CAR/VAN	NO IMPAIRMENT	NONE APPARENT	20
088A	1.11			REAR-END	N	PASS CAR/VAN	NO IMPAIRMENT	NONE APPARENT	20
088A	1.11			REAR-END	N	PICKUP TRUCK/UTILITY VAN	NO IMPAIRMENT	NONE APPARENT	35
088A	1.12	11/9/2002 0438 INJ		BROADSIDE	W	PASS CAR/VAN	NO IMPAIRMENT	DRIVER PREOCCUPIED	UK
088A		3/23/2001 1655 PDO		REAR-END	N	PASS CAR/VAN	NO IMPAIRMENT	UNKNOWN	UK
088A	1.12			REAR-END	N	PASS CAR/VAN	NO IMPAIRMENT	NONE APPARENT	30
088A	1.12			REAR-END	N	PASS CAR/VAN	NO IMPAIRMENT	DRIVER INEXPERIENCE	UK
088A		4/21/2002 1442 PDO		REAR-END	S	PASS CAR/VAN	NO IMPAIRMENT	NONE APPARENT	UK
088A		6/25/2002 0705 PDO		REAR-END	N	PASS CAR/VAN	NO IMPAIRMENT	NONE APPARENT	20
088A	1.12			REAR-END	N	PASS CAR/VAN	NO IMPAIRMENT	NONE APPARENT	35
088A		7/20/2003 2315 PDO		REAR-END	N	PASS CAR/VAN	NO IMPAIRMENT	UNKNOWN	UK
088A		8/19/2001 1339 PDO		SIDESWIPE SAME DIRECTION	S	PICKUP TRUCK/UTILITY VAN	NO IMPAIRMENT	NONE APPARENT	35
088A		7/26/2003 0435 INJ		SIDESWIPE SAME DIRECTION	N	PICKUP TRUCK/UTILITY VAN	NOT OBSERVED	UNKNOWN	UK
088A		10/16/2001 1420 PDO		SIDESWIPE OPPOSITE DIRECTION	N	PICKUP TRUCK/UTILITY VAN	NO IMPAIRMENT	NONE APPARENT	UK
088A		3/24/2001 0020 PDO		APPROACH TURN	S	HIT & RUN - UNKNOWN	NOT OBSERVED	DRIVER PREOCCUPIED	35
088A	1.12			APPROACH TURN	S	PASS CAR/VAN	NO IMPAIRMENT	NONE APPARENT	40
088A	1.12			APPROACH TURN	s	PICKUP TRUCK/UTILITY VAN	NO IMPAIRMENT	NONE APPARENT	20
088A	1.12		1	APPROACH TURN	Š	PASS CAR/VAN	UNKNOWN	UNKNOWN	UK
088A	1.12			APPROACH TURN	S	PASS CAR/VAN	NO IMPAIRMENT	DRIVER INEXPERIENCE	05
088A		6/26/2002 2215 PDO	1	APPROACH TURN	N	PASS CAR/VAN	NOT OBSERVED	NONE APPARENT	UK
088A	1.12			APPROACH TURN	S	PASS CAR/VAN	NO IMPAIRMENT	NONE APPARENT	10
088A		10/23/2002 1751 PDO		APPROACH TURN	Ň	PICKUP TRUCK/UTILITY VAN	NO IMPAIRMENT	NONE APPARENT	UK
088A	1.12			APPROACH TURN	N	PASS CAR/VAN	NO IMPAIRMENT	NONE APPARENT	35
088A	1.12		1	APPROACH TURN	S	TRUCK GVW > 10K/BUSSES > 15 PEOPLE	NO IMPAIRMENT	NONE APPARENT	10
		9/24/2003 1900 PDO	+	BICYCLE	Ĕ	PASS CAR/VAN		NONE APPARENT	20

hwy	mp	date	time	SAV	veh move 1	dir 2	vehicle 2	dir 3	vehicle 3
088A	1.1					E E	PASS CAR/VAN	uii_o	vernoie_5
088A	1.1	9/29/2003				Ē	PASS CAR/VAN		
088A	1.1					N	PASS CAR/VAN		
088A	1.1					E	PICKUP TRUCK/UTILITY VAN		
088A	1.1					N	PICKUP TRUCK/UTILITY VAN		
088A	1.1					N	PICKUP TRUCK/UTILITY VAN		
088A	1.1					N	PASS CAR/VAN		
088A	1.1	2/5/2002				E	PASS CAR/VAN		
088A	1.1					N		IIK	PASS CAR/VAN
088A	1.1	5/12/2002				S	PASS CAR/VAN	OIX	17100 07110 17111
088A	1.1	5/24/2002				S	PASS CAR/VAN		
088A	1.1				GOING STRAIGHT	E	PASS CAR/VAN		
088A	1.1					N	PASS CAR/VAN		
088A	1.1					Ē	PASS CAR/VAN		
088A	1.1					N	PASS CAR/VAN		
088A	1.1					E	PICKUP TRUCK/UTILITY VAN		
088A	1.1					Ē	PASS CAR/VAN		
088A	1.1					N	PICKUP TRUCK/UTILITY VAN		
088A	1.1					E	PICKUP TRUCK/UTILITY VAN		
088A	1.1					S	PASS CAR/VAN		
088A	1.1	10/15/2003				E	PASS CAR/VAN		
088A	1.1	10/13/2003	1/25	INII		N	BICYCLE		
088A	1.1				GOING STRAIGHT	14	DICTOLL		
088A	1.1				GOING STRAIGHT				
088A	1.11					N	PASS CAR/VAN		
088A	1.11					N		N	PASS CAR/VAN
088A	1.11					N	PICKUP TRUCK/UTILITY VAN	14	I AGG CAIV VAIV
088A	1.11					N		N	PASS CAR/VAN
088A	1.11					N			PICKUP TRUCK/UTILITY VAN
088A	1.12					N	PASS CAR/VAN	OIX	TIGROT TROOFFO TIETT VAIL
088A	1.12					N	PICKUP TRUCK/UTILITY VAN		
088A	1.12					N		N	PASS CAR/VAN
088A	1.12					N	PASS CAR/VAN		7.00 0/110 7/110
088A	1.12					S	PASS CAR/VAN		
088A	1.12					N	PICKUP TRUCK/UTILITY VAN		
088A	1.12					N	PASS CAR/VAN		
088A	1.12					N	PASS CAR/VAN		
088A	1.12					S	PASS CAR/VAN		
088A	1.12	7/26/2003				N	PICKUP TRUCK/UTILITY VAN		
088A	1.12					S	PICKUP TRUCK/UTILITY VAN		
088A	1.12					N	PASS CAR/VAN		
088A	1.12					N		N	PICKUP TRUCK/UTILITY VAN
088A	1.12					N	PASS CAR/VAN	• •	. IO.C. II.OOIOOILIII VIII
088A	1.12					N	PICKUP TRUCK/UTILITY VAN		
088A	1.12					N	PASS CAR/VAN		
088A	1.12					S	PASS CAR/VAN		
088A	1.12					N N	PASS CAR/VAN		
088A	1.12					S	PICKUP TRUCK/UTILITY VAN		
088A	1.12					S	PASS CAR/VAN		
088A	1.12					N N	PASS CAR/VAN		
088A	1.12					N N	BICYCLE		
UOOA	1.12	3/24/2003	1900	PUU	INAMINO MICH TURN	IN	DICTOLE		



State Highway 88 (Federal Boulevard) Milepost 0.30 to 1.12 Safety Assessment Report

## APPENDIX E INTERSECTION SCHEMATICS

FELSBURG HOLT & ULLEVIG Appendix E

